

2023/24-2026/27 FINAL IDP REVIEW

MAKHADO MUNICIPALITY INTEGRATED DEVELOPMENT PLAN

TABLE OF CONTENTS

SECTIONS		PAGE
SECTION 1	EXECUTIVE SUMMARY	8
SECTION 2	VISION AND MISSION	12
SECTION 3	MUNICIPAL DEMOGRAPHIC PROFILE	13
SECTION 4	POWERS AND FUNCTIONS	17
SECTION 5	IDP PROCESS OVERVIEW	17
SECTION 6	SPATIAL ECONOMY AND DEVELOPMENT RATIONALE	22
SECTION 7	ENVIRONMENTAL AND SOCIAL ANALYSIS	45
SECTION 8	STATUS QUO ANALYSIS	63
	BASIC SERVICE DELIVERY AND INFRASTRUCTURE DEVELOPMENT ANALYSIS	63
	PUBLIC PARTICIPATION AND GOOD GOVERNANCE	71
	MUNICIPAL TRANSFORMATION AND ORGANISATIONAL DEVELOPMENT	74
	ANALYSIS	
	FINANCIAL VIABILITY ANALYSIS	80
	LOCAL ECONOMIC DEVELOPMENT ANALYSIS	84
SECTION 9	DISASTER MANAGEMENT PLAN	98
SECTION 10	MUNICIPALITY PRIORITY NEEDS AND CONSOLIDATED WARDS PRIORITY	101
	LISTS	
SECTION 11	MUNICIPAL STRATEGIC OBJECTIVES, SWOT ANALYSIS AND STRATEGIES	212
SECTION 12	SECTOR PLANS	236
SECTION 13	MUNICIPAL DEVELOPMENT STRATEGIES, PROGRAMMES AND PROJECTS	239
SECTION 14	DISTRICT AND SECTOR DEPARTMENTS PROJECTS AND PROGRAMMES	324

FIGURE		PAGE
1	Spatial location of Makhado Municipality from the Provincial	11
	Context	
2	Makhado Institutional Arrangements Schedule	19
3	Development Nodes , Corridors and Infrastructure	27
4	Micro Land Use	28
5	Major Transportation Networks within the Munucipality	30
6	Rail Line and Airports within the Municipality	31
7	Spatial Development Framework	44
8	Soil Potential	46
9	Topography and Slopes	48
10	Status of Rivers	50
11	Veld Types	52
12	Fauna and Flora Occurrence	53
13	Educational Facilities	57
14	Crime Statistics within the Municipality	61
15	Number of Households Receiving Free Basic Services	69
16	Major Public Transport Routes in Makhado	70
17	Employment and Unemployment Statistics for Limpopo,	85
	Vhembe and Makhado Muunicipality	
18	Employment by Sector	87
19	Percentage of People in Poverty	88
20	Makhado Gross Value Added	90
21	Avarage Gross Value Added Growth	91
22	Agricultural Potential	93
23	Mineral Potential and Mining	94
24	Vhembe District Disaster Risk Profile	100

LIST OF TABLES

TABLE		PAGE
1	Quik Facts and Figures	11
2	Census 2011, Dwelling Type by Population Group of Head of	14
	the Household	
3	Census 2011, Dwelling Type by Head of the Household	15
4	Hierarchy of Settlement	26
5	Magoro Population Concentration Areas and Settlements	26
6	Ravele Population Concentration Areas and Settlements	26
7	Tshino Population Concentration Areas and Settlements	26
8	Tshakhuma Population Concentration Areas and Settlements	26
9	Maebane Population Concentration Areas and Settlements	27
10	Land Ownership	32
11	Census 2011, Land Tenure Status	32

TABLE		PAGE
12	Soil Potential	45
13	Number of Educational Facilities and Learner Enrolment	56
14	Highest Level of Education by Gender and Population Group	58
15	Sports Facilties	60
16	Municipality, Piped Water by Group of Headof Household	63
17	Water Service Backlogs	64
18	Toilet Facilities by Head of Household	67
19	Energy or Fuel for Lighting by Head of the Household	68
20	Refuse Removal Services per Households	71
21	Existing Management Capacities	75
22	Municipal Employment and Regulatory policies	78
23	Revenue Services	
24	Labour Force per Sector	85
25	Income Categories of Makhado and its neighboring	89
	Municipalities	
26	Disaster Management Strategic Objectives	99
27A	Electricity Priority List	196
27B	27B Makhado Local Municipality High Mast Lights Five -Year	
	Priority List	
28	Fencing of Graveyards Priority List	203
29	Access Streets and Acess Roads Priority List	205
30	Local Economic Development Priority List	206
31	Site Demarcation Priority List	208
32	Housing Priority List	209
33	Sector plans	237
34	Municipal five year capital projects and programme	239
35	Distric and Sector Departments Projects	323

LIST OF ACRONYMS

DBSA	Development Bank of South Africa
CDW	Community Development Workers
HIV	Human Immuno Deficieny Virus
GIS	Geographic Information Systems
РТО	Permission to Occupy
SDF	Spatial Development Framework
SMME	Small Medium and Micro Enterprises
IDP	Integrated Development Planning
KPI	Key Performance Indicator
LED	Local Economic Development
NGO	Non Governmental Organizations
EPWP	Expanded Public Works Programme
SDBIP	Service Delivery and Budget Implementation Plan
MTEF	Medium Term Expenditure Framework
IT	Information Technology
DRP	Disaster Recovery Plan
PMS	Performance Management System
MSA	Municipal System Act 32 of 2000
VDM	Vhembe District Municipality
DPW	Department of Public Works
TLSPDI	Trans Limpopo Spatial Development Initiative
RWS	Regional Water Scheme
VIP	Ventilated Pit Latrine
FBW	Free Basic Water
FBE	Free Basic Energy
PHP	People Housing Process/Project
DLGH	Department of Local Government and Housing
CBD	Central Business District
ABET	Adult Basic Education
LTT	Louis Trichardt
GDP	Gross Domestic Product
СТА	Community Tourism Association
CFO	Chief Financial Officer
PL	Post Level

KRA	Key Result Area		
INEP	Integrated National Electricity Grant		
MSIG	Municipal System Infrastructure Grant		
MIG	Municipal Infrastructure Grant		
DEDET/LEDET	Department of Economic Development, Environment and		
	Tourism/Limpopo Economic Development, Environment		
	and Tourism		
DEAT	Department of Economic Development and Tourism		
VAT	Value Added Tax		
RDP	Reconstruction and Development Programme		
MLM	Makhado Local Municipality		
LDOE	Limpopo Department of Education		
SAPS	South African Police Service		
LM	Local Municipality		
ESKOM	Electricity Supply Commission		
RAL	Road Agency Limpopo		
MM	Municipal Manager		
HRM	Human Resource Management		

VISION STATEMENT

A dynamic hub for socio-economic development by 2050.

MISSION STATEMENT

To ensure effective utilization of economic resources to address socio-economic imperatives through mining, agriculture and tourism.

SECTION 1: EXECUTIVE SUMMARY

Integrated development planning is a process through which municipalities prepare a strategic development plan which extends over a five-year period. The Integrated Development Plan (IDP) is a product of the IDP process. The IDP is the principal strategic planning instrument which guides and informs all planning, budgeting, management and decision-making processes in a municipality.

Through Integrated development planning, which necessitates the involvement of all relevant stakeholders, a municipality can:

- Identify its key development priorities;
- Formulate a clear vision, mission and values;
- Formulate appropriate strategies;
- Develop the appropriate organizational structure and systems to realise the vision and mission; and align resources with the development priorities

In terms of the Municipal Systems Act (Act 32 of 2000) all municipalities have to undertake an IDP process to produce IDP's. As the IDP is a legislative requirement it has a legal status and it supersedes all other plans that guide development at local government level.

LEGISLATION BACKGROUND AND POLICY IMPERATIVES

Makhado Municipality is a Category B Municipality established in terms of the provisions of the Local Government Municipal Structures Act (Act 117 of 1998) which provides for the establishment of municipalities in accordance with the requirements relating to the categories and types of municipalities, the division of functions and powers between municipalities and the appropriate electoral systems.

The Municipality is furthermore an Executive Council Municipality as contemplated in section 3(b) of the Northern Province Determination of the Types of Municipality Act, 2000.

In terms of the Constitution, local government is in charge of its own development and planning processes. This Constitutional mandate to relate management, budgeting and planning functions to objectives, clearly indicates the intended purpose of the municipal IDP:

- To ensure sustainable provision of services;
- To promote social and economic development;
- To promote a safe and healthy environment;
- To give priority to the basic needs of communities; and
- To encourage community involvement.

It is crucial that the relevant legislation and policies regulating integrated development planning be thoroughly analysed to ensure that the process and its outputs address the principles outlined in the legal framework.

Constitution of the Republic of South Africa (Act 108 of 1996)

Section 152 of the Constitution says that local government should provide democratic and accountable government for local communities. It should ensure the provision of services to communities in a sustainable manner, promote a safe and healthy environment as well as encourage the involvement of communities and community organizations in matters of local government.

Section 153 of the Constitution states that "each municipality should structure and manage its administration, budgeting, and planning processes to give priority to the basic needs of the community and to promote the social and economic development of those communities." Municipalities should participate in national and provincial programmes and infrastructure development programmes. Section 153 of the Constitution also encourages municipalities to involve communities in their affairs.

Municipal Systems Act (Act 32 of 2000)

The Municipal Systems Act regulates Integrated Development Planning. It requires municipalities to undertake developmentally oriented planning so as to ensure that it strives to achieve the objectives of local government as set out in Section 152 and 153 of the Constitution. Section 34 of the Municipal System Act 32 of 2000, requires the Municipal Council to review its integrated development plan annually in accordance with an assessment of its performance measurements in terms of section 41; and the extent that changing circumstances so demand; and may amend its integrated development plan in accordance with a prescribed process.

Section 26 of the Act further outlines the core components of the integrated development plan of a municipality. It requires the Integrated Development Plan of a municipality to reflect:

- The municipal council's vision for the long term development of the municipality with special emphasis on the municipality's most critical development and internal transformation needs;
- An assessment of the existing level of development in the municipality, which must include an identification of communities which do not have access to basic municipal services;
- The council's development priorities and objectives for its elected term;
- The council's development strategies which must be aligned with any national or provincial sector plans and planning requirements binding on the municipality in terms of the legislations;
- A spatial development framework which must include the provision of basic guidelines for a land use management system of the municipality;
- The council's operational strategies;
- Applicable disaster management plan;
- A financial plan, which must include budgeted projects for at least the next three years, and;
- The key performance indicators and performance targets determined in terms of section 41 of the Act.

Municipal Finance Management Act (Act 56 of 2003)

The Municipal Finance Management Act was promulgated to secure sound and sustainable management of the financial affairs of municipalities and other institutions in the local sphere of government. The Act provides a mandatory provision that relate to financial and performance management. Section 2 of the Act stipulates that the objective is to secure sound and sustainable management of the financial affairs of local government institutions to which this Act applies by establishing norms and standards for:

- Ensuring transparency, accountability and appropriate lines of responsibility in the fiscal and financial affairs of municipalities and municipal entities;
- The management of revenues, expenditures, assets and liabilities and the handling of financial dealings, budgetary and financial planning processes;
- The coordination of those processes with those of the other spheres of government,
- Borrowing;
- Supply chain management; and
- Other financial matters.

White Paper on Local Government (1998)

The White Paper on Local Government (1998) views that Integrated Development Planning as a way of achieving developmental local government. It provides that the Integrated Development Planning intends to:

- Align scarce resources around agreed policy objectives;
- Ensure integration between sectors with local government;
- Enable alignment between provincial and local government and
- Ensure transparent interaction between municipalities and residents, making local government accountable.

The paper establishes a basis for developmental local government, where, "local government is committed to working with citizens and groups within the community to find sustainable ways to meet their social, economic and material needs and improve the quality of their lives". It also encourages public consultation on policy formulation and in the monitoring and evaluation of decisions and implementation.

LOCATION AND DESCRIPTION

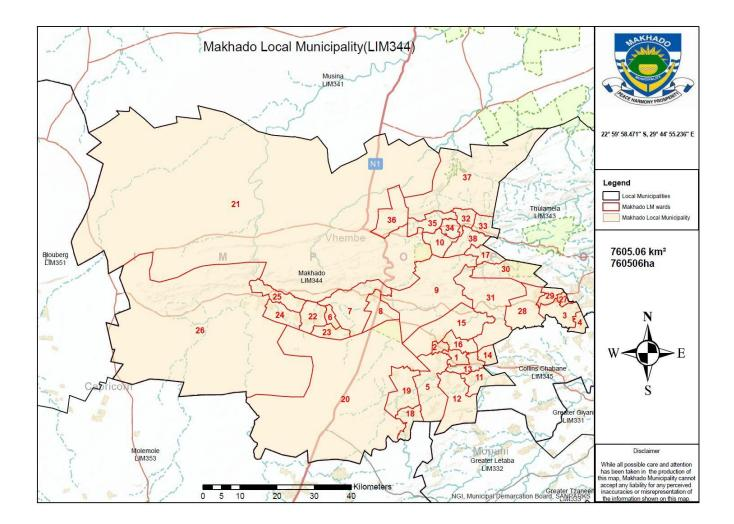
The Municipality is located in the northern parts of Limpopo Province (coordinates 23° 00′ 00′′ S 29° 45′ 00′′ E) approximately 100km from the Zimbabwean border along the N1 Route. (See Locality Map below).The municipal area is 7605,06 km² (or 760506 Hectares) in size and strategically located on a macro scale along a major passage between South Africa and the rest of the African continent. Approximately 416 728 people currently reside within the Municipality and based on the vastness of the rural populace the municipality can be classified as predominately rural.

Service Delivery Backlogs as at February 2023				
Population	416 728			
Number of Households	116 371			
Water Provision Backlog	35 623			
Electricity Provision Backlog	4413			
Sanitation Backlog	35 210			
Number of Households without refuse removal	99086			
Housing Backlog	16 453			
Existing service Delivery Level				
Number of Voters	145 147			
Indigent Households	2668			
Households Receiving free basic Electricity	2668			
Households Receiving free basic Water	101 132			

Table 1: Quick Facts and figures Source: Makhado MunicipalityMarch 2023



Figure 1.Spatial location of Makhado Municipality from the Provincial context



SECTION 2: VISION AND MISSION

VISION

A dynamic hub for socio-economic development by 2050

MISSION

To ensure effective utilisation of economic resources to address socio-economic imperatives through mining, tourism and agriculture.

VALUES

- Mutual respect and humility
- Ethical behaviour and leadership
- Community engagement
- Honesty and integrity
- Good governance
- Accountability
- Professionalism
- Quality service
- Unity and solidarity

SECTION 3: MUNICIPAL DEMOGRAPHIC PROFILE

DEMOGRAPHIC INFORMATION

The total population of Makhado has decrease from 516 031 in 2011 (Based on the 2011 census outcome) to 416 728 due to the new demarcation of the municipal boundries. The number of households have also decrease from 134 889 households (Census 2011) to 116 371 with about (145 147) registered voters. The Municipality is made up of 4 formal towns namely, Louis Trichardt, Vleifontein, Waterval and Dzanani with more than 200 villages. The main administrative office is situated in Louis Trichardt town with two supporting regional administrative offices in Dzanani, and Waterval.

The municipality has 38 ward councillors and 37 proportional councillors .There are 14 traditional leaders who are ex-officio members of the municipal council and 10 councillors who are members of the executive committee. The Municipality also has 38 established and fully functional ward committees.

Age Structure and Sex

Makhado Municipality is composed of 279 236 female and 236 795 male persons (Information source: Census 2011). The population has a youthful age structure and the immediate significance of this young age structure is that the population will grow rapidly in future and this implies a future high growth rate in the labour force. At present, the local economy is unable to provide sufficient employment opportunities to meet the needs of the economically active population. A youthful population structure also implies a relatively higher dependency ratio. From a socio-economic perspective, the main elements of the population can be summarised as follows:

Population Element	Percentage (%)		
Economically active	46 %		
Economically inactive	54%		
Total	100%		

The figures above clearly show the high percentage of the population that is economically inactive. This figure can be attributed to the high percentage of the population being under the age of 15, which per definition renders them economically inactive.

The largest percentage of the rural black population between the ages of 15 - 65 years comprises women. This can be attributed to the migration of men for employment opportunities elsewhere. The high level of male absenteeism implies that women are predominantly the key decision makers at home. The table below provides more details on age structure and sex.

Dwelling Types

The following table reflects the main dwelling types found in Makhado Municipality. Traditional residential areas account for 87% percent of the total households followed by formal residential areas presumably those found in Makhado Town and the R293 Townships.

Emuneration Area	Households
Formal residential	9 336
Informal residential	97
Traditional residential	117 428
Farms	6 960
Parks and recreation	11
Collective living quarters	122
Industrial	205
Small holdings	0
Vacant	633
Commercial	97
Total	134 889

Source: Stats SA 2011 National Census, www.statsa.co.za

Makhado Household Trends

According to the recent Census findings (Census 2011) the number of households in Makhado Municipality have risen by about 24% from 108 978 in 2001 to 134 889 in 2011.

Census 2001	Census 2011	Increase	Percentage Increase
108 978	134 889	25 911	24%

Table 3: Census 2011, Number of household

Census 2011 Census 2016		decrease	Percentage decrease	
134 889	116 371	18 518	13.7%	

Source: Community survey 2016, Number of household

Source: Stats SA 2016 Community survey, www.statsa.co.za

Population per group

Municipalities	Black African	Coloured	Indian/Asian	White	Other	Total population
LIM344 : Makhado	406543	1308	1843	7024	9	416 728

Source: 2016 StatsSa community Survey

Population per Age group and gender

Municipality	0-14 (children)	15-34(Youth)	35-64(Adults)	65+(Elderly)
LIM344 :	141373	15239	89158	32957
Makhado				

Source: 2016 StatsSa community Survey

The table below reflects the types of main dwelling present in Makhado Municipality. A total of 121 461 households in the Municipality are brick/concrete block structure on a separate stand or yard or on a farm.

Type of dwelling	Households
House or brick/concrete block structure on a separate stand or yard or on a farm	121 461
Traditional dwelling/hut/structure made of traditional materials	6 749
Flat or apartment in a block of flats	655
Cluster house in complex	215
Townhouse (semi-detached house in a complex)	168
Semi-detached house	432
House/flat/room in backyard	682
Informal dwelling (shack; in backyard)	1 737
Informal dwelling (shack; not in backyard; e.g. in an informal/squatter settlement or on a farm)	1 736
Room/flat let on a property or larger dwelling/servants quarters/granny flat	337
Caravan/tent	139
Other	578

Table 3: Census 2011, dwelling type by head of the householdSource: Stats SA 2011 National Census, www.statsa.co.za

Makhado Municipality has various challenges that need addressing through service delivery. These challenges range from the provision of basic services to the issues of poverty and unemployment. There are also opportunities that can assist the municipality in realising its developmental mandate. The following development challenges and opportunities are highlighted as critical:

Developmental Challenges and opportunities
Challenges
Illegal demarcation of sites
Unauthorized water and electricity usage
Theft and Vandalism of infrastructure
Illegal immigrants
Protests and Violence
Poor workmanship
Crime
National Electricity Generation Capacity constraints
High rate of HIV/AIDS and TB
Illegal dumping sites
Deforestation
Pollution
Climate change
Poaching
Land degradation and Illegal mining (quarrying)
Natural Disasters (Drought, floods, veldfires, Storms, Landslides)
Illegal public transport operations
Poverty and Unemployment
Stray Animals
Labour unrest
Low literacy rate
None payment of rates and taxes by rate payers
Opportunities
Availability of water sources and Service Infrastructure (Nandoni Dam)
Availability of Land
Tourism attraction areas (destinations)
Mining and Agricultural opportunities
Favourable climatic conditions for Agriculture
Training support from various sectors
Good Communication and Transport network
Accommodation& Lodges
Participation of sector department in IDP meetings
Good working relations amongst stakeholders
Game Farming

SECTION 4: POWERS AND FUNCTIONS

Makhado Local Municipality has powers and functions assigned to it in terms of the provisions of schedules 4 (B) and 5 (B) of the Constitution of the Republic of South Africa (Act 108 of1996). The powers and functions of the Municipality are listed hereunder as follows:

 Building regulations Electricity and gas reticulation Local tourism Municipal airports Municipal planning Municipal public works 	 Storm water management systems in built-up areas Amusement facilities Trading regulations Billboards and the display of advertisements in public places Cemeteries, funeral parlours and crematoria 	 Cleansing Control of public nuisances Control of undertakings that sell liquor to the public Licensing and control of undertakings that sell food to the public Local amenities 	 Local sport facilities Markets Municipal abattoirs Municipal parks and recreation Municipal roads Noise pollution Pounds Public places Refuse removal, refuse dumps and solid waste disposal Street trading Street lighting Traffic and parking
---	---	---	--

Note must be taken that the Vhembe District Municipality is the water service authority and water service provider in accordance with an existing water service level agreement.

SECTION 5: IDP PROCESS OVERVIEW

Institutional arrangement to drive IDP process

In terms of the Municipal Systems Act, the chairperson of the executive committee or executive mayor or the chairperson of the committee of appointed councillors has the responsibility to manage the drafting of the IDP or to assign this responsibility to the municipal manager. The municipal manager is responsible for the implementation and monitoring of the IDP process. As such Makhado Local Municipality's organisational arrangement for driving the IDP process is a follows:

• IDP Representative Forum

The IDP representative forum is the structure which institutionalises and guarantees representative participation in the IDP process. The selection of members to the IDP representative forum has to be based on criteria which ensure geographical and social representation. The Municipality also publishes a notice on an annual basis in the local newspaper to invite interested stakeholders to participate in the process. The institutional arrangement for the Forum is as follows:

Chairperson – Makhado Municipal Mayor

Secretariat – Members of the IDP steering

Members- Members of the executive committee, Councillors, Traditional leaders, Ward committee members, Heads of Departments and senior officials, Stakeholder representatives of organised groups, Stakeholder representatives of unorganised groups, Resource persons including provincial sector departments and the district municipality; and community representatives.

• Regional IDP Consultative Meetings

Regional IDP Consultative meetings are decentralized units of the IDP Representative forum. They form the platform for more localized participation in IDP process and are constituted by the various stakeholders forming part of the IDP Representative Forum. The Regional IDP Consultative meetings resemble the IDP representative forum from a regional context. The institutional arrangement for the Consultative meetings is as follows:

Chairperson – Portfolio Chairperson for Economic Development, and Planning

Secretariat – Members of the IDP steering

Members- Councillors, Traditional leaders, Ward committee members, Heads of Departments and senior officials, Stakeholder representatives of organised groups, Stakeholder representatives of unorganised groups, Resource persons including provincial sector departments and the district municipality; and community representatives.

• IDP Steering Committee

The steering committee is a technical working team of dedicated heads of departments and senior officials who support the IDP manager to ensure a smooth planning process. The IDP manager is responsible for the process, but will often delegate functions to members of the steering committee. The following institutional arrangement exists within the Municipality.

Chairperson – Municipal manager **Members** – Heads of Departments and Senior Officials **Secretariat** – IDP Manager/IDP Coordinator

The elected council is the ultimate decision-making forum on IDP. The role of participatory democracy is to inform, negotiate and comment on those decisions, in the course of the planning process.

The institutional arrangement is reflected in detail as follows:

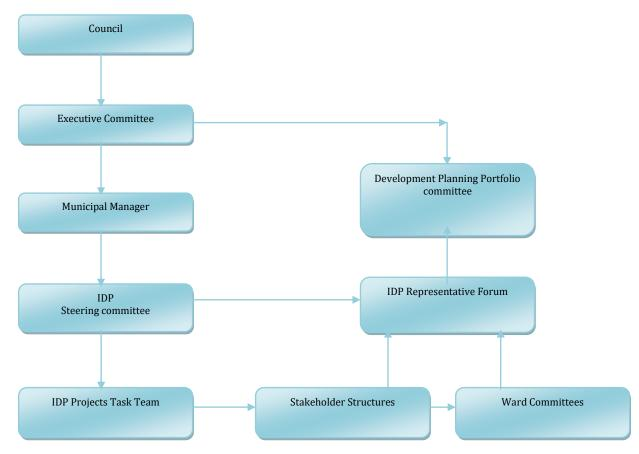


Figure 2: Makhado Institutional Arrangement Schedule

IDP PROCESS OVERVIEW

In terms of section 25 of the Municipal System Act 32 of 2000, a Municipal Council must develop its integrated development plan inline with its term of office and it must be reviewed annually in accordance with an assessment of its performance measurements in terms of section 41; and the extent that changing circumstances so demand; and may amend its integrated development plan in accordance with a prescribed process.

- Link, integrate and coordinate plans and takes into account proposals for the development of the municipality.
- Align the resources and capacity of the municipality with the implementation of the plan.
- Form the policy framework and general basis on which the annual budget must be based.
- Comply with the provision of the chapter and must be compatible with National and Provincial developmental plans and planning requirements binding on the municipality in terms of legislation.

This Integrated Development Plan (IDP) is a product of the 2023/24 IDP process and represents the 2023/24-2026/27 Draft IDP Review for Makhado Municipality. It is furthermore the principal strategic planning instrument which guides and informs all planning, budgeting, management and decision-making processes in the municipality.

Phase	Activity	Date	Time	Venue
Preparation Phase IDP Process Plan	1. IDP Steering Committee Presentation of process plan and convening of IDP Steering Committee Discussions.	August 2022	09h00	Exco Chamber
	2. IDP Representative Forum Presentation of IDP Process Plan. Discussions and inputs by stakeholders.	30 August 2022	10h00	Makhado Showground Hall
	 Council Consideration and approval of IDP /Budget Time table 	August 2022 (Special Council)	14h00	Council Chamber
Strategies	 4. IDP Steering Committee Discussions by members Discussions and inputs for the Draft Analysis 2022/23-2026/27 IDP. Preparation for IDP consultative meetings and the 2nd IDP Representative Forum. Submission of 2022/23-2026/27 IDP Projects Status Report (Presentations and working documents) Review of the Vision and Strategic Objectives (Gap Analysis) Preparation of the 1st Quarter 2022/2023 IDP Projects Progress Reports IDP Steering Committee Review of the Vision and Strategic Objectives (Gap Analysis) Preparation of the 1st Quarter 2022/2023 IDP Projects Progress Reports General Discussions Submission of 2022/2023 1st Quarter 	10 October 2022	09h00	Exco Chamber

IDP Rooster Meetings

Phase	Activity IDP Projects Progress Reports (Presentations and working documents for Next IDP Rep Forum)	Date	Time	Venue
	 5. IDP Representative Forum Consideration of the Vision and Strategic Objectives for the 2023/2024 IDP Review (Gap Analysis) Presentation of the 2022/23 1st Quarter IDP Projects Progress Reports 	30 November 2022	10h00	Makhado Showground Hall
Projects Phase	 6. IDP Steering Committee Projects line up and consideration of priority lists Restructuring of projects and reprioritisation (If necessary) Budget Inputs Discussions and Inputs Preparation of the 2nd Quarter 2022/2023 IDP Projects Progress Reports Submission of 2022/2023 2nd Quarter IDP Projects Progress Reports (Presentations and working documents for Next IDP Rep Forum) 	February 2023	09h00	Exco Chamber
	 7. IDP Regional Consultative meetings Consideration of the Draft 2023/24-2026/27 IDP Review Discussions and inputs Presentation of the 2022/2023 2nd Quarter IDP Projects Progress Reports 	April 2023 18,19,20 and 21	10h00	Showground Hall ,Waterval and Dzanani Community Hall Mutsha Hall
	8. Council Consideration and approval of the Draft 2023/24 -2026/27 IDP/Budget	31 March 2023	14h00	Council Chamber
Integration Phase	9. IDP Steering Committee Consideration and consolidation of plans, programmes and projects	May 2023	09h00	Exco chamber

Phase	Activity	Date	Time	Venue
	including those of sector departments. Preparation of Final IDP/Budget Preparation of 3rd Quarter IDP projects Progress Reports Discussions and Inputs			
	Submission of 2022/23 3rd Quarter IDP Projects Progress Reports (Presentations and working documents for Next IDP Rep Forum)	April 2023		
	Draft IDP/Budget regional consultation	18-21 April 2023		
	10. Council Consideration and approval of the 2023/24 -2026/27 IDP/Budget	31 st May 2023	14H0 0	Council Chamber

IDP Ratings (2022/23)

Municipality	IDP Outcome	Overall Rating
Makhado	High	High

SECTION 6: SPATIAL ECONOMY AND DEVELOPMENT RATIONALE

SPATIAL RATIONALE

The Spatial Development Framework forms one of the core component of a municipality's IDP as prescribed in Section 26(e) of the Local Government: Municipal Systems Act, 2000 (Act 32 of 2000). The SDF is therefore the principal planning document, which should inform all decisions pertaining to spatial planning, development and land use within the municipal area.

The main objective of the spatial analysis is to provide an overview of the municipality's spatial structure/pattern in order to effectively guide all decisions that involve the use and development of land or planning for the future use and development of land. These decisions include:

- Land use management decisions on applications for the change in land use, such as rezoning or subdivision applications
- Decisions on where and how public funds (municipal and other government agencies) are invested, such as extension of bulk service networks, or provision of community facilities
- Guide developers and investors to appropriate locations and forms of development.

The major policy documents or plans with direct impact which need to be highlighted in this part of the IDP include:

(i) <u>National Development Plan</u>

The National Development Plan aims to eliminate poverty and reduce inequality by 2030. South Africa can realise these goals by drawing on the energies of its people, growing an inclusive economy, building capabilities, enhancing the capacity of the state, and promoting leadership and partnerships throughout society. It is a plan for South Africa and it provides a broad strategic framework to guide key choices and actions. Given the complexity of national development, the plan sets out six interlinked priorities:

- Uniting all South Africans around a common programme to achieve prosperity and equity.
- Promoting active citizenry to strengthen development, democracy and accountability.
- Bringing about faster economic growth,
- Higher investment and greater labour absorption. Focusing on key capabilities of people and the state.
- Building a capable and developmental state.
- Encouraging strong leadership throughout society to work together.

(ii) <u>The Limpopo Spatial Rationale</u>

The Limpopo Spatial Rationale, 2002 proposed a hierarchy of settlements for the province by identifying different levels and scales of growth points and population concentration points. This strategy identifies criteria that should be used to identify the category of any settlements within the pre-determined hierarchy. From the criteria it is therefore possible to assign any settlement found within Makhado Municipality to its rightful position in the hierarchy.

(iii) <u>Vhembe District Spatial Development Framework</u>

The Vhembe District Municipality SDF, 2009 is significantly consistent with the recommendations and proposals contained in the Limpopo SDF 2007, especially the Spatial Development Framework map. However, not too much other detailed proposals and maps are included which can guide this section in addition to those proposals contained in the Limpopo Province SDF, 2007. Hence the District SDF will not be discussed in detail in this paragraph.

(iv) <u>The Makhado Spatial Development Framework</u>

The Makhado Municipality's Spatial Development Framework and Land Use Management System are aligned to the aforementioned Plans in order to effectively guide all decisions that involve the use and development of land or planning for the future use and development of land.

Spatial Location and Description

Makhado Local Municipality is located in the northern parts of Limpopo Province (coordinates 23° 00′ 00′′ S 29° 45′ 00′′ E) approximately 100km from the Zimbabwean border along the N1 Route. (See Locality Map below).The municipal area is 6698.294 km² (or 669829.4 Hectares) in size and strategically located on a macro scale along a major passage between South Africa and the rest of the African continent. Approximately 416 728 people currently reside within the Municipality and based on the vastness of the rural populace the municipality can be classified as predominately rural with a population density of 67 persons per square kilometer.

From a Provincial perspective the Municipality forms part of the Vhembe District Municipality together with Musina, Thulamela and Colins Chabane and can be considered as an important bypass for people travelling between Polokwane, Musina, Thohoyandou, Zimbabwe and the Kruger National

Park. Other local municipalities bordering the municipality are the Molemole and Blouberg Local Municipalities forming part of the Capricorn District Municipality, whilst the Greater Giyani and Greater Letaba Municipalities also boarder the municipality from the South East and form part of the Mopani District Municipality.

Makhado Local Municipality consists of 38 wards and is furthermore divided into four sub-regional administrative areas namely, remainder part of Luvuvhu, Dzanani, Waterval and Makhado.

Hierarchy of Settlements

Criteria Used to Determine Hierarchy

The criteria used to identify different settlement hierarchies are derived from the Limpopo Spatial Rationale. The following criteria played a very important role in the identification of settlement clusters and also in the identification of growth points and population concentration points in the municipal area:

- **<u>Population size</u>** concentration of relatively large numbers of people)
- **<u>Population density</u>** being the number of people per hectare per settlement
- <u>Settlements or a group of settlements, which are located, close to each other.</u> Smaller settlements have been included where they may functionally form part of the settlement cluster and therefore the growth point/s or population concentration within such a settlement cluster.
- The location of individual settlements or group of settlements along main arterials (e.g. National, provincial or main district roads) which are usually tarred roads. Not all the settlements are directly adjacent to these main roads or intersections of main district roads. Other Settlements which are within close proximity to these roads have in some instances also been included
- The location of existing health infrastructure such as clinics, but more specifically health centers and hospitals. Clinics are situated throughout rural areas, often in small settlements. Growth points and many of the population concentrations have higher health facilities or have more than one clinic situated within the population concentration.
- <u>The location of tertiary education facilities.</u> These facilities are usually located in higher order nodes such as growth points and sometimes in population concentration points. Although primary and secondary schools occur throughout the Vhembe District, a municipality's consideration was given to the location of these schools in the identified growth points and population concentrations. Most of these nodes have a significant number of primary and secondary schools located within the cluster area.
- The location of government offices, as well as local municipality and district municipality offices were considered with the identification of priority development nodes. By far the majority of these office functions are situated within growth points or population concentrations. Provincial and regional office functions are, however, within the identified growth points.
- Existing economic activities such as businesses, mining activities in or in close proximity of these development clusters have also played an important role in the identification of clusters with growth points and population concentrations within these settlement clusters.

• The availability of water (both bulk and internal reticulation) has been considered to some extent in the identification of the proposed hierarchy of settlements. The present levels of internal water supply (in terms of RDP standards) were investigated and were considered with the identification of settlement clusters, but to a lesser extent. Furthermore, the availability of bulk water supply over the short to longer term has also been considered but generally not regarded as a disqualifying factor. In some of the local municipal areas, the water supply levels are so low that if it is used as a key element for evaluation no meaningful nodes can be identified as growth points or significant population concentrations for future development.

The above-mentioned criteria were applied as far as possible with the identification of the settlement hierarchy. Some of the settlements are relatively small, while large areas consist of commercial farms and smallholdings.

The above-mentioned criteria were therefore applied less rigidly in the identification of an appropriate settlement hierarchy for these local municipality areas. It can be stated that depending on the local circumstances this criteria was applied with some flexibility to accommodate the specific prevailing circumstances in an area.

Selected rural settlements (e.g. growth points and population concentrations) are likely to grow in terms of population size and local economic development. The population sizes together with local economic development potential will result in the natural growth of these settlements, which in turn could form the basis for longer term sustainable growth and development. It is envisaged that growth and development of the selected identified priority development nodes (e.g. growth points and population concentration points) will ultimately result in a gradual decline of other smaller settlements in the rural areas. At present, there is already a tendency for people to migrate from smaller settlements to larger settlements in the district or to neighbouring districts and even to other provinces.

Hierarchy and Order of Settlements

The revision of the Limpopo Spatial Rationale (2002) proposed a hierarchy of settlements based on the new local government structure, as well as on policies and information that was not available during the compilation of the original Limpopo spatial rationale document in 1999. According to the Municipal SDF the Limpopo Spatial Rationale, 2002 is since outdated, therefore for the purpose of this section the hierarchy of settlements will therefore be interpreted according to the latest (reviewed) version of the provincial planning document, titled Limpopo Spatial Development Framework, 2007. The proposed settlement hierarchy for Makhado local municipality in terms of the document can be described as follows:

- **1st Order Settlements** Settlements which include the provincial growth points, district growth points and the municipal growth points.
- **2nd Order Settlements** Settlements which comprise of the Population concentration points.
- **3rd Order settlements**. Settlements which are local service points.

In due consideration of the above, the following tables provide a comprehensive outline of the latest proposals in respect of the hierarchy of settlements for Makhado Municipality, namely. A map depicting the information provided below is also inserted hereunder for reference.

Hierarchic Order of Settlement	Туре	Cluster name	Settlement within cluster
1 ST Order Settlement	PGP	Makhado Provincial Growth	Louis Trichardt Town
(Growth Points)		Point	including Tshikota
	DGP	Elim/Waterval District	Elim/Waterval rural;

Hierarchic Order of Settlement	Туре	Cluster name	Settlement within cluster
		Growth Point	Mpheni; & Waterval urban.
	MGP	Madombidzha	Depot Village;
		Municipal Growth	Dzumbathoho;
		Point	Madombidza Zone 1;
			Madombidza;
			Madombidza Zone 2;
			Madombidza Zone 3;
			&Rathidili.
2 ND Order Settlement	PCP		See Table 2.4.2.2 a
(Population Concentration		Ravele	See Table 2.4.2.2 b
Points)		Tshino	See Table 2.4.2.2 c
		Tshakhuma	See Table 2.4.2.2 d
		Maebane	See Table 2.4.2.2 e
3 RD Order Settlements	LSP	Settlement name:	
(Local Service		Buysdorp; Thalane;;	
Points)		Amancisini;	
		Valdezia; ;	N/A
		Vleifontein;	
		Waterpoort.	
	Table	4: Hierarchy of Settlements	S

Source: Makhado SDF, 2011

The following tables reflect settlement clusters for Magoro, Ravele, Tshino, Tshakhuma and Maebane as indicated in the above table.

Table 5: Magoro population concentration areas and settlements

Population Concentration Point	Settlements within cluster
Magoro PCP	Chavani; Bungeni; Ha-Mashamba; Lemana; Makulani; Mashapa; Mashau-Tondoni; Mufeba; Mufeba West; Nwaxinyamani; Shirley; Sidoni; Thiofhi;

Table 6: Ravele population concentration areas and settlements

Population Concentration Point	Settlements within cluster
Ravele PCP	Gogobole; Ha-Rahamantsha; Ramakhuba; Ravele; Tshiozwi.

Table 7: Tshino population concentration areas and settlements

Population Concentration Point	Settlements within cluster
Tshino PCP	Ramakhuba; Tshino; Tshivhazwaulu.

Table 8: Tshakhuma population concentration areas and settlements

Population Concentration Point	Settlements within cluster
Tshakhuma PCP	Ha-Mutsha; Khodesa; Khwekhwe; Rembander;
	Tshakhuma; Tsianda.

Table 9: Maebane population concentration areas and settlements

Population Concentration Point	Settlements within cluster
Maebane PCP	Midoroni; Maebani; Muduluni; Raphalu; Siyawoodza;

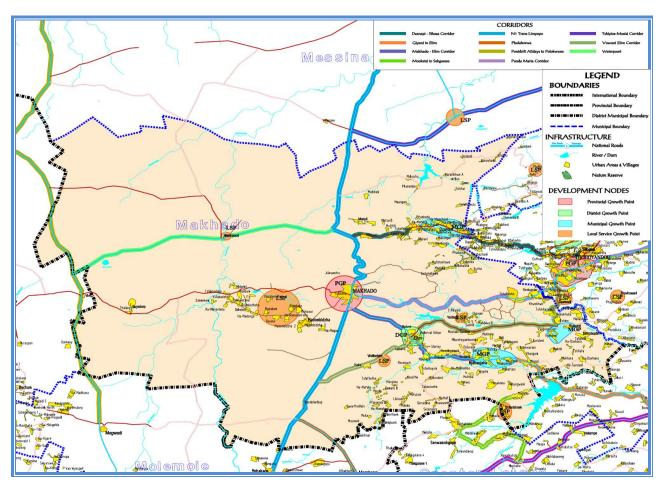


Figure 3 : Development Nodes, Corridors and Infrastructure Source: Makhado SDF, 2011

Land Use

The majority of the population reside in rural areas. The rural areas are the most underdeveloped with large open spaces. Large sections of the open spaces are used for farming purposes with approximately 10 478 farms in the Municipal area. The establishment of the Soutpansberg Conservancy should significantly boost the local tourism sector.

Most of the areas in-between settlements are utilised for farming purposes resulting in these areas being under constant threat of environmental degradation. The physical development in these areas largely takes place in reaction to new needs that manifest over time. Large disparities exist between the different communities with regard to their respective levels of development. The size of the Municipality has brought about a situation where there are villages that are fairly well developed in contrast with other rural areas, which have developed very slowly. In addition to this, there are villages which have over time proven themselves as natural growth centres (villages that have larger populations with better infrastructure but not proclaimed). Due to continued urbanisation, there is an urgent need to provide housing in order to avert uncontrolled settlement.

Land in the rural areas is held in trust by government for the traditional authorities. The relevant legislations make private land ownership impossible. In such cases, the individual has to get the necessary approval from the traditional council, the site has to be properly surveyed, and the diagram submitted to the offices of the Land Surveyor General in Pretoria for approval. In practice there are few examples of people getting private land ownership in this manner, as traditional councils are in general very hesitant to part with their land. At present the dominant form of land ownership in the rural areas is the Permission to Occupy (PTO). A PTO does not constitute full private ownership and can therefore not be used as collateral at any of the commercial banks.

Some of the current land development legislation is applicable to certain areas, which complicates development within the municipality. Some of the legislations have been delegated to the Municipality, but most of the former homelands legislations are still vested with the province. This makes it almost impossible for the Municipality to have thorough control over its area of jurisdiction in terms of land uses and the payments of rates and taxes. Apart from the variety of legislations applicable in certain areas, a numbers of stakeholders are also involved in the allocation and use of land. These are Traditional councils, the Municipality and the department of Cooperative Governance, Human Settlement and Traditional Affairs, this situation further contributes to a lack of development, specifically in the rural areas.

On a macro scale the majority of prevailing land uses within the Municipality include, commercial, conservation, cultivated land, forestry, mining, residential, subsistence farming and large pockets of unspecified land parcels, fundamentally zoned agricultural. The base land use map (figure 2.2.3) below reflects the aforementioned.

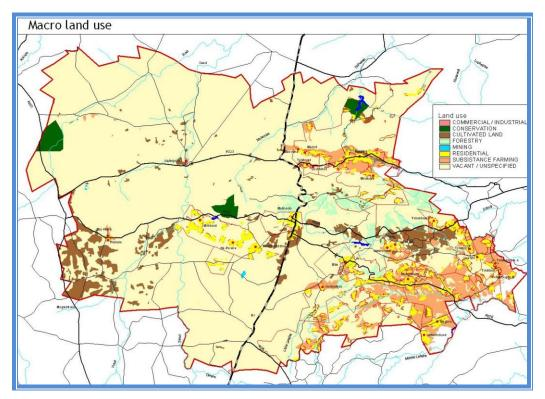


Figure 4: Micro Land Use

Source: Makhado SDF, 2011

Transportation Networks

Roads

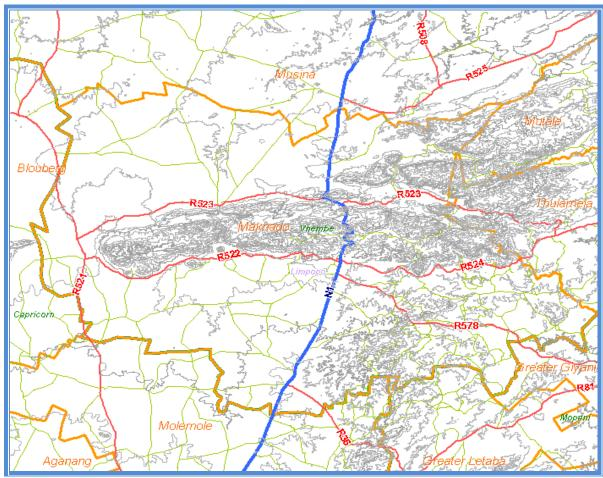
In the Limpopo Province there are four major provincial development corridors, namely the Phalaborwa Corridor, the Dilokong Corridor, the East-West Corridor and the Trans-Limpopo Corridor. The Trans-Limpopo Corridor proceeds through the Makhado Municipality and follows the N1-National Road from Polokwane in the south through Makhado into Musina and Zimbabwe in the north.

The following table shows the significant freight and transportation network in the Municipality.

Route No.	Short Description	Description of route & significance
N1	Polokwane-Makhado-Musina	Forms part of the Trans-Limpopo Corridor which proceeds through the Makhado Municipality and follows the N1- National Road from Polokwane in the south through Makhado into Musina and Zimbabwe in the north.
R 523	Alldays – N1 - Thohoyandou	Linking from R521 from Vivo/Alldays (Blouberg) in the west and into an eastern direction to the N1, where it crosses the N1 north of the Soutpansberg and passes through Ndzhelele and proceeds east towards Sibasa & Thohoyandou (Thulamela) and finally towards the Kruger National Park.
R 522	Vivo-Makhado	Linking from R521 from Vivo in the west into an eastern direction south of the Soutpansberg into Louis Trichardt town and the N1.
R 524	Makhado-Thohoyandou	From Louis Trichardt Town and the N1 it proceeds south of the Soutpansberg into an eastwards direction to Thohoyandou (Thulamela) and the Kruger National Park.
R 578	Makhado – Giyani	From Louis Trichardt Town it proceeds into a south-eastern direction towards Giyani (Greater Giyani)

It is also important to reflect that the N1 route proceeds in a north-south direction (almost in the middle) through the municipal area via the Hendrik Verwoerd tunnel through the Soutpansberg conservancy, linking South Africa with the north.

On the other hand, the provincial (link) roads run in an east-west direction, all linking with the N1 in one way or the other. Some proceed parallel north and others parallel south of the Soutpansberg, linking the region and adjacent municipalities to Makhado and the N1, resulting in a good network of major secondary access routes

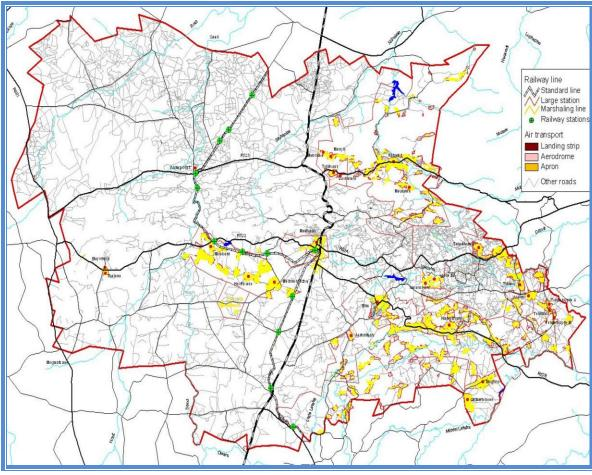


The map below reflects the network linkage between the aforementioned routes.

Figure 5: Major Transportation Networks within the Municipality Source: Makhado SDF, 2011

Railway line and Airports

There is a major railway line passing from the south through the Makhado municipal area up towards Louis Trichardt town. From Makhado it turns west towards the direction of Maebane. From Maebane it turns north through the mountain and through Waterpoort and proceeds towards Musina. Makhado has one civil aerodrome/airport west of Louis Trichardt town for use by smaller aircraft and use for private air travel and small commercial air dispatch. Makhado Municipality also houses the Makhado Air Force Base of the South African Air Force (SAAF), which serves as a strategic military installation for the South African Defense Force Nationally.



The map below reflects the rail network passing through Makhado Municipality.

Figure 6: Rail line and Airports within the Municipality Source: Makhado SDF, 2011

Land Administration

Land Ownership

Land ownership in the area is characterised by private ownership in proclaimed townships, state ownership (departments, Makhado Municipality, etc), and tribal land which is held in trust by traditional leaders. In tribal areas the dominant form of land tenure is the Permission to Occupy (PTO).

The majority of inhabited land within the municipality is owned by government in various forms. This category includes tribal land, land held by government departments but excluding parastatals, and the latter accounts for nearly 2.79% of the land. Land held under private ownership accounts for about 49.31% of the total land in Makhado. The table below depicts the types of land tenure and percentage distribution within the Municipality.

CATEGORY	TOTAL LAND (Ha)	PERCENTAGE (%)
Government	374400.923	29.91%
Parastatal	34977.659	2.79%
Private	617106.097	49.31%
Unspecified	12577.179	1.00%

Table 11: Land OwnershipSource: Makhado LED Strategy Review 2012

The VDM Land Audit further reveals that government owned land is distributed in large pockets in the north-eastern portion of the Louis Trichardt town within the former Venda homeland area, eastern and south-eastern portion of the Municipality within the former Venda and Gazankulu homeland areas and south-west of the Louis Trichardt town within the former Venda area. Private land is located primarily through the central and western portions of the Municipality with the exception of the Levubu area along the R524.

Land Tenure Status

The table below reflects the land tenure status of households in Makhado.

Tenure Status	Households
Owned but not yet paid off	5 750
Occupied rent-free	38 520
Owned and fully paid off	78 113
Other	2 140
Total	124 523

Table 11: Census 2011, Land Tenure Status Source: Stats SA 2011 National Census, www.statsa.co.za

Land Claims

Makhado Municipality has numerous land claims lodged with the Department of Rural Development and Land Reform. For the purpose of this section it is important to mention that there is a lack of current or updated information on claims. The following tables reflect the number of land claims lodged in Makhado Municipality.

NUMBER OF CLAIMS LODGED	1042	Total within the DISTRICT
Number of Claims Settled	898	+ 13 which are settled in part =911
Urban Claims	129	
Rural Claims	748	
Outstanding claims	124	

Land Claims Statistics

Project	Urban/ rural	Claims Lodged	Households	Beneficiaries	Hectares
Getrudesburg	Rural	1	1030	5150	660.067
Kranspoort	Rural	1	120	600	1 542.8568
Mavungeni	Rural	1	200	1 000	1 489.0 283
Munzhedzi	Rural	1	600	426	N/A
Ximangi	Rural	1	250	1 250	718.8 758
Manavhela	Rural	1	600	430	2 611.7427
Ntavheni-	Rural	300	530	11 000	N/A

Project	Urban/ rural	Claims Lodged	Households	Beneficiaries	Hectares
Kutama/Sithumule					
Community					
Moddervlei Comm.	Rural	3	257	992	1 987.5 355
Levubu Phase 1	Rural	7	1 1 2 1	3 775	5 381.9 079
Hlomela Comm	Rural	2	72	20 000	N/A
Maphodo Mushasha	Rural	1	131	917	2 979.9 362
Begwa					
Tshikota Comm	Urban	129	129	129	N/A
Muhovha cluster (9) communities	Urban	14			N/A
Muhohodi phase 1	Rural	8	-	-	554.4675
Songozwi Phase 1	Rural	0	0	0	0
KALAN (10047364)	Rural	1			Financial compensation
Mtsetweni (1700)	Rural	1	279	360	0
Tshathogwe	Rural	1	97		3285.5224
Muhovha 1 and 2		1	113	264	1056.4344
Mudimeli	Rural	1	6800		
Mulelu	Rural	1	546.82		
Marandela	Rural	1	285.4		
Matidza	Rural	1	51.936		
Luvuvhu phase 1 and 2					
Ravele	Rural	1			
Ratombo	Rural	1			
Masakona	Rural	1			
Tshitwane	Rural	1			
Tshigalo	Rural	1			
Tshivhazwaulu	Rural	1			

Claims settled in part in Makhado Municipality

Claim Name	Rural/ Urban	Claim Lodged	Status	Beneficiaries	Hectares
Lishivha (1908)	Rural	2	Settled in part		
MULAMBWANE (10672)	Rural	1	Settled in part		
Tshivhula (1819)	Rural	3	Settled in part		
Mananzhele (1887)	Rural	2	Settled in		

Claim Name	Rural/ Urban	Claim Lodged	Status	Beneficiaries	Hectares
	orbuit	Lougeu	part		
Mamphodo, Mushasha, Begwa (1707)	Rural	4	Settled in part		
Mokororwane (690)	Rural	1	Settled in part		
Songozwi Phase 1	Rural 1	1	Settled in part		
Muhovha Cluster (2722)	Rural	14	Settled in part		
Nthabalala (5559)	Rural	1	Settled in part		
Phase 1					
Muhohodi Phase 1	Rural				
Songozwi Phase 1	Rural	1	213	507	396.3088
Kalan (10047 364)	Urban	1	0	0	Financial Compensation
Mtsetweni (1700)	Rural	1	0	0	0
Tshathogwe (513)	Rural	1	0	0	0

List of Land claims statistics settled in the Makhado Municipality

NO	CATEGORY	STATISTICS	MUNICIPALITY	
1	Total number lodged	168	Makhado	
2	Total number of households	2653	Makhado	
3	Total number of beneficiaries	8496	Makhado	
4	Extent in hectares	44174.6947	Makhado	
5	Total number settled	52	Makhado	

Current Land Claim Status in Makhado Municipality

KRP	District Municipality	Local Municipality	Claim Name	Property Description	Status
10171	Vhembe	Makhado	Leshabane HM	Olifantshoek 65 LT	Research
10987	Vhembe	Makhado	Chief Netshilindi JM	Locatie Van Knopneuzen 230 LT	Research
9995	Vhembe	Makhado	Ratshilumela B	Witvlag Farm in Louis Trichardt	Research
5568	Vhembe	Makhado	Makongoza Dynasty	Kidsgrove 739 MS, Davenham 740 MS, Wwemlow 786 MS, Alaska 784 MS, Beeston 785 MS, Klipfontein 789 MS, Outlook 789 MS, Fife 790 MS, Harnham 793 MS, Zwarthoek 796 MS	Negotiations
5566	Vhembe	Makhado	Mahatlane Tribe	Hoegmond 285 LT, Negotiation	

KRP	District Municipality	Local Municipality	Claim Name	Property Description	Status
				Nieuwveld 294 LT, Grootfontein 279 LT, Zonneblom 277 MT, Morgenzon 94 MT, Piesandhoek 74 MT, Ossenhoek 70 MT, Hoogmond 69 MT, Helderwater 95 MT, Zonneblom 105 MT	
2418	Vhembe	Makhado	Mahonisi Royal Family Community	R/E, Ptn 2 & 6 of Locatie van Knopneuzen 230 LT,Frank Mennie 229 LT,R/E & Ptn 1 of Molenje 204 LT, Natorp 227 LT, Seelig 206 LT,Krause 226 LT, Ireland 210 LT, Van duuren 207 LS, Jimmy jones 205 LT, Matlictt of Murzia Fera 25 LT, R/E, Ptn 1 & 2 of Alverton 26 LT, R/E & Ptn 1 of Langverwacht 27 LT	Negotiations
10174	Vhembe	Makhado	Khorombi AM	Roodewal-Unclear	Research
10031 979	Vhembe	Makhado	Mphakati Community	Verzamiling Van Waters 31 LT, Naboomkop 50 LT, Ongedacht 52 LT, Schynshoogte 29 LT, Vygeboomspruit 53 LT	Research
12205	Vhembe	Makhado	Sadiki Community	R/E of Waterpan 401 LS, Ptn 1 & 2 of Vleigenpan 381 LS	Negotiations
1065	Vhembe	Makhado	Mokkiebo ME	Oatlands 251 MS	Research
1043	Vhembe	Makhado	Manakane DP	William Porter 90 MS	Research
2127	Vhembe	Makhado	Serakalala Community	York 93 LS, R/E of Bouw 350 LS, Schopioen 344 LS, R/E, Ptn 1 & 2 of Rad Voreouw Walde 349 LS, Leyden 114 LS, R/E & Ptn 1 of Bottelput 353 LS, Bellevue 351 LS, Cambrais 352 LS, Commissiedraai 354 LS, Mara 38 LS, R/E & Ptn 1 of Buisdorp 37 LS, Ptn of York 108 LS, Buisplaats 51 LS, Houtrivier 50 LS, Neu Stats 113 LS, Uitval 58 LS	Court Referral
429	Vhembe	Makhado	Kibi Community	Radolph 17 LS, Witfontein18 LS, Zwartklip 20 LS	Negotiations
261	Vhembe	Makhado	Mamadi ML/MA	Keith 363 MS, Middelzicht 345 MS, Brakrivier 347 MS, Dorstig 364 MS, Stofkraal 365MS	Research
1811	Vhembe	Makhado	Lethothe Ga Mohola	Leyden 114 LS, Rade Vroue Walda 349 ls, Bouw 350 LS,	Research

KRP	District Municipality	Local Municipality	Claim Name	Property Description	Status
			Community	Scopioen 344 LS, Bellevue 351 LS, Bottelput 353 LS, Cambrais 352 LS, Commissiedraai 354 LS	
10672	Vhembe	Makhado	Madzhie Community	Potgietersrus 44 LS, Ottosdal 45 LS, Ottoshoek 46 LS	Negotiations
417	Vhembe	Makhado	Neluvhola Community	Ptn 0-5 of Wolweroode 38 LT	Negotiations
386	Vhembe	Makhado	Matsa MP	Mopani 717 ms, Drylands 718 MS, Fripp 645 MS, Serolle 204 MS	Research
10065	Vhembe	Makhado	Maluleke M	Unclear Property in the Kruger National Park	Negotiations
7358	Vhembe	Makhado	Mphelo SJ	Elim Hospital and Sweet waters farm land Swedish Mission Churh land	Research
1698	Vhembe	Makhado	Borchers Community	Driefontein 33 LT	Negotiations
393	Vhembe	Makhado	Mulanndwa Community	Bloemfontein 232 MT, Greystones 222 MT	Research
2725/ 748/4 17	Vhembe	Makhado	Wolferoode Community	R/E, Ptns 1,2,3,4,5 & 6 of Wolferoode 38 LT	Negotiations
9911	Vhembe	Makhado	Masia Territorial Council	R/E of Naboomkop 50 LT, Ongedacht 52 LT, Caledon Thogou 62 LT, Niewe vlaagte thogoli 62 LT, Margeilles 65 LT, Hoogmoed 69 LT, Ossenhoek 70 LT, Piesangfontein LT, Tswinga/Mphaphuli 278 MT, Ptn 1,2,3,4,5,6,7,13,14,15,16,17, 18,19,20,21,23,24,25 & 26 of Verza	Negotiations
1757	Vhembe	Makhado	Mashau Territorial Council	Welgevonden 36 LT,Morgenzon 09 LT,Riverland 09 MT,Malmesburg 72 LT,Piesangfontein 71 LT, Grootfontein 33 LT, De Hoop 68 LT, Styldrift 46 LT, Thornsdale 73 LT, Wolweroode 38 LT, Grootfontein 47 LT, Driefontein 33 LT, Riverplaas 87 LT, Beaufort 32 LT, Ptn 1,2,3,4,5,6,7 of De Hoop 68 LT,Ptn 1 of Malmesbury 72 LT, Ptn 1 of	Gazetted

KRP	District Municipality	Local Municipality	Claim Name	Property Description	Status
				Thorndale 73 LT, Ptn 6,7,8 & 10 of Styldrift 46 LT, Ptn 1 of Grootfontein 47 LT, R\E,Ptn 1,2,3,4,5,6,7,8,9,10,11,12,13, 14,15,16,17,18,19,20,21,22,2 3,24,25,26,27,28,29,30,31,32 & 33 of Klipfontein 34 LT, Ptn 1,2,3,4,6,7,8,9,10 & 11 of Welgevonden 36 LT, Ptn 2,3,4 7 5 of Wolferooden 38 LT, Ptn 1,2,3,4 & 5 of Driefontein 33 LT, Ptn 5,6,7,8,9,10,11,12,13,14,15,1 6,17,18,19,20,21,22,25,26,27 ,29 & 31 of Beaufort 32 LT, Morgenzon 9 LT.	
470	Vhembe	Makhado	Masagani Community	R/Eptn 1,R/E of Ptn 2, Ptn 4,5,R/E of Ptn 6, R/E of Ptn 7, Ptn 10,12,16,18,21,23,R/E of Ptn 24,25,26,29,30,R/E of Ptn 31,32,33,36,39,40,41,42,43,4 4,47,48,49,63,64,66,67,68,69 ,75,82,83 of Bergyliet 288 LS	Negotiations
2383	Vhembe	Makhado	Ramalamula MJ	Roxonstone 795 MS, Morningsun 729 MS, Marius 732 MS, Zwarthoek 796 MS, Little Leigh 730 MS	Negotiations
779	Vhembe	Makhado	Shihambanyisi Community	Bushy Park 76LT De Hoop 68 LT	Negotiations
5567	Vhembe	Makhado	Erasmus D.F	Syfrgat 474 LS	Research
10903	Vhembe	Makhado	Kotzee AA	Ha Gumba	Research
3618	Vhembe	Makhado	Tiyani (Nkanyane)commu nity	Nooitgedacht 90LT, Weltevreden 118 LT	Negotiations
1661/ 776	Vhembe	Makhado	Ntshuxi Community	Riversdale 75 LT	Negotiations
7843	Vhembe	Makhado	Adam Ahmed	105 Kruger Street Erf 215 Louistrichadt/ Erven 215, 2226	Negotiations
7831	Vhembe	Makhado	Mahomed A	Erf 215, 2226, 37 Joubert Street Loistrichardt	Research
727	Vhembe	Makhado	Olifantshoek Community	Geraldine 119 LT	Negotiations
763	Vhembe	Makhado	Mangove Community	Mariniersdrift 115 LT	Negotiations
2681	Vhembe	Makhado	Musekwa Tribe	R/E, Ptn 1 & 2 of Marius 732 MS, Fenton 733 MS, The Folly 734 MS, R/E & Ptn 2 of Masequa 714 MS,	Negotiations

KRP	District Municipality	Local Municipality	Claim Name	Property Description	Status
				Overwinning 713 MS, Frip 645 MS, Annex 710 MS, Grootgeluk 711 MS, Sulphur Springs 563 MS, Castle Koppies 652 MS, Windhoek 649 MS, Tanga 648 MS	
792	Vhembe	Makhado	Cakata Community	Musekwa 194 MT, Strathaird 173 MT, Afton 171 MT, Keerwater169 MT, Theiel 168 MT, Van graan 167 MT, Garaside 164 MT, Smokey 163 MT, Nicholson 163 MT	Negotiations
1844/ 11121	Vhembe	Makhado	Xihahele Community	R/E, Ptns 1,2,3,4,5,6,7,8,9,10,11,12,13, 14,15,16,17,18,19,20,21,22,2 3,24,25,26,27,28,29,31 & 31 of Beaufort 32 LT	Negotiations
2128	Vhembe	Makhado	Shavhani TN	Mpsema 219 MT, Chewa 52 LS	Negotiations
369	Vhembe	Makhado	Mabasa T	Cadiz 248 MT, Libson 12LT, Klein Australia 13 LT, Seville 250 MT	Negotiations
5340	Vhembe	Makhado	Vhamueda Community	Fig 238 MT,Ruigfontein 239 mt,Geluk 240 MT,Ptn 3,4,5,6,7,8,9,10,11,12,13,14, 15,16,17,18,120,21 of Piesanghoek 244,Suzette 32 MT ext 1382. 11557 Hettie 33 MT, Wendy 86 MT, Minnie skirving 34 MT	Research
347	Vhembe	Makhado	Nelitshindu T.P.M	Cross 117 MT	Research
781	Vhembe	Makhado	Shitaci Community	Malmesburg 72 Land 243, 7890,	Negotiations
773	Vhembe	Makhado	Bungeni Community	Driefontein 77 LT	Negotiations
11059	Vhembe	Makhado	Ntsuni Tribe	Golden, Snyman, Jan, Andre Fourie Farms	Negotiations
733	Vhembe	Makhado	Mahlahluvhani Community	Welgevonden 36 LT	court referral
1858	Vhembe	Makhado	Nwa-Matatane Community	Magor 63 LT, Wagendrift 64 LT	Negotiations
1558	Vhembe	Makhado	Kwalitho Community	Magoro 63 LT, Wagendrif 64 LT	Research
7836	Vhembe	Makhado	Zondo CM	Stand No 58 Louis Trichardt	Research
1856	Vhembe	Makhado	Bokisi Comminity	Maschappe 82 LT, Zeekoegaat 79 LT, Groenvlei 89 LT, Middlefontein 78 LT, Avondale 88 LT, Riverplaats 75 LT, Rossbach 83 LT, Bushy Park 76 LT	Negotiations

KRP	District Municipality	Local Municipality	Claim Name	Property Description	Status
351	Vhembe	Makhado	Vhutshavhelo Community	Entabeni 251 MT	Negotiations
10992	Vhembe	Makhado	Magoro Community	Groot fontein, Samaria Hill, Bungeni	Negotiations
1E+08	Vhembe	Makhado	Mphakathi Community	R\E, Ptn 1,2,3,4,5, R\E of Ptn 6,R\E of Ptn 7, 13,17,R\E of Ptn 18, R\E of Ptn 20, R\E of Ptn 21,23,24,25 & 26 of Versamelling Van water 31 LT, R\E of Naboomkop 50LT,Ongedacht 52 LT, Schyynshoogte 29 LT,R\E of Waterboom 30 LT	Research
748	Vhembe	Makado	Mamukeyani Community	Matlicatt of Muzia Fere 25 LT	Negotiations
7833	Vhembe	Makhado	Ramabulana Matodzi	ERF 4264433 Louistrichadt	Research
5571	Vhembe	Makhado	Visser MPS	Kleinfontein 521 LS, PTN2	Research
10290	Vhembe	Makhado	Andendorf Johannes Mathew	Mungenoegen 166 LT, Farm Mungenoengen 436 LS, 541 MS	Research
11137	Vhembe	Makhado	Ramphabana Tribe	Tshibielwe 269 MT, Ptn 0 7 1 of Ostend 63 MT	Negotiations
368/5 561	Vhembe	Makhado	Tshikhudo Ramavhoya Community	Vondeling 285 LS,	Negotiations
6253	Vhembe	Makhado	Morale LP	Brombreek 272 MS	Research
8930/ 7834	Vhembe	Makhado	Green Gussy Agnes	ERF No. 728 Louis Trichardt	Negotiations
1736	Vhembe	Makhado	Mosesi Mabia Lazarus	Kalkven 299 LS	Research
7838	Vhembe	Makhado	Kharbai AMC	24 Trichadrt Street Louis Trichadt	Research
1567	Vhembe	Makhado	Mbulu Community	Entabeni 251 MT	Negotiations
1675	Vhembe	Makhado	Thalana Community	Buisdorp 37 LS	Research
1677	Vhembe	Makhado	Mashohla Solomon Kgarijana	Albert Farm 686 MS	Research
1866	Vhembe	Makhado	Sikhunyani Community	Grootfontein 47 LT	Negotiations
12189	Vhembe	Makhado	Leswane Johannes Rooi	Seringkraal 680 MS	Research
10889	Vhembe	Makhado	Lisoga Headman	Schyffontein 798 MS	Research
424	Vhembe	Makhado	Ba-leha Tribe	Diepdrift 299 MS , Oatlands 251 MS, Purekrantz 250 MS, Alldays 299 MS	Research
7832	Vhembe	Makhado	Hassim HH	ERF 184, Louistrichadt	Research
7820	Vhembe	Makhado	Maumela TA	R/E of Ptn 31 of Erf 1380	Negotiations

KRP	District Municipality	Local Municipality	Claim Name	Property Description	Status
				Miluwani (Thohoyandou Ext C)	
7840	Vhembe	Makhado	Carrim A	100 Kruger Street Louistrichadt ERF 210	Negotiations
10326	Vhembe	Makhado	Mashavela Community	Ha Mashavela	Research
1741	Vhembe	Makhado	Matlabeka Family	Zoutpan 459 MS	Research
1071	Vhembe	Makhado	Meside Thalifi Petrus	Vriendchasdal 323 MS, Hiuewe geneva 326 MS, Gordon 310 MS, Ettenmouth 327 MS,	Research
3626	Vhembe	Makhado	Mpofu Community	Spelonkwater 383 LS, Langgedacht 414 LS, Driekoppies 380 LS, Duikershoek 389 LS, Vliesenpan 391 LS, Llegenpan 391 LS, Spelonkwater 383 LS, Schaapkraal 387 LS, Bankop 319 LS, Marilashoek 388 LS, Lastpost 386 LS, Boschluiskloof 412 LS, Baviaanskloof 384 ls,	Research
5564	Vhembe	Makhado	Dithakoni (Ga- Maroba) Community	Brand hoek 419 LS, Buitfontein 422 LS, Vluantkraal 420 LS, Lurkaspoort 421 LS, Groenepunt 423 LS, Bellevue 424 LS, Klipput 425 LS, Doornveld 426 LS, Kaaldraai 427 LS, Makoppa 466 LS	Court referral
10967	Vhembe	Makhado	Muengedzi Community	Pluts 296 LS, Grutz 308 LS, Sliedrecht 303 LS	Negotiations
2588	Vhembe	Makhado	Davhana Royal Council		

KRP	District Municipality	Local Municipality	Claim Name	Property Description	Status
				Ptn 2, Ptn 1,3,4,5,6 & 7 of De Hoop 68 LT, R\E & Ptn 1 of Thornedale 73 LT,R\E, Ptn 1,2,3,4,6,7,8,9,10 & 11 of Welgevonden 36 LT, Driefontein 77 LT,Grootfontein 78 LT, Zeekoegat 79 LT, Maschappe 82 LT, Watervaal 45 LT, Ballymore 42 LT, Klipfontein 34 LT, Morganzon 9 LT, Goedehoop 8 LT, Beja 39 LT, Middlefontein 78 LT, Uitspanning 40 LT, R\E, Ptn 4,5,7,13,14,15,16,20,22,23 & 25 of Doornspruit 41 LT	
1927	Vhembe	Makhado	Kharivhe Community	Goedverwacht 224 LS, Uitkyk 218 LS, Buffelspoort 222 LS, Kranskop 220 LS, Spitskop 217 LS,Kalkoven 299 LS, Koedoesvlei 47 LS	Negotiations
397	Vhembe	Makhado	Vhambedzi vha Khambele Tribe	Ross 265 MT	Settled/Dism issed
11713	Vhembe	Makhado	Mmbooi Community	Morgenzon 90 LT, Gioedie hoop 80 LT, Welgevonden 40 LT, Klipfontein 340 LT, Welgevonden 340 LT, Maschappes 82 LT	Negotiations
419	Vhembe	Makhado	Eloff WSM	Studholme 229 MT	Research
2210	Vhembe	Makhado	Givha NA	Waterfall 224 MT,Geluk 240 MT, Vergenoeg 228 MT, Sandfontein 232 MT, Vreemdeling 236 MT, Welgevonden 235 MT, Sterkwater 233 MT, Cliffside 225 MT, Studholme 229 MT, Fife 790 MS, Mattray 282 MT, Magalarest 279 MS, Schyffontein 798 MS, Minastone 804 MS, Middelfontein 803 MS, Sunnyside 807 MS, Vlakfontein 806 MS, Fleurfontein 811 MS, Punchbowl 799 MS, Clydesdale 800 MS, Mooiplaats 728 MS, Franzhoek 726 MS, Devils' Gully 720 MS, Paradise 724 MS	Research
508	Vhembe	Makhado	Meela Family	R/E, Ptns 1,2,3 & 4 of Joppa 473 LS	Research

KRP	District Municipality	Local Municipality	Claim Name	Property Description	Status
10978	Vhembe	Makhado	Chief Neduvhuleza TS	Unclear Property	Research
1664	Vhembe	Makhado	Lwamondo Community	Entabeni 251 MT	Negotiations
420/2 479/2 480	Vhembe	Makhado	Wayeni Community	Bellievue 74 LT	Negotiations
1758	Vhembe	Makhado	Muhohodi Community	Elendsfontein 284 LS	Negotiations
9995	Vhembe	Makhado	Netshilumela B	Vitflagg Farm	Research
378	Vhembe	Makhado	Matshabawe Community	Piesanghoek 244 MT	Research
11047	Vhembe	Makhado	Dombo Community	Seville 250 MT	Research
379	Vhembe	Makhado	Mandiwana TJ	Rietbok 226 MT	Research
7827	Vhembe	Makhado	Makwakwa Family	Tabaan 55 LT	Research

Physical Environment

To clarify the physical impediments, constraints and opportunities on future development, it is necessary to provide a picture of the form giving elements such as

- Important natural features (mountains, rivers, wetlands, vegetation types) or resources (e.g. minerals, marine resources);
- Environmentally sensitive conservation and recreation areas;
- Slope gradients;
- Noteworthy geological conditions such as areas of under-mining or dolomitic areas with potential subsidence problems;
- Soil conditions particularly indicate those areas susceptible to erosion or with poor stability; and shade areas where these factors constrain and/or prevent development due to excessive financial implications or because of potential damage to the environment.

To avoid duplication, a full section is dedicated to the above in later parts of the document under sub heading Environmental Analysis. For the purpose of this section only the following spatial form giving elements are provided.

Spatial Form giving Elements

The Major form giving elements are listed hereunder as follows:

- The hierarchy of settlements with specific reference to Growth Points & Population Concentration Points;
- The Soutpansberg Mountain range/escarpment;
- Major areas of environmental sensitivity and nature conservation areas;
- Trans-Limpopo Corridor, i.e. the N1 route;
- Provincial higher order routes, i.e. R523; R522; R524 & R578;
- Areas with agricultural potential to west of the study area and north of the Soutpansberg;
- Areas where subsistence and small scale farming occurs, which overlaps with Traditional Authority areas;

- Areas under control of Traditional Authorities and overlapping areas where substantial number and concentration of land claims have been lodged;
- Areas with mining potential north of the Soutpansberg.

Spatial Challenges and Opportunities

The purpose of this section is to give an overall view of the spatial challenges as well as opportunities that exist within the municipality. The prevailing spatial challenges and opportunities are listed hereunder as follows:

Spatial Challenges	Spatial Opportunities
• Non-transfer of R293 townships, these townships are still largely controlled by the province.	• The municipal area has a well developed road and rail network. The road network includes links to the N1 running north-south through the area and the Trans-Limpopo
• Lack of integrated human settlements development in town.	corridor
• The demarcation of sites by traditional authorities creates service backlogs.	• The municipality owns substantial amount of land for residential development.
 Tribal land has a significant impact on development. Ownership is restricted and controlled outside the normal land 	• There is also a land use management scheme in operation within the town including a densification policy.
ownership arrangements.	• There are areas for urban development.
• The development and growth of the urban core is limited because of ongoing land claims.	• Biodiversity protection areas such as the Soutpansberg biosphere.
• The land restitution process restricts investment and the development of land.	 Farming areas, namely, Commercial farming areas; and small scale or subsistence farming areas. Areas with mineral potential.

Spatial Development Framework

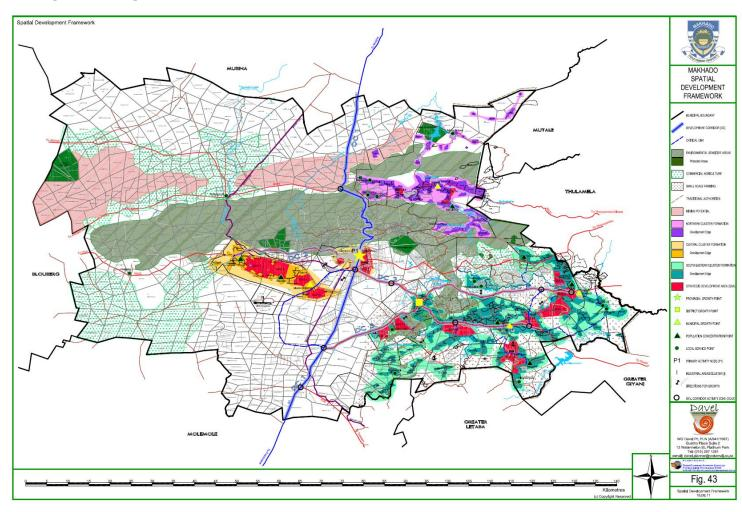


Figure 7: Spatial Development Framework Source: Makhado SDF, 2011

SECTION 7: ENVIRONMENTAL AND SOCIAL ANALYSIS

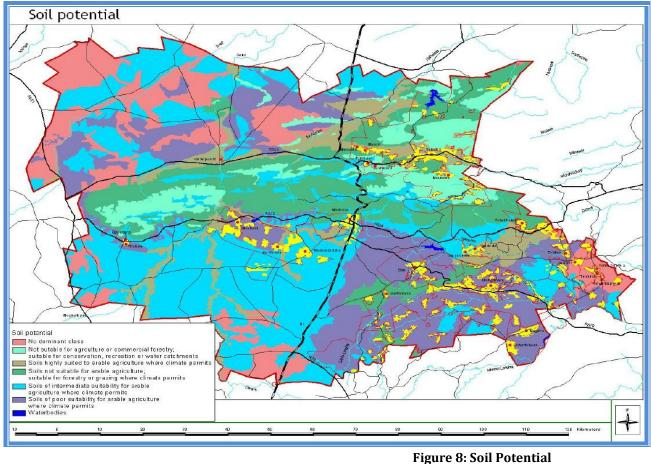
7.1 .ENVIRONMENTAL ANALYSIS


Geology & soils

The general geomorphology of the land in the Municipal area is shown in the figurehereunder. In respect of the geomorphology landscape, 13,61% of the total areas is known as Lowveld, 8,4% as the Great Escarpment, 17,24% as Soutpansberg, 34% as the Limpopo Flats, and 26,02% as the Polokwane Plains. The general soil description is also provided in Figure hereunder. With regard to soils, it is subsequently important to consider the soil potential of land as indicated hereunder since this is the final indicator of suitability of the geology and soil composition to undertake activities such as agriculture on the land. The soil potential as reflected in Figure 9 is further set out in the table below.

Soil Potential	%
No dominant class 13.10%	13,10%
Not suitable for agriculture or commercial forestry; suitable for conservation, recreation or water catchments.	7,85%
Soils not suitable for arable agriculture; suitable for forestry or grazing where climate permits.	16,05%
Soils of poor suitability for arable agriculture where climate permits.	23.12%
Soils of intermediate suitability for arable agriculture where climate permits.	31.22%
Soils highly suited to arable agriculture where climate permits	8.54%
Water bodies	0.13%
Total	100%
Table 12: Soil Potential	

Makhado SDF, 2011





In general, the soils suitable to support agriculture where climate permits are restricted to less than 40% of the total land area and furthermore restricted to the western and central parts of the study area. From a planning point of view it should be noted that those areas are fortunately also the less populated and urbanized.

Climate & rainfall

The climate for the municipal area ranges between 18 degrees Celsius in the mountainous areas to 28 degrees Celsius in the rest of the area, with an average of 25, 5 degrees Celsius. Maximum temperatures occur during the month of January while the minimum temperatures occur in July. The main period for rainfall is January to February with an annual rainfall of 450mm in the low-lying plains to 2300mm in the Soutpansberg. The general average rainfall for the Municipal area ranges between 450mm to 800mm. The areas north of the Soutpansberg have less rainfall than the lower western foothills and central and eastern high lying areas of the mountain itself. In conclusion, higher rainfall occurs on the higher lying areas of the Soutpansberg and foothills of the mountain.

Topography and slopes

The topography of the area is shown in Figure 10 hereunder and this shows that large areas of the municipal area is characterised by a mountainous makeup. It should also be noted that although settlements are mostly located on slopes less than 9% (1:10), many of the urbanized areas (settlements) are located between the mountainous areas with slopesbetween 9%-25%, in other words slopes between 1:10 to 1:4.

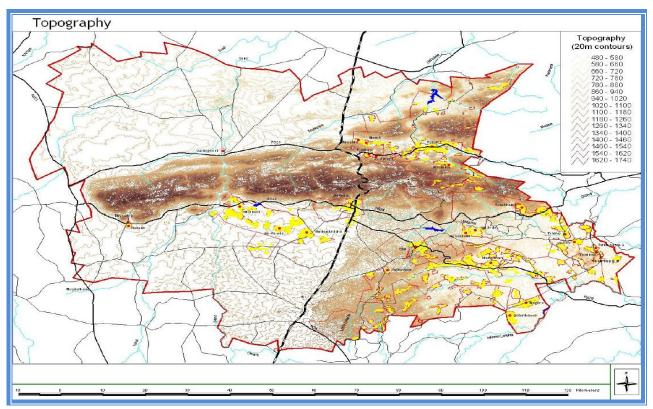


Figure 9: Topography and Slopes Source: Makhado SDF, 2011

Hydrology

The river systems and dams are indicated in Figure 11 hereunder. These systems form part of the two major systems or catchment areas, namely the Limpopo and Olifants primary catchment areas respectively comprising 85,65% and 14,35%. The major river systems in these catchment areas include the Sand and Hout river system, the Luvuvhu river system, the Little Letaba river and Nzhelele river system.

It is more important for purposes of forward planning to focus on the protection status of the water source - rivers. As mentioned above, Figure 2.7.4 shows rivers that are regarded as "critically endangered", "endangered", "not threatened" and "vulnerable". The following rivers are regarded as either endangered or critical endangered and even vulnerable, namely: Dorinspruit, Sand (upper parts), Hout, Little Letaba, Soeketse, Middel Letaba, Luvuvhu (lower parts), Latonyanda, Mutshedzi, Tshiluvhadi, Dzindi, Mutshundudi, Mutamba, Nzhelele and Nwanedzi Rivers.

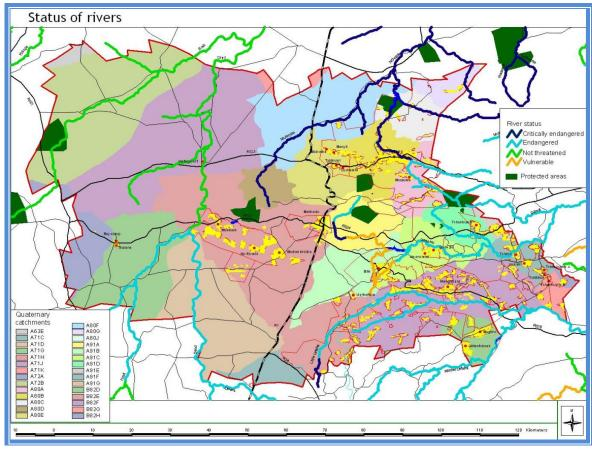


Figure 10: Status of Rivers Source: Makhado SDF, 2011

Biodiversity & vegetation

Large areas in the Municipal are lie vacant and are largely covered by natural bushveld. Subsistence farming on the other hand occurs in areas where rural villages and traditional authorities occur, to the southeast of the study area, whilst cultivated land occurs in the western part of the study area south of the Soutpansberg. The protection level of these vegetation types as set out above, are indicated in the following table.

-		
Veld type	Protection level	% of total
Limpopo Sweet Bushveld	Hardly protected	28.26%
Makhado Sweet Bushveld	Hardly protected	25.10%
Limpopo Ridge Bushveld	Moderately protected	0.38%
Soutpansberg Summit Sourveld	Moderately protected	0.14%
Granite Lowveld Bushveld	Moderately protected	6.46%
Subtropical Salt Pans	Moderately protected	0.00%
Gravelotte Rocky Bushveld	Not protected	0.10%
Tzaneen Sour Lowveld	Poorly protected	8.31%
Musina Mopane Bushveld	Poorly protected	21.68%
Northern Mistbelt Forest	Poorly protected	0.18%
Soutpansberg Mountain Bushveld	Poorly protected	9.39%
TOTAL:		100.00%

Source Makhado SDF, 2011

There are also other isolated spots north of the mountain, which are used for cultivated farming purposes. Forestry or plantations occur in the mountainous Soutpansberg. The character of veld types are described in figure 12 hereunder as well as the Fauna and Flora occurrence as indicated in Figure 13.

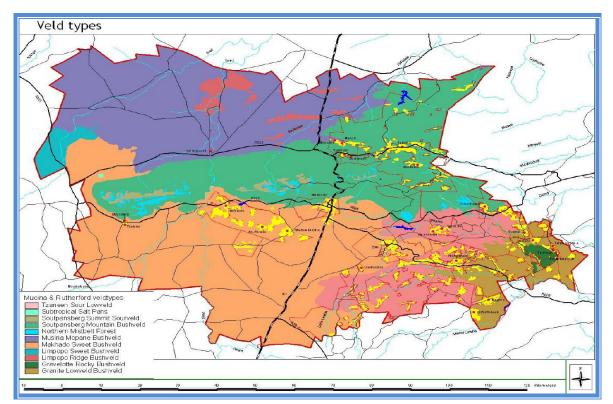


Figure 11: Veldt Types Source: Makhado SDF, 2011

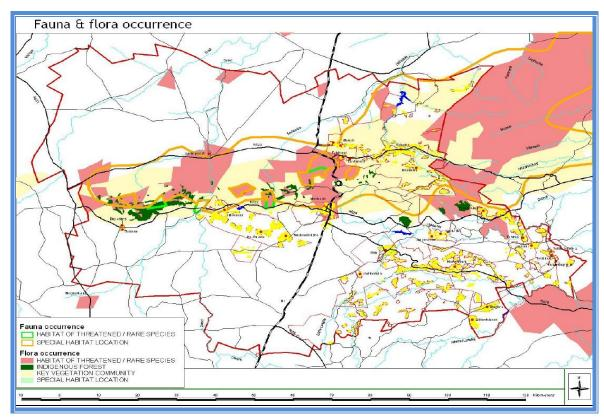


Figure 12: Fauna and Flora Occurence Source: Makhado SDF, 2011

Conservation and heritage

The table below provides a break-down of areas covered in reserves and conservation areas.

Reserve name	NSBA Category	Area (in ha)
Happy Rest Nature	Ī	
Reserve	Nature Reserve	2714.112
Langjan Nature Reserve	Nature Reserve	4796.514
Nzhelele Nature Reserve	Nature Reserve	1400.000
No Name 23	Conservation Area	76.239
No Name 22	Conservation Area	87.405
No Name 21	Conservation Area	95.557
No Name 19	Conservation Area	2164.718
No Name 18	Conservation Area	67.351
Total		11401.896
Studholme Nature Reserve	Conservation Area	
Entabeni Nature Reserve	Conservation Area]

Source: Makahado SDF

The purpose of this analysis is to evaluate and determine the development status of the municipality and to provide basic facts and figures related to the current situation, trends and dynamics with regard to infrastructure and basic service delivery

7.2 SOCIAL ANALYSIS

Health and Social Development

Makhado Municipality is served with health care facilities such as clinics and visiting points. The following health facilities are provided within the Municipality:

- 3 Hospitals (Siloam. Elim and Louis Trichardt Memorial Hospital)
- 1 Private hospital
- 44 Clinics
- 7 Mobile Clinics
- 4 Health Centre

- 3 Places of Safety
- 1 Malaria Camp

Medical facilities are inadequate considering the size of the local population. Facilities in the urban areas are better equipped than in the rural areas. Both primary and secondary health care facilities are problematic in certain areas due to limited resources, which render it difficult to ensure that all the communities are provided with the minimum acceptable levels of health services. Most of the clinics do not provide a 24-hour service due to lack of staff and resources.

Rendering an efficient service is hampered by a shortage of staff and finances. Health centers are mostly served by one registered nurse. Most villages are too small to provide inhabitants with important health facilities. All clinics and health centers are provided with water and sanitation. The traditional healers source most of their herbs and medicinal plants from the immediate environment; although some have to be imported from elsewhere. The Kruger National Park has reached an agreement with some of the traditional healers to collect their medicinal plants from the Park.

Education

Schools

According to the Department of Education, a school should be situated within a radius of 5km from the community it serves, therefore the total walking distance to and from school may not exceed 10 km. Learners who reside outside the determined feeder zone may be provided with either transport or hostel accommodation on a progressively phased and pro-poor basis. The total minimum size for a school site, including sporting fields, is as follows:

- A total of 2.8ha for a primary school.
- A total of 4.8ha for a secondary school.

Schools are classified into primary (offer Grades R to 7) and secondary (offers Grade 8 to 12).

Primary schools are classified into:	Secondary schools are classified into
 Small primary schools, with a minimum capacity of 135 learners and up to one class per grade; Medium primary schools, with a minimum capacity of 311 learners and up to two classes per grade; and Large primary schools, with a minimum capacity of 621 learners and up to three classes per grade. Mega Primary Schools with a minimum of 931 learners. 	 Small secondary schools with a minimum capacity of 200 learners and with up to two classes per grade; Medium secondary schools with a minimum capacity of 401 learners and with up to three classes per grade; Large secondary schools, with a minimum capacity of 601 learners and with up to five classes per grade; Mega secondary schools with a minimum of 1 001 learners.

	6

It must be noted that there is a shortage of special focus schools within the municipality. There is currently the Rivhoni School for the blind and Tshilwavhusiku Razwimisani Special School. The Majority of the schools also do not meet the required norms and standards as contained in Guidelines for Planning Educational Infrastructure. Makhado has the following number of schools in its area of jurisdiction.

Sec. Schools	Prim. Schools	Com. Schools	Special Needs Schools
114 Schools	251 Schools	23 Schools	3 Schools
65 610 Learners	90 241 Learners	9 481 Learners	Unspecified Learners

Table 13: Number of Educational facilities and learner enrolmentSource Department of Education, 2012

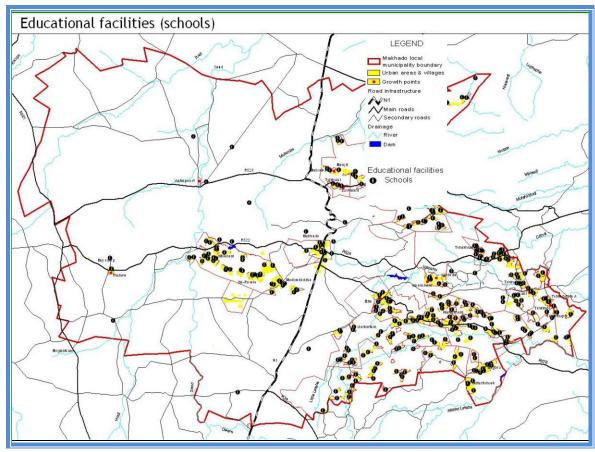


Figure 13: Educational Facilities Source: Makhado SDF, 2011

Highest Levels of Education

Educational levels are an important indicator of the quality of the work force the local labour market is able to attract. The educational levels hereunder reflect the status of the educational levels of the population as of when the census was conducted and does not take into account the actual completion of studies after the census.

Education Levels	Male	Female	Total
No schooling	15 813	39 293	55 106
Some primary	63 338	62 453	125 792
Completed primary	12 542	13 392	25 934
Some secondary	68 779	81 625	150 405
Grade 12/Std 10	27 495	35 401	62 896
Higher	11 296	13 704	25 000
Other	-	-	-
Unspecified	308	334	642
Not applicable	37 223	33 034	70 257
Total	236 795	279 236	516 031

Table 14: Highest Levels of Education by Gender and Population GroupSource: Stats SA 2011 National Census, www.statsa.co.za

Library Services

Library services play an important role in contributing to the learning and skills development initiatives for the development of the residents of the municipality.

In this regard, library and information services have identified the following medium to long-term outcomes:

- Library resources and services which include the provision of relevant information, lending and reference services, collection and development management as well as electronic information services.
- Provision of literacy programmes (ready to read)
- Educational support services.

Library and information services also offer satellite library services to those communities with no access to library services. The aim of the service is to increase & promote access to reading and learning. While the emphasis is on the elderly and youth, this is not exclusive & other social groups such as prison inmates are also served.

Makhado Municipality has fourteen established library and (10) satellite libraries services and infrastructure, namely:

- The Old age home satellite library
- Air force base satellite library
- Kutama- Sinthumule satellite library
- LTT prison satellite library
- Kids academy
- Emmanual school
- Kutama secondary school
- ST Scholastic primary school
- Maluta secondary school
- Masungulo Primary School

There are outreach programmes that are conducted by the library and information services sections within the municipality with the aim of developing a culture of reading. The programmes are also aimed at addressing the challenge of illiteracy within the communities for a better standard of living in modern society.

Sports, Arts and Culture

The aim of this section is to provide an overview of the current situation with regard to sports (including recreation), arts and culture within the municipality. Makhado Municipality assist sports federations in running their activities. The Municipality sponsors clubs and individuals participating in competitive sports such as the annual Kremetart Cycling, Hanglip 54 Golf Tournament and the Mountain race.

Art and cultural activities are also supported by the municipality, in that the municipality has in the past years assist with the establishment and coordination of the Arts and Culture forum. The municipality has also assisted with the establishment of committees responsible for Indigenous Games, and supports activities from ward to international participation levels.

Sport and Recreation Facilities

Louis Trichardt town has several sports facilities to serve the immediate needs of the local community. There are no formal sport and recreational facilities in the rural areas. Soccer is the most popular sport and it is typically played on bare (dusty) fields. The parks in Louis Trichardt town are well maintained and tourists mostly make use of the Caravan Park adjacent the Information center along the N1 bypass.

The following is a list of Sporting facilities found throughout the municipal area.

SPORTS FACILITIES	TOTAL	LOCATION	
Number of Soccer fields	7	Louis Trichardt town, Eltivilas, Rabali and Vhuilafuri	
Number of Arts Centre	1	Louis Trichardt town	
Number of Tennis courts	3	Louis Trichardt	
Number of Soccer grounds	265	Various villages	
Multipurpose centres	4	Dzanani,Makhado ,Musekwa and Waterval tonwship	
Golf fields	1	Louis Trichardt town	
Swimming pool	2	Louis Trichardt town and Eltivilas	
Cricket	1	Louis Trichardt	
Rugby	1	Louis Trichardt town	
Volley ball	1	Louis Trichardt town	
Basketball	1	Louis Trichardt town	
Bowls	1	Louis Trichardt town	
Squash	1	Louis Trichardt town	
Wrestling hall	1	Louis Trichardt town	

Table 15: Sports facilities

CHALLENGES

- Vandalism of Sports and recreational facilities
- Lack of Sports and recreational development Plan
- No easy access to leased municipal sports and recreational facilities
- Transformation and restructuring of sports and recreational Clubs.

Safety and Security

The figure below is depiction of the crime statistics per police station in the Municipality from April 2010- March 2011. The most reported crimes were contact crimes (assault) and shoplifting, followed by other serious crimes such as commercial crime. The third most reported crimes were property related crime such as burglary, stock theft, etc. There are several police stations and satellite stations in the study area. The police station with the most reported crimes is Makhado (1736), followed by Waterval (1235), Levubu (1200), Tshilwavhusiku (781), Tshitale (525) and Mara (262).

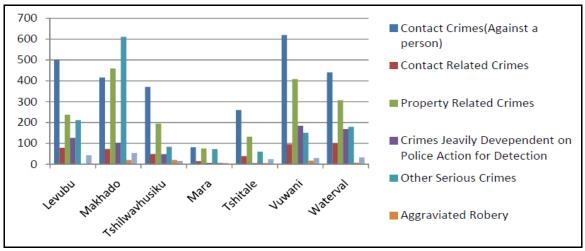


Figure 14: Crime Statistics within the Municipality <u>Source: VDM IDP, 2012</u>

Integrated and sustainable Human settlement Analysis

Housing provision

The Constitution of the Republic of South Africa under the bill of rights states that everyone has the right to adequate housing and that the state must take reasonable legislative measures within its available resources to achieve the progressive realisation of this right. In Makhado about 16 413 people stay in

houses that are below the required RDP standard and the current housing allocations are insufficient to meet the set targets. Private land ownership is also very difficult to obtain particularly in the rural communities where there is no real housing market.

The majority of the population resides in the rural areas or in informal settlements. In general, people are informed about the housing schemes and policy through their traditional authorities, ward committees and ward councillors. Both the RDP standard housing and the Peoples Housing Process (PHP) policies are being used. For the purpose of the RDP housing scheme approach, the Department of Co-operative Governance, Human Settlements and Traditional Affairs appoints developers to build houses for beneficiaries who meet the set requirements. For the PHP approach the Department transfers funds to the municipality and the municipality facilitates the process by appointing local builders from the communities to build the houses working in collaboration with the recipients or beneficiaries.

SECTION 8: STATUS QUO ASSESSMENT

8.1: Basic service delivery and infrastructure development analysis

Water Connections

Vhembe District municipality is the water service authority and service provider(WSA and WSP). The following table reflects piped water services by group of households within Makhado Municipality. The table also shows that a total number of **33 635** households (backlog) are below the required water provision distance of less than 200m from the dwelling as per the required standards.

Water Connection Type	Households
Piped (tap) water inside dwelling/institution	21 119
Piped (tap) water inside yard	37 511
Piped (tap) water on community stand: distance less than 200m from	35 623
dwelling/institution	
Piped (tap) water on community stand: distance between 200m and	12 805
500m from dwelling/institution	
Piped (tap) water on community stand: distance between 500m and	6 710
1000m (1km) from dwelling /institution	
Piped (tap) water on community stand: distance greater than 1000m	3 452
(1km) from dwelling/institution	
No access to piped (tap) water	17 668

Table 16: Municipality, piped water by group of head of the householdSource: Stats SA 2011 National Census, www.statsa.co.za

The following table reflects the water service backlogs within the Municipality as of 2011.

Type of service needed	Makhado Municipality	
Areas bellow RDP standard due to Extension	134 355	
needs		

Areas bellow RDP standard due to upgrade	25 351
requirements	
Areas bellow RDP standard due to operations and Maintenance	82 839
Areas bellow RDP standard due to refurbishments	25 351
Areas below RDP standard due to lack of infrastructure	38 029
Total	305 025

Table 17: Water Service Backlogs

Source: Vhembe District Municipality IDP 2012-2017

Water Quality

Green drop

Performance Area Systems	Nzhelele ^d	Elim ^d	Kutama ^d	Makhado ^d
Water Safety Planning (35%)	29	52	28	57
Treatment Process Management (1	0%) 25	30	18	75
DWQ Compliance (30%)	34	50	50	89
Management, Accountability (10%)	66	50	50	35
Asset Management (15%)	28	34	49	53
Bonus Scores	10.5	7.5	7.5	5.19
Penalties	0	0	0	0
	44.08% (个)	53.79% (个)	46.40% (个)	70.59% (个)
Blue Drop Score (2012)	-			
2011 Score	0.1218	0.2973	0.2103	0.4466
2010 Score	0.415	0.325	Not assessed	0.5413
System Design Capacity (Ml/d)	5	No information	No information	10.36
Operational Capacity (% ito Design) 100	No information	No information	101.35
Population Served	500 000	70 000	120 000	50 000
Average daily Consumption (l/p/d)	10	114.29	125	210
Microbiological Compliance (%)	0.884	0.94	0.961	>99.9%
Chemical Compliance (%)	>99.9%	>99.9%	>99.9%	>99.9%

Source: Department of Water Affairs

Green Drop Determinants

	Tshifulanani	Vleifontein	Vuwani	Waterval
Technology	Aerated lagoons/	Aerated	Aerated	Activated

	Tshifulanani	Vleifontein	Vuwani	Waterval
	Oxidation ponds	lagoons/ Oxidation ponds	lagoons/ Oxidation ponds	sludge and extended aeration
				Aerobic digestion
Design Capacity (Ml/d)	NI	NI	NI	2.5
Operational % i.t.o. Design Capacity	NI	NI	NI	6
lviii) Microbiological Compliance	NM	NM	NM	NM
lix) Chemical Compliance	NM	NM	NM	NM
lx) Physical Compliance	NM	NM	NM	NM
Annual Average Effluent Quality Compliance	NM	NM	NM	NM
Wastewater Risk Rating (%CRR/CRRmax)	94.1% (↓)	94.1% (↓)	94.1% (↓)	82.4% (↓)
Highest Risk Area	No monitoring	No monitoring	No monitoring	Exceedance of design capacity, no effluent monitoring
Risk Abatement Process	Draft W ₂ RAP	Draft W ₂ RAP	Draft W ₂ RAP	Draft W ₂ RAP
Capital & Refurbishment expenditure in 2010/2011	R 0	R1 million	R 1.9 million	R 1.2 million
Description of Projects' Expenditure	N/A	Refurbishment of ponds, fencing removing of vegetation, replacement of collapsed	Refurbishment of ponds, fencing, removing of vegetation, replacement of collapsed walls,	Refurbishme nt of maturation ponds, Removal of sludge.

	Tshifulanani	Vleifontein	Vuwani	Waterval
		walls, installation of chlorination tanks, removal of sludge.	installation of chlorination tanks, removal of sludge.	
Wastewater Risk Abatement planning	CRR-based W2RAP is in place, although its potential is limited by the lack of information pertaining to the plant			
Additional Notes	Green Drop Improvement Plan (GDIP) in place – well compiled to present practical tasks, responsible persons and timeframes with intention to improve the Green Drop 2012/13 score			

Source: Department of Water Affairs

Sanitation

Vhembe District Municipality is the sanitation authority and Makhado Municipality is the service provider. Makhado Municipality has four sewage treatment plants in the following areas:

- Watervaal
- Elim
- Louis Trichardt
- Dzanani

The following table reflects the type of the sanitation facility provided within the Municipality per household. The table also reflects that there are **86 036 (backlog)** households below the required standards within the Municipality.

Type of Toilet Facility	Household
None	8 986
Flush toilet (connected to sewerage system)	16 284
Flush toilet (with septic tank)	2 233
Chemical toilet	1 036
Pit toilet with ventilation (VIP)	29 300
Pit toilet without ventilation	75 073
Bucket toilet	-
Other	1 229

Table 18: Toilet facilities by head of household

Source: Stats SA 2011 National Census, www.statsa.co.za

Electricity Provision

About 6756 households are without electricity and the municipality has a Free Basic Electricity policy targeted at poor households. Free 50 Kilowatts units of electricity are given to the indigent households on a monthly basis. An indigent register of households earning less than R1 880 per month and/or are unemployed is kept and updated annually. About 28 212 indigent households in both Eskom and the Municipal licensed areas are receiving free basic electricity. It must also be noted that the Municipality had not reach the 2014 National Electrification target given its MTEF allocation.

Energy Supply

The following table reflects the energy used for heating per household within the Municipality.

Type of Energy Source	Households
Electricity	53 249
Gas	1 072
Paraffin	1 336
Wood	64 246
Coal	122
Animal dung	99
Solar	128
Other	3
None	14 634

Table 19: Energy or fuel for heating by head of the household Source<u>: Stats SA 2011 National Census, www.statsa.co.za</u>

Free Basic Services

Service	Households
Receiving Free basic Water	129 224
Receiving Free basic Electricity	6041

Figure 15: Number of households receiving free basic services Source Vhembe District Municipality IDP

Roads and Storm Water

The internal street networks in the rural areas are predominantly gravel and un-tarred and are therefore generally problematic, particularly during rain seasons. Those in town and the surrounding townships are generally tarred and provided with storm water drainage systems.

Most of the roads linking the villages are gravelled and lack proper maintenance and cannot be used in very wet conditions. In general, the roads in Makhado Municipal area are in a bad condition and require upgrading from gravel to tar.

The total road and storm water management system backlog is estimated at approximately (4400km). The Municipality is currently upgrading some of the roads from gravel to tar. It is also important to indicate that the Roads Agency Limpopo is responsible for provincial and district roads whereas, the Municipality is responsible for local roads.

Public Transport

The National Land Transport Transition Act, 22 Of 2000, section 18 (1), (2) & (3) stipulates that Land Transport planning must be integrated with land development process and must be carried out so as to cover both public and private transport and all modes of land transport relevant in the area concerned and must focus on the most effective and economic way of moving from one point to another in the system. Transport plans must be developed to enhance effective functioning of cities, towns and rural areas through Integrated Transport Planning of transport infrastructure and facilities, transport operation including freight movement, bulk services and public transport services.

National land transport act requires municipalities to develop their ITPs which comply with the minimum requirements as set out in the: "Minimum requirements for preparation of Integrated Transport Plans" published 30 November 2007. Transport vision is an integrated safe, reliable, efficient, affordable and sustainable multimodal transport system and adequate infrastructure.

The SA transportation system is inadequate to meet the basic needs for accessibility to work, health care, schools, shops, etc. and for many developing rural and urban areas. In order to meet these basic needs for accessibility, the transport services offered must be affordable for the user. The transport

system must aims to minimise the constraints on the mobility of passengers and goods, maximising speed and service, while allowing customers a choice of transport mode or combination of transport modes where it is economically and financially viable to offer a choice of modes. This demands a flexible transport system and transport planning process that can respond to customer requirements, while providing online information to the user to allow choices to be made

Public transport within the Municipality is characterised by mini-bus taxis and buses which ferriespassengers to work, schools, etc. There are a number of formal and informal bus and taxi ranks and11 formal taxi ranks of which some are located in Makhado town and Elim. The major public transportcorridors in Makhado are depicted in the table below.

Major Public Transport Corridor Routes in Makhado Area

ROUTE CODE	CORRIDOR ROUTE
Louis Trichardt to Nzhelele	Along the N1 North from Louis Trichardt and turn right along
	Road R523 to Nzhelele
Louis Trichardt to Elim	Along the N1 South from Makhado and turn left along Road
	R578 to Elim
Louis Trichardt to Midoroni	Along Road R522 south west from Makhado to
	Midoroni/Maebane
Elim to Giyani	Along Road R578
Thohoyandou to Tshakhuma	Along Road R524
Thohoyandou to Nzhelele	Along Road R523
Bungeni to Giyani	Along Road R578

Figure 16: Major Public Transport Routes in Makhado Source: VDM IDP, 2012

Bus and Taxi ranks per local municipality

Formal Ranks	Makhado
Bus	02
Taxi	03

Source: VDM IDP, 2012

Waste Management

Louis Trichardt town, the Air force base and the surrounding townships (5 R293 towns) have a proper waste management system in place, with sufficient capacity for the short to medium term. The lack of adequate waste disposal facilities contributes to the illegal disposal of waste by burning and this consequently affects the air quality (pollution). The Municipality has one waste transfer stations and a landfill site in the following areas:

- Louis Trichardt Town (Landfill)
- Dzanani Waste Transfer Station

It is furthermore important to note that the municipality is responsible for operating and maintaining the waste management service dealing with solid waste collection, storage and management particularly at household and business level. The Provincial Department of Economic Development and Tourism is responsible for the licensing, operation and maintenance of those waste management systems that treat and dispose medical waste.

The rural areas are serviced with a rudimentary system for waste collection. There is only one permitted landfill site within the municipality which is currently full to capacity. The process of establishing a new landfill site is underway and there are also plans in the pipeline to develop waste drop off terminals in villages. The table hereunder gives the number of households either receiving in one form or another or not receiving the service at all. The total refuse removal backlog is estimated at 121 283 (Census 2011 information).

Refuse Removal Services	Number of Households
Removed by local authority/private company at least once a week	12787
Removed by local authority/private company less often	820
Communal refuse dump	1655
Own refuse dump	105702
No rubbish disposal	12552
Other	1374

0

Table 20: Refuse Removal Services per Households Source: Stats SA Cencus Services per Households

8.2: Public participation and good governance

Governance structures and systems such as the Internal Audit Unit, the Audit committee and the Municipal Public Accounts Committee are functional in Makhado Municipality. The following points provide a brief overview of the functions of these structures.

Internal Audit Unit

Internal Audit is an independent unit of the Makhado Municipality, and is a significant contributor to governance within the organisation. Its establishment is a requirement of the Municipal Finance Management Act (Act 56 of 2003), and it is largely directed by the standards for professional practice in internal auditing of the international Institute of Internal Auditors.

The Unit is mandated, through its charter, to provide independent, objective assurance and consulting services geared towards adding value and improving the Municipality's operations. It assists the organisation to accomplish its objectives through a systematic, disciplined approach to evaluate and improve the effectiveness of risk management, control and governance processes. Internal Audit plans, which are aligned with Municipal strategies and most pertinent risks, are supported by senior management and approved by the independent Audit Committee. It communicates audit results to the various levels of management, including Senior Management, the Municipal Manager, as well as to other assurance providers and the Audit Committee.

Audit Committee

Makhado Local Municipality has an Audit and Audit Performance Committee consisting of four members appointed in line with section 166 of the Municipal Finance Management Acts. The Audit Committee meetings are held on a quarterly basis to execute the functions as stipulated in the MFMA and the Audit Committee Charter. The Audit Committee has been functional since its establishment.

BIDS COMMITTEES

There are three bid committees to implement municipal supply chain policy: Bid specification, Evaluation and Adjudication committees.

Municipal Public Accounts Committee

The council has appointed an oversight committee (Municipal Public Accounts Committee) to interrogate the annual report and to provide an oversight function.

Communication & Public Participation

The Municipality has developed a communication strategy to deepen democracy, assist the municipality in fulfilling its obligations, constitutional and legal mandates. The strategy among others seeks to educate and create awareness, promote and popularize policies (new and old), mobilize for action and reassurance, change attitudes towards involvement in issues of governance, change negative perceptions on local government and its ability to deliver services and saw confidence in all spheres of government.

Ward Committess and Community Development Workers

There are 38 established ward committees and community development workers in each ward.

Traditional Councils

The general participation by the community and in particular the traditional councils are improving. The traditional councils have had very limited exposure to the issues of governance and other related management processes. Traditional councils also form part of the municipal council.

Performance Management

Performance management within the municipality is in twofold, organisational performance management is under the office of the Municipal Manager while individual Performance Management is not yet implemented under the Department of Corporate Support and Shared Services. Makhado Local Municipality currently has one system presently in operation.

Each senior manager is assigned a department to head as per their employment contract and in each instance, a full set of KPA, KPIs, and Targets with measurable outcomes are developed and approved by Council for execution. Annual, Performance, Mid-year and Quarterly reports on the progress of execution are presented to council at scheduled council meetings. Performance Assessments of all individual employees within the municipality should be conducted on quarterly basis and reports thereof submitted to council.

The Section 56 managers have signed employment contracts and Performance Agreements are reviewed and signed annually within 30 days after the start of every financial year.

The provisions of the Performance Management Policy, 2012 are aligned to the IDP which is reviewed annually. Projects listed as per the Key Performance Indicators for each section 56 Manager and other managers are derived from the strategic objectives and developmental strategies as contained in the IDP.

Institutional Strengths and Weaknesses

The purpose of this section is to give an overall view of the institutional strengths and weaknesses that exist within the municipality. The strengths and weaknesses are listed hereunder as follows:

In addition to the aforementioned, it is also important to note that the Municipality has insufficient office space and the necessary working tools to support the functions of the existing personnel base. There is also few technical experts and manpower to perform the required technical work and functions efficiently and effectively.

Audit Opinion

The following table reflects the Auditors General opinion for the past four financial years.

2018/19	2019/20	2020/21	2021/22
Qualified	Unqualified	Unqualified	Unqualified

8.3: Municipal transformation and organisational development analysis

The purpose of this analysis is to ensure that existing institutional strengths and weaknesses are identified and taken into consideration when development strategies, projects and programmes are considered. It also serves the purpose of addressing the institutional problems of the municipality.

Organisational Structure

The municipality Organisanational structure for 2022/23 financial year is being reviewed.

Institutional Capacity

The Municipality's administrative branch has six (5) senior management positions in its organisational structure. These positions are in accordance with section 56 management positions in the Municipal Systems Act, 32 of 2000 and are referred to as Director Positions in the Municipality.

Source: Makhado Department of Corporate Services

POSITION	STATUS
Municipal Manager	Filled
Chief Financial Officer	Vacant
Director Community Services	Filled
Director Corporate Support and Shared Service	Filled
Director Development Planning	filled
Director Technical Service	Filled
Total number of senior manager post including Municipal Manager	5
Total number of senior managers who signed employment contract	5

 Table 21: Existing Management Capacities

	Makhado Department o	f Corporate Services			
Depts/Regional of Offices	Total No of Filled Posts (Employees)	Total No of Vacant Posts	Grand Total of Posts (Filled and Vacant	Total No of Male	Total No of Female
Office of the Mayor & Special Programmes	8	4	12	4	4
Office of the Speaker	7	4	11	5	2
Office of the Chief Whip	1	0	1	1	0
Office of the Municipal Manager (Events & Legal Services included)	<mark>12</mark>	4	<mark>16</mark>	8	<mark>4</mark>
Total	28	12	40	18	10
DEPARTEMNT OF CORPORATE SERVICES					
Human Resource	17	13	30	9	8
Records Management & Auxiliary Services	28	5	33	11	18
ICT	5	3	8	3	2
Communication (no events)	2	4	6	2	0
Total	52	25	77	25	28 (1 Pool employee included)
DEPARTEMNT OF COMMUNITY SERVICES					· · ·
Protection Services	27	11	38	14	13
Licensing-Makhado	16	8	24	10	6
Waste Management	50	12	62	23	27
Parks and Recreation	38	8	46	19	19
Environmental Health & Library	7	0	7	6	3
Total	138	39	177	72	68 <mark>(2 Pool employees</mark> included)
BUDGET AND TREASURY					
Budget Division	6	6	12	2	4
Revenue-Division	23	16	39	12	11
Supply Chain Management Division	15	15	30	8	7
Expenditure-Division	12	4	16	7	5
Asset -Division	8	5	13	4	4
Total	64	46	110	21	10
DEPARTMENT OF DEVELOPMENT					
PLANNING					

Source: Makhado Department of Corporate Service

Depts/Regional of Offices	Total No of Filled Posts (Employees)	Total No of Vacant Posts	Grand Total of Posts (Filled and Vacant	Total No of Male	Total No of Female
IDP	3	0	3	2	1
Local Economic Development	7	1	8	5	2
Spatial Planning & Land Use Management	12	<u>11</u>	23	9	3
Human Settlement, Properties & Building Control	<mark>9</mark>	<mark>9</mark>	<mark>18</mark>	<mark>5</mark>	4
Total	31	21	52	21	10
DEPARTMENT OF TECHNICAL SERVICES					
Civil Engineering Division					
Roads and Stormwater	47	40	87	31	16
Mechanical Workshop	7	3	10	7	0
Project Management Unit	6	0	6	2	4
Water and Sanitation (District Function)	-	-	-	-	<mark>-</mark>
Total Electrical Engineering Division	60	43	103	40	20
Maintenance & Operation (1)	22	14	36	18	4
Maintenance & Operation (2)	37	21	58	32	5
Maintenance & Operation (3)	14	15	29	14	0
Electrical Infrastructure Development	3	<mark>5</mark>	<mark>8</mark>	<mark>3</mark>	<u>0</u>
Total	76	55	131	67	9
DZANANI REGIONAL OFFICE	7	2			2
Corporate Services Traffic & Licencing Services	7 14	2 6	9 20	4 9	<u> </u>
Financial Services	7	1	8	5	2
Infrastructure & Environmental Services	30	14	44	21	9
Musekwa Thusong Centre	4	14	5		<u>9</u>
Total	<mark>4</mark> 62	24	86	39	23
IUldi	02	27	00	53	23
WATERVAL REGIONAL OFFICE					
Corporate Services	8	1	9	4	4
Corporate Services	8	1	9	4	4
		1 3 1			

Depts/Regional of Offices	Total No of Filled Posts (Employees)	Total No of Vacant Posts	Grand Total of Posts (Filled and Vacant	Total No of Male	Total No of Female
Vleifontein Satelite	7	4	<mark>11</mark>	<mark>5</mark>	2
Total	<mark>55</mark>	<mark>22</mark>	<mark>77</mark>	<mark>32</mark>	<mark>23</mark>
LUVUVHU REGIONAL OFFICE					
Corporate Services	3	6	9	3	0
Traffic Services	2	4	6	0	2
Financial Services	0	5	5	0	0
Infrastructure & Environmental Services	8	38	46	4	4
Total	13	53	66	7	6
Grand Total	579	340	919	354	228 (3 Pool employees included)

Source: Makhado Department of Corporate Services

Municipal Employment and Regulatory Policies

The following table reflects a list of statutory employment and regulatory policies.

Policies	Approved	Reviewed
	YEAR	
STATUTORY EMPLOYMENT POLICY		
Employment Equity Policy		Reviewed
Disciplinary and grievance procedure	Approved 2011	
REGULATORY POLICY		

1. Recruitment Policy		Reviewed 2012
2. Internship policy		Reviewed 2012
3. Gender policy		Reviewed
4. Bereavement policy		
5. Landline Telephone policy		
6. Cell phone Policy	Approved 2012	
7. Bursary policy		Reviewed 2012
8. Dress code policy		Reviewed
9. Training and Development policy		Reviewed 2012
10. Furniture and Equipment policy		
11. Placement policy	Approved 2011	
12. Travelling and Subsistence policy	II	Reviewed 2012
13. Succession policy		Reviewed
14. Overtime policy	Approved in principle 2012	Reviewed 2012
15. Standby Allowance policy		Inline with overtime
16. Sexual Harassment policy		
17. IT Security backup policy	Approved 2012	
18. Attendance and punctuality policy		In line with employment and recruitment policy
19. Smoking policy		Reviewed
20. Records Management policy		
21. HIV/AIDS policy		
22. Pavement management policy		
22. Communication policy		
23. ICT equipment usage policy		
24.Domestic services: draft policy for ICT		
equipment usage		
25. Proposed fleet management policy		
26. Draft performance management system policy		
27. Draft immovable property (land) disposal		
policy		

28. Credit control and debt collection policy	
29. Technical services maintenance policy	
30. Policy on sale of council land	
31. Technical services transformer repair policy	
32. Career management and retention policy	
33. Language policy	
34. Disaster management policy	
35. property rates policy-budget related policy	
36. Draft subsequent event policy	
37.Essential services: Electrical distribution:	
maintenance policy and bush clearing policy	
38. Supply chain management policy	

Table 22: Municipal Employment and Regulatory PoliciesMakhado Corporate Support and Shared Services Department

STRATEGIC PERFORMANCE OVERVIEW

Performance Management Systems

A municipality's Performance Management System entails a framework that describes and represents how the municipality's cycle and processes of performance, planning, measurement, review, reporting and improvement will be conducted, organized and managed, including determining the roles of the different role – players. It is critical that political leadership, managers and staff be involved to ensure that the municipality embraces the IDP and its implementation (which is performance management in practice). Implementing the processes and systems needed to operationalise the IDP will determine the ultimate success of the municipality. The following needs to be taken into consideration when starting to implement the IDP:

- Plan for performance by clarifying objectives and outputs to be achieved;
- Clarify performance expectations by setting standards and targets for each indicator to assess and evaluate performance in practice;
- Monitor, measure, assess and evaluate performance, and
- Link strategic priorities, goals and objectives agreed in the IDP by:
- Enabling staff to understand how their job contributes to the aforementioned;
- Ensuring resources are directed and used in efficient, effective and economic ways by each person in the municipality;
- Including communities and other stakeholders; decision making, monitoring and evaluation;

• Learning from experience and using it to continuously to improve what is achieved, and maintaining transparency and accountability and promoting good governance as articulated in the Batho Pele principles.

8.4: Financial viability analysis

Revenue Sources

Billing, Collection and Cost Recovery

Makhado Municipality uses the Munsoft System for billing and has appointed a service provider for debt collection and cost recovery on rates and taxes.

MAKHADO LOCAL MUNICIPALITY GRANTS OVER MTREF AS PER DORA ALLOCATION OF 2023

FUNDING	2023/2024	2024/2025	2025/2026
INCOME			
	401 900 473,82	378 324 616,81	397 285 000,00
MIG			
	101 976 950,37	126 707 883,19	109 400 000,00
TOTAL			
	503 877 424,19	505 032 500,00	506 685 000,00

Table 23: REVENUE SOURCES

PROPOSED TARIFF INCREASES

Proposed tariff increase on other services are as follows as per MFMA 123 Circular dated 03rd March 2023

	2023/2024	2024/2025	2025/2026
SERVICE			

Electricity	20,7%	14.7%	17.7%
Property rates	5,3%	4,9%	4.7%
Other services	5.3%	4.9%	4.7%

DEPARTMENT	2023/2024	2024/2025	2025/2026
Technical Services	468 535 119,19	448 444 780,00	465 120 000,00
Community Services	9 430 000,00	19 335 220,00	16 843 442,00
Budget and Treasury	9 200 000,00	33 858 000,00	16 500 000,00
Corporate Services	11 862 305,00	2 599 000,00	3 579 000,00
Regional Office	4 850 000,00	795 500,00	4 642 558,00
TOTAL	503 877 424,19	505 032 500,00	506 685 000,00

BUDGET RELATED POLICIES

The following budget related policies and two By-laws are attached to this document for approval by Council as part of the 2023/2024 Final Estimates –

Policies

- 1. Virement Policy
- 2. Credit Control and Debt Collection Policy
- 3. Borrowing policy
- 4. Expenditure Management Policy
- 5. Funding and Reserves Policy
- 6. Budget Policy
- 7. Framework for cash flow management
- 8. Asset management policy
- 9. Subsidy for indigent household policy
- 10. Debt written off policy
- 11. Property Rates Policy
- 12. Supply Chain Management Policy
- 13. Revenue Management Policy
- 14. Travel and Subsistence Policy
- 15. Acquisition and use of Cellular phones Policy
- 16. Petty cash policy
- 17. Car allowance policy
- 18. Fleet Management policy
- 19. Tariff Policy
- 20. Customer Care Policy
- 21. Contract Management Policy
- 22. Cost Containment Policy

By-Laws

23.Makhado Credit Control and Debt Collection By-Laws 24.Property Rates By-Law

SECTION 8.6: LOCAL ECONOMIC DEVELOPMENT ANALYSIS

Local Economic Development (LED) is the process by which public, business and non-governmental sector partners work collectively to create better conditions for economic growth and employment generation. LED is based on local initiative, driven by local stakeholders and it involves identifying and using primarily local resources, ideas and skills in an integrated way to stimulate economic growth and development in the locality. The EPWP is a key Second Economy intervention. As part of AsgiSA, this programme will be expanded beyond its original targets (AsgiSA, 2006). South Africa is now embarked on a new economic growth path in a bid to create five-million jobs and reduce unemployment from 25% to 15% over the next 10 years.

Integrated Sustainable Rural Development Programme (ISRDS) is a national policy aimed at attaining socially cohesive and stable rural communities with viable institutions, sustainable economies and universal access to social amenities, able to attract and retain skilled and knowledgeable people, who are equipped to contribute to growth and development. Elements of ISRDS are rural development, sustainability, Integration and rural safety net.

The Limpopo Employment, Growth and Development Plan [LEGDP] has specific programmes that are designed to achieve structural change in critical areas of the provincial economy. It provides a framework for the provincial government, municipalities, the private sector and all organs of civil society to make hard choices in pursuit of the strategic priorities as encapsulated in the Medium Term Strategic Framework.

National Development Plan was developed and envisage an economy that serves the needs of all South Africans, rich and poor, black and white, skilled and unskilled, those with capital and those without, urban and rural, women and men. In 2030, the economy should be closed of full employment; equip people with the skills they need; ensure that ownership of production is less concentrated and more diverse (where black people and women own a significant share of productive assets); and be able to grow rapidly, providing the resources to pay for envestment in human and physical capital.

The formal economy of the Makhado Municipality can be considered as a "dual economy", as it comprises two distinct elements namely the sophisticated economy of the Louis Trichardt town and surrounding farms and the informal economies of surrounding townships and rural areas.

Louis Trichardt town provides a regional function to the surrounding areas (e.g. trade services, banking, manufacturing, storage, transport, etc), because of its size and level of sophistication. The economy is also able to generate a significant number of direct employment opportunities for the local communities. The economies of surrounding townships and rural areas comprise mostly of informal activities and largely serve the immediate consumption needs of local people.

Employment Status

In the analysis of the labour and employment situation in a region, it is necessary to focus attention on the size and spatial distribution of the labour force. Secondly, the characteristics of the labour market should be analysed. To this end, it is necessary to examine the supply of labour, which is derived from figures on the economically active population in a region. The productivity of a location is also directly related to the number of individuals who are active in the workforce. High levels of economic activity are directly related both to the productivity and competitiveness of an area. Where economic inactivity is high, this indicates a loss of productive resource available to the local business base, therefore impacting negatively on overall economic performance.

According to the IHS Global Insight database, in 2011, the Municipality had an economically active population of 118,469 which represent about 21.60% of the entire population.

In recent years, in common with the provincial and district economies, the Municipality has experienced an increase in overall employment levels. The total number of employed people is 89,881 and the total number of unemployed persons is 30,691 (25.9%). The unemployment rate in Makhado has decreased by 10.2% in recent years (from 36.1% in 2001 to 25.90% in 2011). The unemployment rate for Limpopo as a whole has also decreased by 9.30% in the same period (from 29.90% to 20.60%).

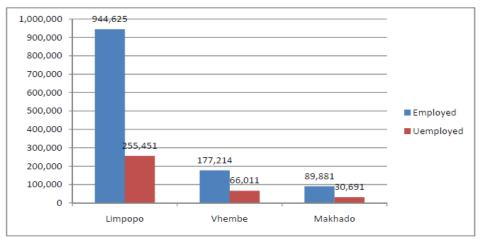


Figure 17:Employment and unemployment statistics for Limpopo,Vhembe and Makhado municipality

The following table reflects the labour force per sector within Makhado Municipality. The majority of the labor force is employed in the informal sector and about 435 534 persons are not accounted for.

Indicator	Population
In the formal sector	48389
In the informal sector	17591
Private household	12996
Do not know	1521

Not applicable	435534
Grand Total	516031
	010001

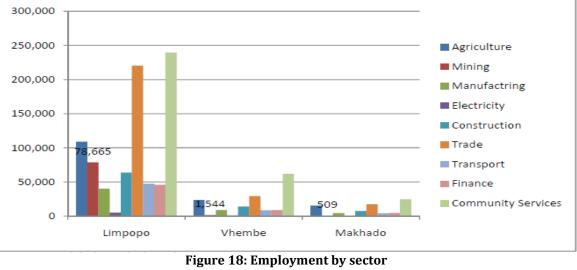
Table 24: Labour force per sector Source: Stats SA 2011 National Census, www.statsa.co.za

Labour and Employment Sectors

The main labour-absorbing sectors are the agriculture sector; community services sector; and the trade sector of the municipality. Community service and trade sectors are the predominant employers within the study area, responsible for just over 27.45% and 19.30% of the active work force respectively. Agriculture is the third largest employer absorbing around 17.40% followed by the construction sector (8.34%) and finance (5.30%).

Even though the agricultural sector is the third largest in terms of labour absorption, it has been shedding jobs since 2001 and a total of 2396 jobs were lost between 2001 and 2011. During the same period 21,262 jobs were lost in the same sector in the Province. The decline in jobs in this sector could be attributed to the trend of shifting away from employment of regular, permanent workers, and a simultaneous (though not commensurate) increase in the use of casual workers, meaning jobs of less security and consistency.

Looking at the distribution by sector, the employment data shows that job gains were mostly in the community services sector (1493) and trade (646) in 2011. Job losses were predominantly in the mining (23) and agriculture (318) sectors over the same period.

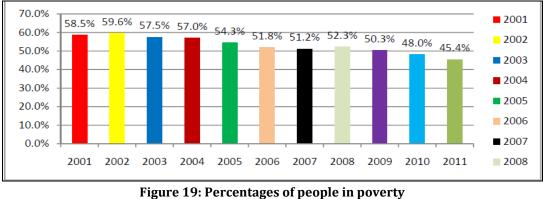


The following figure reflects the distribution of the Municipality's Employment Sector

Figure 18: Employment by sector <u>Source: Makhado LED Strategy (IHS Global Insight, 2012)</u>

Poverty, Inequality and Income

There are pockets of extreme poverty within the Municipal area. Patterns of poverty and inequality have been reinforced by economic trends that have impacted harshly on semi-skilled and unskilled workers. This includes the seasonal nature of agricultural, tourism and domestic work. The economic opportunities for the poor have been undermined by the lack of connectivity between residential areas and economic hubs (between towns), poor levels of social cohesion and gender inequality. In 2011 45.4% of the population was living in poverty. Between the years 2001 and 2011 the poverty level has declined by 13.10%. Figure 2.8.3 below shows a decline of the percentages of people in poverty.



Source: Makhado LED Strategy (HIS Global Insight, 2012)

The following table reflects the income levels of the population of Makhado and its neighbouring Municipalities.

Income Categories	Thulamela	Musina	Makhado	Grand Total
No income	260152	24323	216148	540474
R 1 - R 400	188178	10233	137604	365406
R 401 - R 800	25807	4704	20297	54085
R 801 - R 1 600	71121	12416	73172	166484
R 1 601 - R 3 200	13954	4155	15449	35421
R 3 201 - R 6 400	9697	2264	9186	22483
R 6 401 - R 12 800	11471	1983	9941	24842
R 12 801 - R 25 600	7849	1164	7335	17269
R 25 601 - R 51 200	1383	376	1556	3468
R 51 201 - R 102 400	218	110	269	631
R 102 401 - R 204 800	228	51	201	504
R 204 801 or more	191	35	197	458
Unspecified	22469	4477	19148	49164
Not applicable	5743	2067	5529	14033
Grand Total	618462	68359	516031	1294722

 Table 25: Income Categories of Makhado and its neighbouring Municipalities

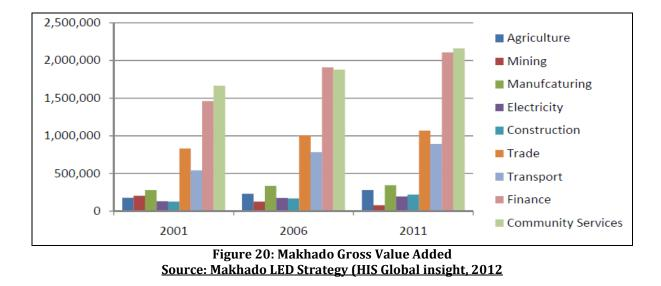
Source: Stats SA 2011 National Census, www.statsa.co.za

Economic Profile and Performance

The review of the economic data for the period between 2001 and 2011 for the Municipality provides an understanding of the growth or decline of sectors in Makhado over that 10 year period. Understanding the trends in economic growth provides valuable insight into the shape that future growth and investment in the Municipality might take. It also provides an indication of where the priorities of the Municipality should lie, especially with regards to programme development and delivery, and strategic planning.

Gross Value Added

Gross Value Added (GVA) is taken as the main indicator of productivity in a particular location. It is a measure in economics of the value of goods and services produced in an area or sector of an economy. From Figure 21 indicates that community services are the main contributor with a contribution of 30.00% and this shows that the economy is still deriving a significant income from government related services (public services). It is followed by finance (29%), trade sector (15%) and transport (13%).



Economic Growth

From the analysis in figure 22 it is clear that the Municipality has experienced some growth even though not considerable in several sectors of importance which include manufacturing and trade.

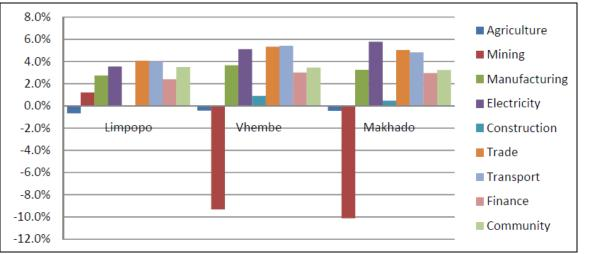


Figure 21: Average Gross Value Added Growth Source: Makhado LED Strategy (IHS Global Insight, 2012)

- Agriculture declined by -0.7% in Limpopo, by -0.4% in Vhembe and by -0.4% in Makhado.
- Mining grew by 1.2% in Limpopo; it declined by -9.3% in Vhembe and by -10.1% in Makhado.
- Manufacturing grew by 2.7% in Limpopo, by 3.7% in Vhembe and by 3.2% in Makhado.
- Electricity grew by 3.5% in Limpopo, 5.1% in Vhembe and 5.8% in Makhado.
- The trade sector grew by 4.1% in Limpopo, by 5.3% in Vhembe and by 5.0% in Makhado.
- The transport sector grew by 4.0%, by 5.4% in Vhembe and by 4.8% in Makhado.
- Finance grew by 2.4% in Limpopo, by 3.0% in Vhembe and by 3.0% in Makhado.
- Within the same period, community services grew by 3.5% in Limpopo, by 3.4% in Vhembe and by 3.2% in Makhado.
- On the other hand, construction there was no growth in Limpopo (0.0%), but in Vhembe the sector grew 0.9% and by 0.5% in Makhado.

While the economic conditions of the municipal area are well noted, the municipality has developed the Local Economic Development Strategy in order to create opportunities for local residents, assist in the alleviation of poverty, and the redistribution of resources and opportunities to the benefit of all local residents. The strategic thrusts of the LED plan are the following:

- Overcoming the constraints to economic development in Makhado.
- Creating an enabling environment for local economic development.
- SMME and entrepreneurship development.

• Support to co operatives

Sectoral Focus

Tourism

The Tourism and Marketing Strategy has been developed in order to stimulate tourism growth in Makhado and also to develop opportunities and market the tourism icons and places of attractions that are found within Makhado municipality. There is a need to stimulate community tourism structures and other stakeholders involved in tourism. There are four community tourism associations (CTAs) in the area that are involved in tourism, namely, Soutpansberg Tourism Association, Ribolla Tourism association, Tshakhuma Tourism association and Nzhelele tourism association. The tourism Associations are operating under the name of Makhado Tourism Initiatives that receives an annual subsidy for the expenditure on tourism activities from Makhado municipality. Their office is situated at the Makhado Tourism Information centre that is found on the N1 in the building that belongs to Limpopo Tourism and Parks Board.

The following are some of the key existing natural resources that need to be preserved, promoted and developed into Tourism attraction sites:

- Soutpansberg Biosphere Reserve
- Breathing stone on Tswime mountain
- Mandadzi waterfall.

Agriculture

Makhado Municipality has areas with pivot irrigation and high agricultural activity to the west of the town. This corresponds with areas identified as cultivated land. On the other hand, areas to the south-east are mainly used for small-scale farming and subsistence farming and greatly correspond with Traditional Authority areas. There are also some areas in the Soutpansberg area (Witvlagroad) as well as Levubu area, where agricultural activities occur.

In total only 8, 54% of the total land of the Municipal area, is highly suited to arable agriculture where climate permits, and 32, 2% is intermediately suitable for arable agriculture where climate permits. These areas occur in the south-western and south-eastern parts of the Municipal area. Commercial farming areas and areas with high potential agricultural land are limited to four areas, namely in the west (south of Soutpansberg), north-west (north of Soutpansberg), central (on the Soutpansberg – Witvlag) and in the south-eastern parts Levubu area).

Makhado Municipality has areas with pivot irrigation and high agricultural activity to the west of the town. This corresponds with areas identified as cultivated land. On the other hand, areas to the south-east are mainly used for small-scale farming and subsistence farming and greatly correspond with Traditional Authority areas. There are also some areas in the Soutpansberg area (Witvlagroad) as well as Levubu area, where agricultural activities occur.

In total only 8, 54% of the total land of the Municipal area, is highly suited to arable agriculture where climate permits, and 32,2% is intermediately suitable for arable agriculture where climate permits. These areas occur in the south-western and south-eastern parts of the Municipal area. Commercial farming areas and areas with high potential agricultural land are limited to four areas. In the west (south of Soutpansberg), north-west (north of Soutpansberg), central (on the Soutpansberg – Witvlag) and in the south-eastern parts Levubu area) as presented in Figure 23below.

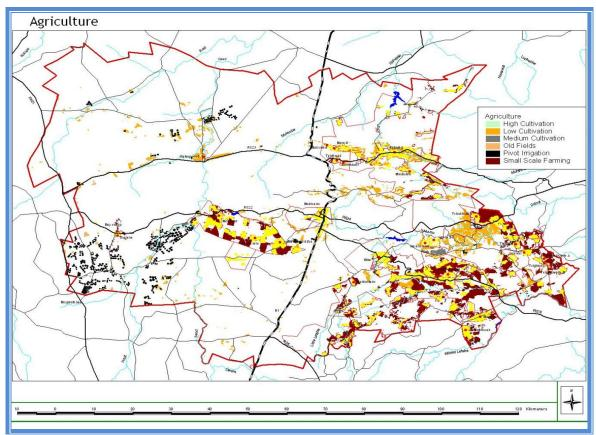


Figure 22: Agricultural potential Source: Makhado SDF, 2011

Mining

In terms of the mining potential, the Mopane coal field and Tshipise magnisite field occur within the Municipal area as more clearly visible in figure 24 hereunder. The economics of these fields are marginalised by the long distances to markets. At present, only the Pafuri coal field is exploited by the Tshikondeni Mine, which produces coking coal for ISCOR's Vanderbijlpark plant. The Magnisite field stretches fromTshipise for about 50km in an east-northeast direction. A number of occurrences are located in this field such as that on the farms Graandrik (162 MT), David (160 MT), Frampton (72 MT), etc. The field is exploited by only one operation namely the GeoCarpo Mine. The aforementioned mining areas overlap greatly with those areaswhere soils is highly suitable to arable agriculture.

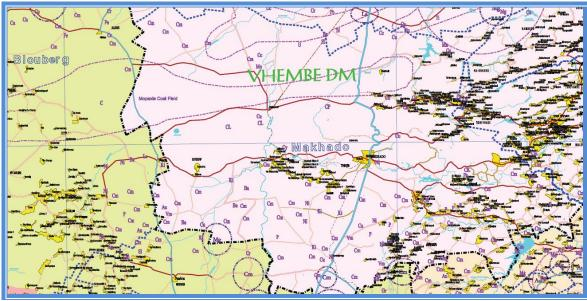


Figure 23: Mineral Potential and Mining <u>Makhado SDF, 2011</u>

Trade and Local Business

Street vendors form an important part of the informal sector and provide goods and services that are in demand. A large number of vendors can be found at the following locations:

- Alongside the OK taxi rank in Louis Trichardt town
- In and around Eltivillas
- The walkways in Louis Trichadt town
- The sidewalks of the Elim shopping mall
- Dzanani shopping mall
- The entrance of the Siloam Hospital

In terms of the Business Act No.1 of 1991 local municipalities are responsible for the issuing of business or trading licences within their areas of jurisdiction. These licences are applicable to certain businesses which are indicated in the provisions of the Act. In Makhado the Licensing Unit is located within the Community Services Department. It offers trading licences to formal business and permits to informal businesses.

The turnaround time for acquiring a trading licence is between two to three weeks if all the requirements have been satisfied or complied with. Permits for informal trading are granted on the same day of application and the only requirement is that they should be in compliance with the relevant By-laws of the Municipality.

The application for business sites and rezoning of land is a function of the Town Planning Unit. In the

Annual Report of 2016/2017 it was indicated that there are various challenges in relation to zoning applications due the lack of human resource. The turnaround period for a rezoning application is three (3) months.

There are also external agencies which are offering business development services within the municipality. These are government controlled agencies such as SEDA and LIBSA. Formal business associations within the Municipality are NAFCOC, FABCOS and the Soutpansberg Chamber of Commerce.

Local Economic Development and Support

Makhado Local Municipality has ongoing LED initiatives aimed primarily at economic upliftment and sustainable job creation. The Municipality supports the development of cooperatives and small, medium and micro enterprises in order to achieve local economic development goals. The Municipality also participates in National and Provincial programmes and projects aimed at job creation and poverty eradication, including Community Work Progamme currently under implementation by the Department of Cooperative Governance and Traditional Affairs.

Makhado Municipality in conjunction with Coghsta managed to create approximately:

- 238 jobs created through the EPWP Programme
- 207 jobs created through waste management programme
- 80 jobs created through electrification programme

The Municipality also supported five cooperatives and has a preferential procurement policy in place to support local Smme's.

Local Skills Based

Management	904
Marketing	394
Information technology and computer science	786
Finance	617
Office administration	628
Electrical infrastructure construction	286
Civil engineering and building construction	443
Engineering	894
Primary agriculture	106
Hospitality	472
Tourism	157
Safety in soceity	331
Mechatronics	29
Education and development	1310

Other	1375
Do not know	97
Not applicable	405174
Unspecified	2725
Total	416728

STATS SA 2016 COMMUNITY SURVEY (Field of TVET by Geography hierarchy 2016 for Person Weight)

DEVELOPMENT OF SPECIAL ECONOMIC ZONE (SEZ) IN MAKHADO MUNICIPALITY

The minister of Trade and Industry has designated Makhado Municipality for the South African Energy and Metallurgical Special Economic Zone. A provincial steering committee has been established to deal with matters of the proposed SEZ. There are works streams established to deal with different expertise which include governance, infrastructure, environmental management, investment, town planning and skills development.

Special Economic Zone: Geographically designed area of a country set aside for specifically targeted economic activities, supported through special arrangements that may include laws and systems that are often different from those that apply in the rest of the country.

Economic Challenges and Opportunities

The purpose of this section is to give an overall view of the economic challenges as well as opportunities that exist within the municipality. The prevailing Economic challenges and opportunities are listed hereunder as follows:

Economic Challenges

- Local tourism is not developed to its full potential.
- The local economy is very small when compared to other economies in the Limpopo Province and as such the municipality is extremely dependent on changes in the provincial economy.
- There is in general low level of formal education, vocational training and the development of entrepreneurship.
- There are weak forward and backward linkages between the various economic activities (for example linkages between tourism and trade).
- The SMME sector lacks institutional arrangements and structure.
- A large portion of the community does not have the information or knowledge required for proper personal financial management.
- Banking services are centralised and are inaccessible to the communities in the rural areas.
- The formal economy is very dependent on services.

- Most cattle owners view their livestock as a status symbol rather than economic possessions.
- There is also a lack of a proper tourism and marketing programmes.

Economic Opportunities

- Aquaculture production
- Abattoir establishment
- Meat processing
- Dairy processing
- Fruit processing (achaar)
- Fresh produce market
- Nut processing and packaging plant
- Organic farming
- Wood for construction industry
- Furniture manufacturing

SECTION 9: DISASTER MANAGEMENT PLAN

The objective of this plan is to outline policy provisions and procedures for both proactive disaster prevention and reactive disaster response and mitigation phases of disaster management. The plan will also focus on strengthening municipal structures, human resources and technical instruments for proper Disaster Management within the Municipality.

Strategic Objectives

The strategic objective of the disaster management division is to promote an integrated and coordinated system of disaster management, with special emphasis on prevention and mitigation by statutory functions and other role-players involved in disaster management.

The aforementioned will be done through building and strengthening the Municipality's capacity and accountability in implementing the constitutional mandate. The Disaster Management division also aims to contribute towards the overall resilience of communities and infrastructure for reducing disaster risk, and also to strengthen the capacity of our municipality in pre-empting and responding to disaster. Taking the provisions of the Disaster Management Act into consideration a set of specific directives and strategies have been put in place to guide the management of disasters, these strategies are listed below as follows:

Pre-disaster Risk reduction	Post disaster
Prevention	Response

•	Mitigation	•	Recovery
•	Preparedness	•	Rehabilitation

Table 26: Disaster Management strategic Objectives

Disaster Management Programmes

Disaster Management is a continuous and integrated multi-sectoral and multi-disciplinary process of planning and implementation of measures aimed at disaster prevention, mitigation, preparedness, response, recovery, and rehabilitation. Natural hazards and other disasters affect the country and impact the nation's development initiatives. The District developed Disaster Management Plan as required by the Disaster Management Act (Section 53). The aim of the plan is to establish uniform approach in assessing and monitoring disaster risks, implementation of integrated disaster risk management plans and risk reduction programmes and effective and appropriate disaster response and recovery to inform disaster risk management planning and disaster risk reduction.

The plan makes provision for a generic overview of hazards that will impact on the municipal economy, social welfare, sustainable development and sustainable livelihoods. The fundamental programmes envisaged are as follows:

- Establish a Disaster Management Centre.
- Establish Disaster Management committees at ward level.
- Establish communication network at ward levels.
- Establish GIS and information management system.
- Execute hazard vulnerability and risk analysis as well as continuing to plan to avoid potential disaster on an ongoing basis.
- Institute appropriate education and training, for the municipal disaster committee, ward disaster committees and volunteers on an ongoing basis.

Disaster Risk Identification, Assessment, Response and Recovery

The following table reflects the Vhembe District disaster risk profile:

Hydro Meteorological Hazards:	Aeteorological Hazards:		Environmental Degradation:	Geological hazards:	
Drought	Food poisoning	Dam failures	Air pollution	Landslide/ mudflow	
Hail storms	Malaria	Derailment	Desertification	Earthquake	
Cyclone	Foot and mouth	Hazardous	Deforestation		

	disease	installations		
Severe storm	Measles	Aircraft accidents	Land degradation	
Storm surges	Rabies (animals)	Hazardous material by rail	Soil erosion	
Hurricane	Tuberculosis	Hazardous materials by road		
Floods	Bilharzias			
Lightning	Cholera			
Fire	Typhoid			
	Diphtheria			

Figure 24: Vhembe District disaster risk profile Source: Vhembe District IDP 2012-2017

Disaster Patterns

The following hazards pose the greatest risk in the municipality:

- Veld Fires
- Structural Fires
- Floods
- Epidemics
- Transport related incidents (road and rail)
- Aircraft accidents
- Droughts
- Extreme weather

SECTION 10: MUNICIPAL WARDS PRIORITY NEEDS AND CONSOLIDATED PRIORITY LISTS

The IDP analysis phase has indicated the submission of inputs from various stakeholders. These informed the consolidation

DZANANI REGIONAL PRIORITY NEEDS

WARD 10 INTEGRATED DEVELOPMENT PLAN

NO	IDENTIFIED PRIORITY NEEDS	DISCRIPTION	LOCATION	2022/23	2023/24	2024/25	2025/26	2026/27
1.	Water	Water provision(borehole)	Whole ward					
2.	Roads	Taring of road D 3677	Tshirolwe to Mavhunga Regravelling of streets in new stands Road entering Tshiswenda and its 2 bridges Two bridges entering divhani to Rabali Two bridges Mawoni Biaba Two bridges from thembaluvhilo to mawoni Two bridges posaito villagers Road G3667 to be tarred Biaba to Mavhunga					
3.	Electricity	Electrification of all the village	Themba 100 Mawoni 110 Hamapila 50 Grace Park 80 Tshiswenda 20 Tshiswenda 10 Divhani 6 Kokwane 10 Mapila 105 Thondoni 20					

			Biaba 5 Divhalanwombe 50 Nwabedi 80			
4.	Sanitation	Shortage of sanitation	Whole ward			Ý
5.	Street	Rehabilitation of street /Road grading	Whole Ward			Ý
6.	Building of houses	RDP houses and toilets	Kokwane Thembaluvhilo Mawoni Thondoni Mapila Divhani Tshiswenda			Ý
7.	Fencing of graveyard	Graveyard fencing	Divhani Mapila Tshiswenda Thondoni			~
8.	Apollo Lights	Apollo lights	Thembaluvhilo Mawoni Tshituni Divhani Kokwane Mapila		×	
9.	Sports ground	New ground Regravelling of old sport ground	Thembaluvhilo Divhani Mapila Tshiswenda Biaba			~
11.	Housing	RDP Houses	Tshiswenda 10 Divhani 5 Kokwane 11 Mapila 50 Thondoni 15 Biaba 0			✓

			Mawoni 40 Thembaluvhilo 30 Divhalanwombe 20 Nwambedi 10			
13.	Apollo light	Apolo light	Tshiswenda Thondoni Kokwane Mawoni Thembeluvhilo Thondoni Mapila Dzanani township		~	
14.	Sanitation	sanitation	Tshiswenda Thondoni Kokwane Mawoni Thembeluvhilo Thondoni Mapila Dzanani township		~	
15.	Graveyard and Fencing	Graveyard and Fencing	Whole ward			×
16.	Water	water	Tshiswenda Thondoni Kokwane Mawoni Thembeluvhilo Thondoni Mapila Dzanani township			~
17.	Sports ground	Sports ground				Ý

WARD 17 INTEGRATED DEVELOPMENT PLAN

NO	IDENTIFIED PRIORITY NEEDS	DISCRIPTION	LOCATION	2022/23	2023/24	2024/25	2025/26	2026/27
1.	Roads	Tar road	Phadzima Dzumbathoho D369 (Mauluma to Phadzima) Vuvha roads (3 humps)	~				✓
2.	Electricity	Construction	Dzumbathoho 100 units Phadzima(Madzhadzhani 100 units) Mauluma zone one 50 units Mauluma zone 5 Pfananani Madzuwa 50 units, Tshedza 50 units					~
3.	Ring road	Construction	Phadzima Tshitavha-Mazhazhani					
4.	Water Reservoir	Construction	Phadzima Mazhazhani Tshitavha Mudzulathungo.					
5.	Pfananani/Madzuwa Access Road	Construction	Ward 17, a village					
6.	Bridge	Construction	Phadzima Clinic Police Station					×
7.	Graveyard fencing	Fencing	Whole ward					×

8.	Tar Road	Tar Road	Phadzima Madzhadzhani to Tshitavha Mudzulathungo Madzuwa Ring Road		×
9.	Standy Generator	Tshedza purification plant and Mutshedzi purification plant			×
10.	Houses and Sanitation	Houses and Sanitation (300)	Ward		×
11.	Upgrading purification plant	Upgrading purification plant	Tshedza Mudzinga village		×
12.	Community Hall	Community Hall	Mauluma Zone 1		×
13.	Upgrading Phadzima Clinic	Upgrading Phadzima Clinic	Phadzima village		· ·
14.	Fencing of graveyard	Fencing of Phadzima Mazhazhani graveyard	Phadzima village		· ·
15.	Fencing of Graveyard	Fencing of Tshedza graveyard	Tshedza mudzinga village		✓

16.	Calvert Bridge	Calvert bridge (Small bridge) at tshedza Mudzinga village	Tshedza mudzing village			1
17.	Borehole	Borehole	Tshedza varara village			~
18.	Ronovation and upgrading Vhulaudzi Secondary School	Ronovation and upgrading Vhulaudzi Secondary School				~
19.	New water pipe connection	New water pipe connection	All Villages			V
20.	Calvert Bridge (Small Bridge) next to livhuwani primary school	Calvert Bridge (Small Bridge) next to livhuwani primary school				V
21.	Tshitavha-Madzulathungo Resevoir	Tshitavha- Madzulathungo Resevoir				×
22.	Phadziri-Mazhazhani Resevoir	Phadziri-Mazhazhani Resevoir				V
23.	Clinic	Upgrading of phadzima clinic	Phadzima			×

24	D 1	Machanara					\checkmark
24.	Road	Mavhunga access road					v
		D3669 must be tarred					
25.	Road	Phadzima					\checkmark
-		madzhadzhani to					
		tshitavha					
		madzulathungo must					
		be tarred					
26.	Road	Madzuwa access road					\checkmark
		must be tarred					
27.	Electricity	Electricity at mauluma					✓
27.	Licculetty	zone one 50 units,					*
		mauluma zone five 50					
		units, phadzima					
		dzumbathoho 100					
		units, phadzima					
		madzhadzhani 100					
		units, pfananani					
		madzuwa 50 units,					
		tshedza 50 units					
28.	House	Tshedza village 50					\checkmark
		houses units, pfananani					
		madzuwa 50 houses,					
		tshitavha					
		mudzulathungo 50					
		houses phadzima					
		mazhazhani 100					
		houses, phadzima					
		Dzumbathoho 100					
		houses, mauluma zone					
		five 50 houses,					
		mauluma zone one 50					
20		houses	XAX 1 1 1				
29.	Sanitation	Sanitation including all	Ward whole				\checkmark
		village 450 toilets					
1							
L		1		1	I	1	

30.	Purification plant	Upgrading purificationplant tshedza	Tshedza			<i>√</i>
31.	Generator	Standby generator at tshedza purification plant and mutshedzi purifaction plant				~
32.	Borehole	borehole	Tshedza varara village			4
33.	Resevor	Resevor of tshitavha mudzulathungo and phadzima mazhazhani	Tshitavha			~
34.	water	Water pipe connection in all village				4
35.	Community hall	Community hall at mualuma zone one	Mauluma			1
36.	Fencing	Fencing of phadzima mazhazhani Graveyard	Phadzima mazhazhani			~
37.	Fencing of tshedza	Fencing of tshedza graveyard				~

38.	Renovation and upgrading	Renovation and upgrading vhulaudzi secondary school			4
39.	Culvert bridge	Calvert bridge next to Livhuwani primary school			√
40.	Upgrading of canals at irrigation scheme (TSHIMAPA)	Upgrading of canals at irrigation scheme (TSHIMAPA)			 ✓
41.	Connection of new pipe	Connection of new pipe from mutshedzi river for irrigation schemeof Tshimapa			~
42.	Communuty library	Community library			V

WARD 21 INTEGRATED DEVELOPMENT PLAN

NO	IDENTIFIED PRIORITY NEEDS	DISCRIPTION	LOCATION	2022/23	2023/24	2024/25	2025/26	2026/27
1.	Water	Planning	Tshikuwi Luvhalani Tshirolwe					\checkmark
2.	Electricity	Planning	Tshikuwi Tshirolwe Luvhalani					~
3.	Sanitation	Planning	Khavhambe					V

4.	Mobile clinic	Planning	Waterpoort Songozwi			V
5.	Community Hall	Planning	Luvhalani			V
6.	Streets upgrading	Planning	Tshikuwi Tshirolwe Luvhalani Songozwi Khavhambe			×
7.	Water	Tsugang water project must be funded or included in the IDP since the project is helping out with water challengers in some of the villagers	5 villages in the ward			~
8.	High must lights	High must lights	Tshirolwe		~	
9.	Community Hall	Community Hall	Luvhalani village			×

10.	D7335 access road	D7335 access road to be surfaced with block paving				~
11.	Ring Road	Ring Road in Tshirolwe, Luvhalani and Tshikuwi so that public transportcan reach out to people who stay away from the R503 road				~
12.	6 skip bins	6 skip bind			~	
13.	Community Creche	Community Creche	Tshirolwe			~
14.	Sports Field Facility	Sports Field Facility	Tshirolwe			×

15.	Admin Blocks	Malema Primary School and George Mbulaheni Secondary School	Luvhalani Tshikuwi			~
16.	Network problem	Network problem	Tshirolwe Ext 1, 2B, 3 Luvhalani			~
17.	Electricity	Electricity at new stands at all villages	Ward			~
18.	Resevior	Building of a new resevor	Luvhalani			×
19.	boreholes	1x boreholes	Luvhalani Tshikuwi			~

20.	Road	Ring road tshikuwi, luvhalani and tshirolwe	Tshikuwi Luvhalani Tshirolwe			~
21.	RDP	RDP Houses 100				×
22.	Sanitation	Sanitation 300				~
23.	Pump house	Building of the luvhalani pump	Luvhalani			~
24.	Community hall	Community hall at luvhalani village	Luvhalani village			Ý

25.	upgrading of Malema primary school	Upgrading of malema primary including teachers staff room and George mbulaheniteachers staffroom 2 x10000 litres septic tanks next to water and septic tanks stands			~
26.	Road	Surfacing of road D3735 tshikuwi to matsa access road			~

WARD 30 INTEGRATED DEVELOPMENT PLAN

NO	IDENTIFIED PRIORITY NEEDS	DISCRIPTION	LOCATION	2022/23	2023/24	2024/25	2025/26	2026/27
1.	Road	Tshedza / Vuvha road D3643	Tshedza Vuvha					~
2.	Water	Infrastructures without water	Murunwa Tshedza Maelula					~
3.	Paving of streets	Inaccessible streets	Vuvha Tshedza Maelula					×
4.	School	Need new school building	Murunwa Siawoadza					V
5.	Houses	RDP houses	Vuvha - 200 Tshedza - 200 Murunwa - 200 Maelula – 200					<i>√</i>
6.	Sanitation	VIP. Need for toilets	Tshedza -100 Murunwa _200 Vuvha _ 350 Maelula – 200					
7.	Paving Road	Vhambelani Maelula health centre Tshifhire Primary School Makwatambani Primary School Maelula Cementry	Maelula Village					

8.	Buliding of administration Block	Building of Makwatambani School and administration block	Maelula village			~
9.	Administration block at Tshifhire	Administration block at Tshifhire	Maelula Village			~
10.	Upgrading Water Reticulation	Upgrading Water Reticulation	Maelula village			~
11.	Building of water reservoir and reticulation	Building of water reservoir and reticulation	Murunwa Village			~
12.	Paving Road	Zwitepisini (Ha-Munwaba) Maramboni to Ha-Siphugu (Matapitani) Mathede school to Nzhelelwana	Murunwa Village			×

13.	Cell phone network	Cell phone Network	Murunwa Village			~
14.	Graveyard Fencing	Graveyard fencing	Murunwa village			~
15.	Apollo Lights	Apollo Lights	Murunwa Village		~	
16.	Building of Bele primary School and administration block	Building of Bele primary School and administration block	Vuvha village			×
17.	Renovation of Johannes Malambilu Sec School and Maguada primary school	Renovation of Johannes Malambilu Sec School and Maguada primary school	Vuvha village			~

18.	Paving of streets	Tshigodini street Varara street	Vuvha village			4
19.	Request from Maelula Villge	Repair of water pipeline Refurbishment of stand pipes Building of community hall Additional classrooms for makwatambani primary school and admin block. (12 classrooms and admin) Funding of community projects(proultry projects(proultry project)waterproject (pipes and tanks) Additional toilets and houses (100) Speed hump kubudu complex for tshifhire learners Small padestrians bridges in some areas Paving of main streets i.e (main road to tshifhire , main road via clinic to block H, Makhwatambani to old graveyard Electrification(40 stands 7 apolo lights Paving of 1.5 km road to makwatambaniprimary school 1.5 km paving to maelula school	Maelula village			
20.	Request from Murunwa village	Funding of water projects (pipes from streams and storage tanks Water reservoir and purification plant Community hall Electricity for new stands Miratho x4	Murunwa village			×

		Apollo lights Speed hump (near nyatema primary school) 20 classroom -nyatema primary school Admin block -nutrition centre Erecting of standard soccer field Opening of street from mabirimisa tavern to ha libonndo Two small bridges (ha sigebe) Network tower				
		Toilets (new stands) Paving of street to graveyard RDP Houses 100				
20.	Requests for vuvha	Electrification 70 Graveyard fencing Paving of magwad (chief) street and mulambilu (chief street) Paving of zophola main street and tshigodini street. Additional ten classroom at bele primary school and admin block and ablotion facilities Fancing of maguada , bele j mulambilu secondary school (Palisadefence) Admin block (magauda primary school) Renovation of J,ulambilu secondary school New Reservoir and reticulationat tshamuya (ha maguada) Opening of road to maguada cemenrty Paving of zwithuzwavhudi crech road to the the ened of the road. Electrufication of newsstands 60	Vuvha village			

7 apolo lights Fancing of Vuvha clinic			

WARD 32 INTEGRATED DEVELOPMENT PLAN

NO	IDENTIFIED PRIORITY NEEDS	DISCRIPTION	LOCATION	2022/23	2023/24	2024/25	2025/26	2026/27
1.	Water		Vhutuwangadzebu					√
			Mandiwana					
			Matanda					
			Funyufunyu					
2.	Housing	RDP houses	In all the villages					✓
3.	Roads and Bridges	Small bridge. block A-B	Mandiwana					√
		and block B-C	Pfumbada					
			Matsa to Tshikuwi road					
			upgrading					
4.	Electricity		Mandiwana					\checkmark
			Mamuhoyi					
5.	Reservoir		Mamuhoni					✓
			Funyufunyu					
6.	lights	High mast lights	Tshirolwe					
0. 7.	Network	Cell phone network	Tshirolwe			•		√
7. 8.	Recreational facility	Community Hall	Luvhalani					√
								v
9. 10.	Pavement	Pavement	Raliphaswa village					✓
	Small Bridges	Small Bridges Dustbin	Raliphaswa village					✓ ✓
11.	Dustbin		Raliphaswa Village					v
12.	RDP Houses and Toilet Sanitation	RDP Houses and	Raliphaswa village					×
10	Electricity	Sanitation	Francisco estilla es					✓
13.	Elecricity	Electricity	Funyufunyu village					✓ ✓
14.	Water	Water	Funyufunyu					v

15.	Re-gravelling	Re-gravellimg	Funyufunyu		✓
16.	Elecricity	Elecricity	MatandaVillage		✓
17.	Small bridges	Small Bridges	Matanda Village		✓
18.	Reparing of boreholes	Reparing of boreholes	Matanda village		✓
19.	High bridge	High bridge near to Matanda primary school	Matanda village		~
20.	Water	Water bulk sandwell id not complete	Mamuhohi village		✓
21.	Bridge	Big bridge between three villages	Mamuhohi village Pfumbada village Rabali village		1
22.	Re-gravelling	Regravelling of the streets	Mamuhoyi		~
23.	Rdp houses and sanitation toilets	Rdp houses and sanitation toilets	Mamuhoyi village		✓
24.	Community hall	Community hall	mamuhoyi		✓
25.	Fencing	Fencing of graveyard	Mandiwana village		✓
26.	Bridge	Small Bridge	Mandiwana Village		✓
27.	Dustbin	dustbin	Mandiwana village		✓
28.	Boreholes	Reparing of the boreholes	Mandiwana village		4
29.	RDP houses and sanitations toilsts	RDP Houses and sanitation toilets	Mandiwana village		4
30.	Regravelling	Re-gravelling of the streets	Mandiwana Village		✓
31.	Cleaning and extend Fountain	Cleaning and extend fountain	Vhutuwangadzebu village		4
32.	Electricity extension	Electricity extensions	Vhutuwangadzebu village		✓
33.	Hump	Hump near to Dzata meseum	Vhutuwangadzebu village		×
34.	Re-gravelling	Regravelling of the streets	Vhutuwangadzebu village		✓
35.	Community hall	Community hall	Vhutuwangadzebu village		✓

WARD 33 INTEGRATED DEVELOPMENT PLAN

NO	IDENTIFIED PRIORITY NEEDS	DISCRIPTION	LOCATION	2022/23	2023/24	2024/25	2025/26	2026/27
1.	Road	Tar road	Makatu					√
			Tshilita					
			Tshikota					
			Siloam					
			Sendedza					
			Dzanani					
			Manngo (Road					
			maintenance and culvets					
			bridges)					
			Business site access road					
			paving.					
2.	Sanitation	Planning	Sendedza					✓
			Siloam					
			Dzanani					
			Migavhini					
			Manngo					
			Makatu					
3.	Housing	Planning	Tshikota					\checkmark
			Tshilata					
			Sendedza					
			Manngo					
			Makatu					
-			Dzanani					
4.	Water	Borehole	Makatu					~
			Tshikota					
			Dzanani Siloam					
			Sendedza					
			Tshilita					
5.	Fencing of graveyard	Dlanning	Sendedza		-			✓
5.	relicing of graveyard	Planning	Siloam					v
			Makatu					
6.	Access Road	Access road	Sendedza village					✓
7.	Apollo lights	Apollo lights	Sendedza village					✓
8.	Storm water	Storm water	Sendedza village					√
9.	Road	Access road	Siloam village					✓
10.	Apollo lights	Apollo lights	Siloam Village					✓
11.	Graveyard	Graveyard	Siloam village					✓
12.	Storm Water	Storm water	Siloam village					✓
13.	Phase 2 road	Phase 2 road	Mphaila village					✓
14.	Apollo lights	Apollo lights	Mphaila village					✓
15.	Reservoir	Reservoir	Mphaila village	1				✓

16.	Graveyard	graveyard	Mphaila village		\checkmark
17.	Apollo lights	Apollo lights	Tshikota village	√	
18.	Grave yard	Grave yard	Tshikota village	\checkmark	
19.	Storm water	Storm water	Tshikota village		
20.	Road	D5000 Road from Dzata meseum to Tshiendeulu	Tshiendeulu village		
21.	Apollo lights	Apollo lights	Tshiendeulu village	\checkmark	
22.	Graveyard	graveyard	Tshiendeulu village		\checkmark
23.	Community hall	Community hall	Tshiendeulu village		✓
24.	Graveyard	graveyard	Tshikhudo village		✓
25.	Apollo lights	Apollo lights	Tshikhudo village		✓
26.	Storm water	Storm water	Tshikhudo village		✓
27.	Grave yard	Grave yard	Makatu village		✓
28.	Apollo lights	Apollo lights	Makatu village		\checkmark
29.	Apollo lights	Apollo lights	Manngo village	✓	
30.	Storm water	Storm water	Manngo village	✓	
31.	Library	library	Dzanani village		\checkmark
31.	Storm water	Storm water	Dzanani village		✓
32	Makatu to Tshikota access road	Street lights 2 x skip bins per village	Makatu village		\checkmark
33.	Toilets	toilets	Mushaathoni secondary school Manngo village Mphaila village Tshikhudo village Tshikota village Makatu village Tshiendeulu village Dzanani village		~
34.	RDP houss	RDP Houses	Tshiendeulu village Makatu village Tshikota Village Manngo Village Mphaila Village Tshikhudo village Sendedza village Siloam Village Dzanani Village		~

WARD 34 INTEGRATED DEVELOPMENT PLAN

NO	IDENTIFIED PRIORITY NEEDS	DISCRIPTION	LOCATION	2022/23	2023/24	2024/25	2025/26	2026/27
1.	Water	Planning	Ramavhoya Mulelu Matidza Rabali Matanda					✓
2.	Boreholes	Planning	Ramavhoya Mulelu Matidza Rabali Matanda					×
3.	Bridge	Tar road	Matidza Mulelu Ramavhoya Rabali Matanda					×
4.	Electricity	Planning	Matanda Rabali Matidza Mulelu					×
5.	Houses	RDP houses and sanitation	Matidza Mulelu Ramavhoya Rabali Matanda					×
6.	Fencing of graveyards	Planning	Matidza Rabali Matanda					×

WARD 35 INTEGRATED DEVELOPMENT PLAN

NO	IDENTIFIED PRIORITY NEEDS	DISCRIPTION	LOCATION	2022/23	2023/24	2024/25	2025/26	2026/27
1.	Water		Mupani					\checkmark
2.	Bridge		Mabirimisa					✓
			Phaphaphani					
			Pfumbada					
			Tshituni via Matidza					

3.	Tar road	Road	Main road to Mavhoyi Road upgrade Tshituni via Pfumbada			~
4.	Fencing	Fencing of graveyards	Makongodza Tshituni tsha fhasi ,Matsa Graveyard	✓		
5.	Electricity	Electricity connections	Mapokophele Tshituni tsha fhasi , Masimuni,Manyadza, Pfumbada,Mopani A and B ,Mamburu			×
6.	High mast lights	lights	All villages		✓	
7.	Houses	RDP houses	Sukumani 30, Mapokophele 15 Tshituni tsha fhasi 40, Pfumbada 10, and ,Mamburu 10,Mutititi 10,Ratombo 7 Mabirimisa 10.			~

WARD 36 INTEGRATED DEVELOPMENT PLAN

NO	IDENTIFIED PRIORITY NEEDS	DISCRIPTION	LOCATION	2022/23	2023/24	2024/25	2025/26	2026/27
1.	Electricity		 Manyii Mamvuka Matsa Maname Paradise Mudimeli 					~

2.	Water	Water provision	MamvukaManyiiMatsa	✓			
3.	Access bridge	Bridge	 Ma na me Mu di me li 		✓		
4.	RDP houses	Housing provision	 Manyii Mamvuka Matsa Maname Paradise Mudimeli 			~	
5.	High mast lights		• Manyii • Maname		~		
6.	Regravelling access roads	Access roads	 Mudimeli Manyii Matsa Maname Mamvuka 				✓
7.	Sanitation		 Mamvuka Mudimeli Matsa Maname Paradise 				×

WARD 37 INTEGRATED DEVELOPMENT PLAN

NO	IDENTIFIED PRIORITY NEEDS	DISCRIPTION	LOCATION	2022/23	2023/24	2024/25	2025/26	2026/27
1.	Water	Water pipe extension needed Reservoir (the reservoir is too small) Lack of water	Divhani Maangani Pfumembe Mashuku and Musholommbi Maranikhwe New stands					✓
2.	Electricity	Post connection	Makushu and Musholommbi village Maranikwe Straighthardt Afton Sane					✓
3.	Road	Tar road needed on road D3671 (Maranikwe to Mangwele) Regravelling of street New streets are needed in New Stands						✓
4.	Network	No network and poor network Network tower needed	Dolidoli Maangani Sane Makushu/ Pfumembe					
5.	Bridges	To connect villages Bridge needed between Afton and Sane A bridge between Natal and Sane Lowering bridge at Dolidol, Khomele, dishani and Posaito	Natal to Sane Afton					
6.	Afton Bridge	Small bridge	Ward					✓
7.	Access road	Access road from ndouvhanda to khomeleneed to be tarreed Accessroad from Divhani to Musekwa ngundu need						✓

NO	IDENTIFIED PRIORITY NEEDS	DISCRIPTION	LOCATION	2022/23	2023/24	2024/25	2025/26	2026/27
		tarred						
-								
8.	Clinic	Clinic	Makushu					
0			0					V
9.	Cell phone towers	Cell phone towers	Sane					v
			Makushu					
			Maangani					
			Dolidoli					
10.	Housing	RDP houses	Ward					\checkmark
11.	Toilets	Toilets	Ward					\checkmark
12.	Apolo lights	Apolo lights				✓		
13.	Graveyard	Graveyard fencing						\checkmark
14.	Water	Pipeline extension	All villagers					\checkmark
		Boreholes requested	Maranikhwe					
		Dams requested to all	Divhani and posaito					
		villagers	All villegers					

WARD 38 INTEGRATED DEVELOPMENT PLAN

NO	IDENTIFIED PRIORITY NEEDS	DISCRIPTION	LOCATION	2022/23	2023/24	2024/25	2025/26	2026/27
1.	Road	Tar road	Makungwi to Mphaila, Mavhunga gondeni to Tshituni Mapila					~
2.	Bridge	Small bridge	Matanda zone 1 to zone 2 and Raliphaswa zone 4 to 3					~
3.	Irrigation scheme		Mauluma					~
4.	Reservoirs		Makungwi Mavhunga					✓
6.	Apollo lights		Mavhunga RDP houses		~			

7. Storm water and access road brieflyssew rulings Storm water and access road brieflyssew rulings Storm water and access road brieflyssew rulings Raliphaswa village brieflyssew rulings Image: Storm water and access road brieflyssew rulention of pased Image: Storm water and access road brieflyssew rulention of pased Image: Storm water and access road brieflyssew rulention of pased Image: Storm water and access road brieflyssew rulention of pased Image: Storm water and access road brieflyssew rulention of pased Image: Storm water and access road brieflyssew rulention of pased Image: Storm water and access road brieflyssew rulention of pased Image: Storm water and access road brieflyssew rulention of pased Image: Storm water and access road brieflyssew rulention of pased Image: Storm water and access road brieflyssew rulention of pased Image: Storm water and access road brieflyssew rulention of pased Image: Storm water and access road brieflyssew rulention of pased Image: Storm water and access road brieflyssew rulention of pased Image: Storm water and access road brieflyssew rulention of pased Image: Storm water and access road brieflyssew rulention of pased Image: Store rulention	—				1		
Base of the community requested that thementioned above road to be transformed or paved in the mentioned above road to be transformed or paved in the mentioned above road to be transformed or pave in the mentioned above road to be transformed or pave in the mentioned above road to be transformed or pave in the mentioned above road to be transformed and provide and the mentioned above road to be transformed and provide and the mentioned above road to be transformed and provide and the mentioned above road the method Disconset and the mentioned above road the method provide and the mentioned above road the method provide and the mentioned above road the method provide and the mentioned above road the method road the mentioned above road the method road the meth	7.	Storm water and access road		Raliphaswa village			\checkmark
brack themenitored above road to be tarred or paved between zone 4 and zone 3 Image: Completion of boreholes Image: Completion of boreholes 8. Road and bridges They requested a new paved of tarred or paved grave site to matanda (and new viadge sith road Disc) Mayhunga lugisari grave site to matanda (and new viadge sith road Disc) Mayhunga lugisari grave site to matanda (and new viadge sith road Disc) Image: Completion of boreholes 8. Road and bridges Foundation phase school- children are currently travelight sith and housing (apolo lights) Mayhunga RDP (harved of main access road in RDP Mayhunga RDP (harved of main access road in RDP Mayhunga RDP (harved of main access road in RDP Mayhunga Thavhani Thondoni Mayhunga Thavhani Mayhunga Thavhani Mayhunga Thavhani Mayhunga Thavhani Mayhunga Thavhani Image: Community requested the building of RDP houses Mayhunga Thavhani Mayhunga Thavhani Mayhunga Thavhani Mayhunga Thavhani Image: Community requested the building of RDP houses Mayhunga Thavhani Mayhunga Thavhani Mayhunga Thavhani Image: Community requested the building of RDP houses Mayhunga Thavhani Mayhunga Thavhani Image: Community requested the building of RDP houses Mayhunga Thavhani Mayhunga Thavhani Image: Community requested the building of RDP houses Mayhunga Thavhani Mayhunga Thavhani Image: Community requested the building of RDP houses Mayhunga Thavhani Mayhunga Thavhani Image: Community requested the buil			to raliphaswa primary school				
brack themenitored above road ub between zone 4 and zone 3 New bridge to be build between zone 4 and zone 3 Image: Completion of boreholes Image: Completion of boreholes 8. Road and bridges They requested a new paved or tarred or add to in lungisani grave site to mathad (and new voad shall cast) link this new vilage with road J0369 Mavhunga lugisani or tarred or add to in lungisani grave site to mathad (and new voad shall cast) link this new vilage with road J0369 Mavhunga lugisani or woad shall cast) link this new vilage with road J0369 Mavhunga lugisani or woad shall cast) link this new vilage site to mathad (and new voad shall cast) link this new vilage site to mathad (and new vilage and the road leading to tshamakawatini secondary Mavhunga Thondoni 11. Bridges and road Paving and building small bridge and the road leading to tshamakawatini secondary Mavhunga Thondoni Imathad site to mathad new lang site to mathad site to mathad new lang site to mathad site to mathad new lang site to mathad site to mathad site to mathad new lang site to mathad site to mathad site to mathad new lang site to mathad site to mathad			The community received a				
road to be tarred or paved New bridge to be build between zone 4 and zone 3 Image: Sone and bridges Image: Sone and bridges Image: Sone and bridges Image: Sone and form lungs and lungs and form lungs and form lungs and form lungs and form lungs and lungs and lungs and lungs and form lungs and the road leading to romand waturi is econdered and long in the stand and leading in the stand and lungs and lun							
New bridge to be build between zone 4 and zone 3 Completion of borcholes Marhunga lugisani 8. Road and bridges They requested a new pawed or tarred road from lungisani grave site to mathad i and new vold shall easly link this new village with road D3669 Marhunga lugisani 9. Road and bridges They requested or any pawed or tarred road from lungisani grave site to mathad i and new vold shall easly link this new village with road D3669 Marhunga lugisani Image with road D3669 9. Road and bridges Foundation phase school- children are currently travelling long distanceto access education in the neigbbouring villagers Marhunga RDP Image with road D3669 Image with road D3669 9. Road and bridges They requested the pawing /(tarred of main access road in RDP Marhunga RDP Image with road D3669 Image with road D3669 9. Road and bridges Community requested the pawing /(tarred of main access road in RDP Marhunga RDP Image with road D3669 Image with road D3669 10. RDP houses Community requested the building of RDP houses New 28 VIP Toilets Marhunga Thavhani Mathada zone 1 Image with road D3669 Image with road D3669 11. Bridges and road Paving and building small bridge and the road leading to fadamakwatin is eccondated anding <td></td> <td></td> <td></td> <td></td> <td></td> <td></td> <td></td>							
between zone 4 and zone 3 Completion of boreholes Image: Completion of boreholes Image: Completion of boreholes 8. Road and bridges They requested a new paved or tarred road from lungisani grave site to matanda (and new road shall easily link this new village with road D3669 Mavhunga lugisani Image: Completion of boreholes Image: Completion			road to be tarred or paved				
between zone 4 and zone 3 Completion of boreholes Image: Completion of boreholes Image: Completion of boreholes 8. Road and bridges They requested a new paved or tarred road from lungisani grave site to matanda (and new road shall easily link this new village with road D3669 Mavhunga lugisani Image: Completion of boreholes Image: Completion			New bridge to be build				
Image: completion of boreholesImage: completion of boreholesImage: completion of boreholes8.Road and bridgesThey requested a new paved or tarred road from lungsiani grave site to matanda (and new vilage with road 05669Mavhunga lugisani or tarred road from lungsiani or access education in the neighbouring vilagersMavhunga lugisani or tarred road from lungsiani or tarred road from lungsiani provide road from lungsiani or tarred road from lungsiani provide road from lungsiani or tarred road from lungsiani provide road leading to road road from lungsiani provide road leading to road road from lungsiani provide road leading to road road road loading small bridge and the road leading to road leading to road leading to road leading to road leading to road leading to road leading <b< td=""><td></td><td></td><td></td><td></td><td></td><td></td><td></td></b<>							
8. Road and bridges They requested a new payed or tarred road from lungisani grave site to matanda (and new road shall east) link this new village with road D3669 Mavhunga lugisani Image: Shall east) link this new village with road D3669 Image: Shall east) link this new village with road D3669 Image: Shall east) link this new village with road D3669 Image: Shall east) link this new village with road D3669 Image: Shall east) link this new village with road D3669 Image: Shall east) link this new village with road D3669 Image: Shall east) link this new village state or access education in the neighbouring villagers Image: Shall east) link this new village state or access education in the neighbouring villagers Image: Shall east) link this new village state or access education in the neighbouring villagers Image: Shall east) link this new village state or access education in the neighbouring villagers Image: Shall east) link this new village state or access education in the neighbouring villagers Image: Shall east) link this new villages							
or tarred road from lungisani grave site to matanda (and new road shall easly link this new village with road D3669 Image: State of Matanda (and new road shall easly link this new village with road D3669) Image: State of Matanda (and new road shall easly link this new village with road D3669) Image: State of Matanda (and new road shall easly link this new village with road D3669) Image: State of Matanda (and new road shall easly link this new village with road D3669) Image: State of Matanda (and new road shall easly link this new village state of matenda (and new road shall easly link this new village state of matenda (and new road shall easly link this new village state of matenda (and new road shall easly link this new village state of matenda (and new road shall easly link this new village state of matenda (and new road shall easly link this new village state of matenda (and new road shall easly link this new village state of matenda (and new road shall easly link this new village state of matenda (and new road shall easly link this new village state of matenda (and new road shall easly link this new village state of matenda (and new road shall easly link this new village state of matenda (and new road shall easly link this new village state of matenda (and new road shall easly link this new village state of matenda (and new road shall easly link this new village state of matenda (and new road shall easly link this new village state of matenda (and new road shall easly link this new village state of matenda (and new road shall easly link this new village state of matenda (and new road shall easle (and new roa							
grave site to matanda (and new road shall easily link this new rolad shall easily link this new role shall bridge and the road leading role of	8.	Road and bridges	They requested a new paved	Mavhunga lugisani			\checkmark
new road shall easly link this new village with road D3669Foundation phase school- children are currently travelling long distanceto access education in the neighbouring villagersFoundation phase school- children are currently travelling long distanceto access education in the neighbouring villagersFoundation phase school- children are currently travelling long distanceto access education in the neighbouring villagersFoundation phase school- currently travelling long distanceto access education in the neighbouring villagersFoundation phase school- currently travelling long distanceto access education in the neighbouring villagersFoundation phase school- currently travelling long distanceto access education education in the neighbouring villagersFoundation phase school- currently travelling long distanceto access education in the neighbouring villagersFoundation phase school- currently travelling long distanceto access education in the neighbouring villagersFoundation phase school- currently travelling long distanceto access education in the neighbouring villagersFoundation phase school- currently travelling distanceto access road in RDPMavhunga RDPMavhunga ThondoniFoundation in Mavhunga ThondoniFoundation in Mavhunga ThondoniFoundation in Mavhunga Thankani i access road in Mavhunga Thank							
new vilage with road D3669 Foundation phase school-children are currently travelling long distanceto access education in the neighbouring vilagers Sanitation -vilagesrequested vip to itels Image: Sanitation -vip to itels <td></td> <td></td> <td></td> <td></td> <td></td> <td></td> <td></td>							
Foundation phase school- children are currently travelling long distanceto acces education in the neighbouring villagersFoundation phase school- children are currently travelling long distanceto acces education in the neighbouring villagersImage: Comparison of the currently travelling long distanceto acces education in the neighbouring villagersImage: Comparison of the currently travelling long distanceto acces education in the neighbouring villagersImage: Comparison of the currently travelling long distanceto acces education in the neighbouring villagersMavhunga RDPImage: Comparison of the currently travelling long distanceto travelling long distancet							
children are currently travelling long distanceto access education in the neighbouring villagers sanitation -villagesrequested vip toilets sanitation -villagesrequested the paving /tarred of main access road in RDP Mavhunga RDP sanitation -villagesrequested the building of RDP houses Mavhunga Thondoni sanitation -villagesrequested the building of RDP houses Mavhunga Thondoni sanitation -villagesrequested the building of RDP houses Mavhunga Thavhani Matanda zone 1 sanitation -villagesrequested the building of RDP houses sanitation -villagesrequested the building of RDP houses Mavhunga Thondoni sanitation -villagesrequested the matanda zone 1 sanitation -villagesrequested the building of RDP houses sanitation -villagesrequested the matanda zone 1 sanitation -villagesrequested			new village with road D3669				
children are currently travelling long distanceto access education in the neighbouring villagers sanitation -villagesrequested vip toilets sanitation -villagesrequested the paving /tarred of main access road in RDP Mavhunga RDP sanitation -villagesrequested the building of RDP houses Mavhunga Thondoni sanitation -villagesrequested the building of RDP houses Mavhunga Thondoni sanitation -villagesrequested the building of RDP houses Mavhunga Thavhani Matanda zone 1 sanitation -villagesrequested the building of RDP houses sanitation -villagesrequested the building of RDP houses Mavhunga Thondoni sanitation -villagesrequested the matanda zone 1 sanitation -villagesrequested the building of RDP houses sanitation -villagesrequested the matanda zone 1 sanitation -villagesrequested			Foundation whose school				
travelling long distanceto access education in the neighbouring villagerstravelling long distanceto access education in the neighbouring villagersImage long distanceto neighbouring villagersImage							
access education in the neighbouring villagersaccess education village							
neighbouring villagers neighbouring villagers Sanitation -villagesrequested Sanitation -villagesrequested High must light and housing (apolo lights) Mavhunga RDP 09. Road and bridges Interpretention They requested the paving ruler of main access road in RDP 10. RDP houses New 28 VIP Toilets Mavhunga Thondoni Mavhunga Thavhani Matanda zone 1 11. Bridges and road			travening long distanceto				
Sanitation -villagesrequested vip toiletsSanitation -villagesrequested vip toiletsImage: Sanitation -villagesrequested (apolo lights)Image: Sanitation -villagesrequested 							
vip toiletsvip toiletsHigh must light and housing (apolo lights)Mayhunga RDPMayhunga RDPMa			neighbouring villagers				
vip toiletsvip toiletsHigh must light and housing (apolo lights)Mayhunga RDPMayhunga RDPMa			Sanitation willagesrequested				
High must light and housing (apolo lights)High must light and housing (apolo lights)Mavhunga RDPMavhunga RDPMavhung			vin toilets				
Image: second			vip tonets				
Image: second			High must light and housing (
09.Road and bridgesThey requested the paving tarred of main access road in RDPMavhunga RDPImage: Community requested the building of RDP housesMavhunga Thondoni Mavhunga Thondoni Mavhunga Thavhani Matanda zone 1Mavhunga Thondoni Mavhunga Thondoni Mavhunga Thondoni Mavhunga Thondoni Mavhunga Thondoni Mavhunga Thondoni Mavhunga Thondoni Mavhunga Thondoni Mavhunga Thondoni Mavhunga Thondoni Mavhunga Thondoni Mavhunga Thondoni Mavhunga Thondoni Mavhunga Thondoni Mavhunga Thondoni Mavhunga Thondoni Mavhunga Thondoni Mavhunga Thondoni Matanda zone 1Mavhunga Thondoni Mavhunga ThondoniMavhunga Thondoni Mavhunga Thondoni Mavhunga ThondoniMavhunga Thondoni Mavhunga ThondoniMavhunga Thondoni Mavhunga ThondoniMavhunga ThondoniMavhunga Thondoni Thondoni11.Bridges and roadPaving and building small bridge and the road leading to Tshamakwatini secondaryMavhunga ThondoniMavhunga ThondoniMavhunga ThondoniMavhunga Thondoni			apolo lights)				
RDPRDPMavhunga Thondoni Mavhunga Thavhani Matanda zone 1Mavhunga Thondoni Mavhunga Thavhani Matanda zone 1Mavhunga Thondoni Mavhunga Thondoni Mavhunga Thondoni Mavhunga Thondoni Mavhunga Thondoni Mavhunga Thondoni Mavhunga Thondoni Mavhunga Thondoni Mavhunga Thondoni Mavhunga Thondoni Mavhunga Thondoni Mavhunga Thondoni Mavhunga Thondoni Mavhunga ThondoniMavhunga Thondoni Mavhunga ThondoniMavhunga Thondoni Mavhunga Thondoni	09.	Road and bridges	They requested the paving	Mavhunga RDP			 ✓
Image: Normal state in the s			/tarred of main access road in				
building of RDP houses Thondoni Mavhunga Mavhunga Thavhani Matanda zone 1 11. Bridges and road Paving and building small Mavhunga bridge and the road leading Thondoni Thondoni Thondoni Matanda zone 1 Y			RDP				
building of RDP houses New 28 VIP ToiletsThondoni Mavhunga Thavhani 							
building of RDP houses Thondoni Mavhunga Mavhunga Thavhani Matanda zone 1 11. Bridges and road Paving and building small Mavhunga bridge and the road leading Thondoni Thondoni Thondoni Matanda zone 1 Y							
Image: New 28 VIP Toilets Mavhunga Thavhani Matanda zone 1 11. Bridges and road Paving and building small bridge and the road leading to Tshamakwatini secondary Mavhunga Thondoni	10.	RDP houses		Mavhunga			√
Image: New 28 VIP Toilets Mavhunga Thavhani Matanda zone 1 Mavhunga Thavhani Matanda zone 1 Mavhunga Thavhani Matanda zone 1 11. Bridges and road Paving and building small bridge and the road leading to Tshamakwatini secondary Mavhunga Thondoni Mavhunga Thondoni			building of RDP houses				
New 28 VIP Toilets Thavhani Matanda zone 1 11. Bridges and road Paving and building small bridge and the road leading to Tshamakwatini secondary	1		_				
Image: Instance of the second seco			New 28 VIP Toilets				
bridge and the road leading to Tshamakwatini secondary				Matanda zone 1			
bridge and the road leading to Tshamakwatini secondary							
to Tshamakwatini secondary	11.	Bridges and road	Paving and building small				\checkmark
				Thondoni			
school							
			school				

10.	Fencing of community grave yard	Fencing of community grave yard	Mavhunga Thavhani			1
11.	Sanitation	Buildingof new VIP Toilets	Mavhunga Thavhani Matanda zone 1			1
15.	Water	They requested the completion of boreholes projects in the village	Funyufunyu village			~
16.	Sanitation	Communuty requested building of 68 vip toilets	Funyufunyu village			~
17.	Electricity	53 new households are living without electricity	Funyufunyu village			1
18.	bridge	They requested building of the bridge and access road to makungwi and ha -mphaila village Small bridge to access the new stands Fencing of the community graveyard	Makungwi village			×
19.	Practice playground project	Community practice playground project Fencing of graveyard High nast light (Apolo lights)	Mauluma			~

20.	Community library and community hall	Community library and community hall	Mauluma			V

MAKHADO REGIONAL PRIORITY NEEDS

WARD 06 INTEGRATED DEVELOPMENT PLAN

NO	IDENTIFIED PRIORITY NEEDS	DISCRIPTION	LOCATION	2022/23	2023/24	2024/25	2025/26	2026/27
1.	Bridges	Culverts / bridge						
2.	Apollo lights	Addition of Apollo lights	Tshiozwi and Madombidzha zone 2			v		
3.	Road	Upgrading of access road from Tshiozwi to Madombidzha 50/50 or londo hair salon			×			
4.	Tribal office	Building a new Tribal Office				Ý		
5.	Electricity	Electrification of Tshiozwi extension (Tanas) post connection	Tshiozwi Extension					×
6.	Water	water supply	Madombidzha 2 and Tshiozwi				Ý	

7.	Recrational facility	Community hall	Madombidzha 2		~
8.	Fencing	Graveyard fencing	Tshiozwi	×	
9.	Education	Establishment of FET	Whole ward		~
10.	Roads	Tar Roads Regravelling Speed hump Rehabilitations	1. 50/50 to Mufhandani, Londos Salon to White house, Mufhandani 2. Tshiozwi ha Gurannda to Masimuni, Malegeni and Bal-Peru, Madombidzha Tank street to ha Bugana/Ha- Thabela, CFC Street 3. 4 Speed humps at Tshiozwi Curve	✓	~
11.	Housing and Toilets	Housing Toilets	Madombidzha-42 houses Tshiozwi-34 houses Madombidzha-95 toilets Tshiozwi-95 toilets		
12.	Electricty	Street lights (Apollo) Replacement of electric poles	Madombidzha-34 Replacement of electric poles Tshozwi 30 58 poles	×	
13.	Water	Boreholes and extension of pipes	Tshiozwi Madombidzha2		1

14.	Schools and Library	Building and extension of pipes	Zone 4(Next to white house) Madombidzha zone 2				1
15.	Graveyard Fencing	Fencing	Tshiozwi Madombidzha	✓	✓		
16.	Cellular Based Tower	Cell Tower	Tshiozwi				×
17.	Tribal Office	Renovationof Tribal offices	Tshiozwi				~
18.	Drop in Centres	Building of Drop in Centres for the less privileged	Madombidzha				1
19.	Multi-Purpose	Building of multi- purpose centre	Madombidzha Tshiozwi				1
20.	Road	Storm water draining at Tshiozwi (Ha- mamburu church to Rambau church)	Tshiozwi				1
21.	Calverts	Calverts from Masimuni to Ha masuka via Dynamos ground	Tshiozwi			¥	

22.	Speed humps	Speed humps at Madombidzha between phadziri deport and ramanwa filing station	Madombidzha			√
23.	Regravelling	Regravelling and V- drains at Malegeni Street	Madombidzha			
24.	Communuty hall	Maintenance of Madombidzha community hall	Madombidzha			1
25.	Road	Tar road at tshioxwi musanda to masimuni via mamburu church	Tshiozwi			✓
26.	Sinthumule tribal council	Sinthumule tribal council building	Tshiozwi		✓	
27.	Tar road	Tar road at Madombidzha 50/50 to tower via londo Saloon	Madombidzha village		✓	

WARD 7 INTEGRATED DEVELOPMENT PLAN

NO	IDENTIFIED PRIORITY NEEDS	DISCRIPTION	LOCATION	2022/23	2023/24	2024/25	2025/26	2026/27
1.	Road	Tar road	Tshikota					✓
			Access road to Songozwi					
2.	Apollo lights		Magau		✓			
3.	Sports center	Securing and fencing of	New town					✓
		sport center						

4.	Stadium		Tshikota			√
5.	Fencing of graveyard		Magau	~		
6.	Parks	Development of parks	Tshikota			✓
7.	Road	Gravelling and Bush Cutting	Songozwi Musanda		~	
8.	Toilet/ Sanitation	Swongozwi	Swongozwi			~
9.	Renovation	Thatching House	Swongozwi			\checkmark
12.	Park	Park (Development park)				~
14.	Road	N1 Road link with Magau village	Magau village			~
15.	Community hall	Community hall	Magau Village			\checkmark
16.	Bus stop	Bus stop in tshikota township	Tshikota township			~
17.	Learning Centre	Learning centre				\checkmark
18.	Skills development program	Skills development program				~
19.	Taxi rank	Taxi rank				\checkmark
20.	Paving	Paving of street in tshikota township	Tshikota township			~

WARD 8 INTEGRATED DEVELOPMENT PLAN

NO	IDENTIFIED PRIORITY NEEDS	DISCRIPTION	LOCATION	2022/23	2023/24	2024/25	2025/26	2026/27
1.	Security camera system		CBD					
2.	Apollo lights	Security risks	Railway line Pretorius & Padkamp				~	
3.	Resurfacing	Resurfacing of around Hoer skool Road Rerfacing of road Delapedated in De Vaal and Barnardt	Heyskeld / Louis Botha De Vaal and Barnardt			· ·		
4.	Fencing	Fencing of Braai facilities to prevent criminal activity	Tourism center Along south of Pretorius					~
5.	Roads	Resurfacing of roads and road maintenance (Rissik street)	Stephan Botha Crescont				✓	
6.	Water	Water supply (Borehole drilling)	L.T.T					\checkmark

WARD 09 INTEGRATED DEVELOPMENT PLAN

NO	IDENTIFIED PRIORITY NEEDS	DISCRIPTION	LOCATION	2022/23	2023/24	2024/25	2025/26	2026/27
1.	Boreholes	Drilling of boreholes	Khunda					✓
2.	Tar road	Sivanda street			~			
3.	Water bulk supply and reticulation	Water bulk supply and reticulation	Matshavhawe					<i>✓</i>
4.	Relocation of sewerage system		Ellitivillas					×
5.	Community hall		Matshavhawe					~
6.	road	Khunda to Mavhunga road	Khunda					~
7.	Electricity	Electricty	Waterpoort					~
8.	RDP and Toilets	RDPand Toilets	Waterpoort					~

9.	Borehole	Borehole	Waterpoort			1
10.	Sports Centre	Sports Centre	Waterpoort			✓
11.	Recreational Area	Recreational Area	Makhado Park		✓	
12.	Borehole	Borehole	Makhado Park			1
13.	Streets	1. Between Makhado Park and SPCA 2. Between New and Old Makhdo Park	Makhado Park			
14.	Community Hall	Community Hall	Makhado Park			✓
15.	Clinic	Clinic	Makhado Park			✓
16.	Dermacation Fence	Dermacation Fance	Eltivillas			

17.	Relocation of sewage system	Relocation of sewage system	Eltivillas			\checkmark
	Borehole	Borehole	Eltivillas			~
	Rehabilitation of Eltivillas business Centre	Rehabilitation of Eltivillas business Centre	Eltivillas			×
	Park/playground	Park/playground	Eltivillas			1
22.	Water bulk Supply and reticulation	Water bulk Supply and reticulation	Matshavhawe			1
23.	Clinic	Clinic	Matshavhawe			~
24.	RDP and Toilet	RDP and Toilet	Matshavhawe			~
25.	2x Apollo lights	2x Apollo lights	Matshavhawe		~	

26.	Bridge	Bridge	Matshavhawe 🗸
27.	Road	Khunda to Mavhunga Road	Khunda
28.	Water reticulation	Water reticulation	Khunda Image: Constraint of the second sec
29.	RDP and Toilet	RDP and Toilet	Khunda ✓
30.	2x Apollo Lights	2x Apollo Lights	Khunda ✓
31.	Fencing of Graveyard	Fencing of Graveyard	Khunda ✓
32.	Electricity	Electricity	Gadwani ✓
33.	Small Bridge	Small Bdidge	Gadwani
	Sinan Driuge		

34.	RDP Houses	RDP Houses	Gadwani			✓
35.	Toilets	Toilets	Gadwani			\checkmark

WARD 22 INTEGRATED DEVELOPMENT PLAN

NO	IDENTIFIED PRIORITY NEEDS	DISCRIPTION	LOCATION	2022/23	2023/24	2024/25	2025/26	2026/27
1.	Electricity	Planning	Ravele Ramantsha (Municipality) Tshiozwi (Songontevhela) Gogobole					✓
2.	Water	Planning	Ramantsha Ravele Tshiozwi Gogobole					~
3.	Houses	RDP houses	Gogobole Ravele Ramantsha Songontevhela					~
4.	Sanitation	Planning	Songontevhela Ramantsha Ravele Gogobole					~
5.	Apollo lights	Planning	Gogobole Ravele Ramantsha Songontevhela			×		

6.	Culvert bridges	Ramantsha 3 Gogobole 4 Ravele 6	Ramantsha Gogobole Ravele			~
7.	Paving	Paving of road to kone Village	Ramantsha			✓
8.	Request	Request for Regional officess at Ramantsha (Tshihumbudzoni) Upgrading of tribal office at Sinthumule Tribal Rehabilitation of road from high school into the village				~

WARD 23 INTEGRATED DEVELOPMENT PLAN

NO	IDENTIFIED PRIORITY NEEDS	DISCRIPTION	LOCATION	2022/23	2023/24	2024/25	2025/26	2026/27
1.	Water	Planning						
2.	Boreholes	Planning	Magau Mandela					~
3.	Road	Tar road	Madombidzha zone 2					1
4.	Apollo lights	Planning	Madombidzha zone 1 and 2 Magau Tshikhwani			✓ ✓		
5.	Sanitation	Planning	Magau Madombidzha zone 1 and 2 Tshikhwani					×
6.	Electricity	Planning	Madombidzha zone 1 and 2					×

WARD 24 INTEGRATED DEVELOPMENT PLAN

NO	IDENTIFIED PRIORITY NEEDS	DISCRIPTION	LOCATION	2022/23	2023/24	2024/25	2025/26	2026/27
1.	Water		Ward 24					
2.	Electricity	Electrification	Muduluni Block f and Madabani					~
3.	Sanitation		Madodonga Ward 24 Madabani Muduluni					~
4.	Houses	RDP houses	Ward 24					~
5.	Street	Street grading and refill road	Ward 24			V		
6.	Project	LED project	Ward 24					~
7.	Road	Muduluni to Maebani road	Muduluni village					~

WARD 25 INTEGRATED DEVELOPMENT PLAN

NO	IDENTIFIED PRIORITY NEEDS	DISCRIPTION	LOCATION	2022/23	2023/24	2024/25	2025/26	2026/27
1.	Road	Access road , tar road	Makhitha to Muraleni& Midoroni to Midoroni clinic					<u> </u>
2.	Electricity	Electrification	Muraleni, Midoroni					✓
3.	Houses	RDP houses	Muraleni- 100 Makhitha -100 Maebane – 100 Midoroni -100					V
4.	✓ Bridge	High bridges	Maebane and Muraleni					~
5.	Clinic	Health care centre	Muraleni and Makhitha					✓ ✓
6.	Bridges	High bridges	Maebane and Muraleni					✓
7.	Toilets	Sanitation (toilets)	All villages					√
8.	Community Hall Fancing of Cementry RDP Houses Access road to Muraleni to Makhitha Access road Muraleni to Madabani Gravelling of new Stan Road	Community Hall Fancing of Cementry RDP houses Access road from Muraleni to Makhitha Access road Muraleni to Madabani Gravelling of New Stands Road	Muraleni					~
9.	Fancing RDP Houses and Sanitation	Fancing of Cementry RDP Houses and Sanitation	Maebani					✓

	Access road from Maebani to Madodonga Gravelling road from Mphaphuli Shop to Muduluni Graveling road and filling inside the road	Access road from Maebani to Madodonga Graveling road and filling inside the road				
10.	Apolo Light RDP Houses	Apolo Light RDP Houses	Midoroni		\checkmark	
	Gravelling and filing inside gravel	Graveling and filing inside				
	Road	gravel Road				
11.	RDP Houses	RDP Houses	Makhitha		✓	
	Apolo Light	Apolo light				
	Filling gravel Road	Filing gravel road				

Ward 26 Integrated Development Plan

No	Identified Priority Needs	Description	Location	2022/2024	2023/202 4	2024/2025	2025/2026	2026/2027
1	Electrifica tion And post connectio n	Electrification of new residential area and old	Zamenko mste Buysdorp/ Thalane Manavhel a Tshikhodo bo	~	•			

2	Apollo	Long and Bright	Manavhel	✓	\checkmark	✓	✓	\checkmark
	light	Apollo light	а					
			Tshikwara					
			ni					
			Buysdorp/					
			Thalane					
			Tshikhodo					
			bo					
			Zamenko					
			mste					
3	Fencing	Fencing of	Tshikwara	\checkmark				\checkmark
		graveyard	ni					
			Zamenko					
			mste					
			Buysdorp/					
			Thalane					
			Tshikhodo					
			bo					
4	Housing	RDP houses and	Tshikhodo					\checkmark
4	Tiousing	sanitation	bo					•
		Janitation	55			1	1	

			Manavhel a Zamensko mste				
			Buysdorp/ Thalane Tshikwara				
			ni				
5	Bus-Stop	Structure for bus- stop	Buysdorp/ Thalane				\checkmark
			Zamenko mste				
			Tshikhodo bo				
			Tshikwara ni				
6	Water	House to house water connection	Zamenko mste		~	~	
			Tshikhodo				

	bo		
	Manavhel a		
	Tshikwara ni		
	Buysdorp/ Thalane		

WATERVAL REGIONAL PRIORITY NEEDS

WARD 01 INTEGRATED DEVELOPMENT PLAN

NO	IDENTIFIED PRIORITY NEEDS	DISCRIPTION	LOCATION	2022/23	2023/24	2024/25	2025/26	2026/27
1.	Boreholes	Three additional boreholes	Mbokota Bokisi Shirley					~
2.	Electricity	At Shirley 50	Mbokota Bokisi Shirley Mbokota 70 Mbokota -100 households Bokisi-20 households					✓
3.	Paving	Paving of streets	The whole ward					~

4.	Culvert bridges	Bokisi to Mbokota 3, Mbokota 4 and Shirley 3 3 Grave yard fencing	Mbokota Bokisi Shirley Shirley- 2 Mbokota-4 Bokisi-1			×
0.						
6.	Borehole	Three additional boreholes for the whole ward	ward			~
7.	Electricity	Electricity				Ý
8.	Paving	Paving of streets for the whole ward	Shirley, Mbokota and Bokisi			Ý
9.	Culvert Bridges	Bridges	Bokisi to Mbokota 3, Mbokota 3, Mbokota only 4 and Shirley 3			Ý
13.	Housing and sanitation	Housing and sanitation	Shirley-50 Mbokota -100 Bokisi- 60			Ý
15.	Graveyard	Graveyard fencing	Shirley-1 Mbokota-1 Bokisi-1			V
16.	High Mast	High mast/apollo lights	Shirley- 2 Mbokota-5 Bokisi-2			V
17.	Sport and recreational facilities	Sports facility	Mbokota-1 Shirley -1			~
18.	Communication Network	Communication network	1 whole ward			Ý

20.	Agriculture	Agriculture	Shirley			~
						l
						l

WARD 02 INTEGRATED DEVELOPMENT PLAN

NO	IDENTIFIED PRIORITY NEEDS	DISCRIPTION	LOCATION	2022/23	2023/24	2024/25	2025/26	2026/27
1.	Waterval sports facility	Continuation of the sports facility	Waterval					
2.	Internal Streets	gravelling of streets	Section B Njhakanjhaka Mabedengwa Waterval Mabobo Shikuhele Section B Njhakanjhaka Mabedengwa Waterval Mabobo Shikuhele Mingaard to Mahonisi Section B			✓		
3.	Road	Ring road and a tar road Njhakanjhaka						√
4.	Traffic circle	Elim fourways	Elim					×
5.	Streets/ Apollo lights	10 High masks Streets light	Rivoni T junction Section B Waterval Mabobo Mhingari Mabedengwa Shikuhele			· · ·		

6.	Road	Ring Road				~
7.	Bridges	Bridges	Bridges to Mingaard, Tsakani School and Stadium to Mahonisi and Bra khubsa (Makhongele			
8.	Apollo lights	Apollo lights	Mahonisi Njaka-njaka Makhongele Section B Mingaardt Maboho		✓	
9.	Borehole	Fixing of boreholes and building or construction of a new resevoir	Mahonisi Njaka-njaka Makhongele Mingaardt Maboho			×
10.	Elecricity	Changing of old electrictypoles in section B	Mahonisi			~

11.	Fencing of grave yard	Fencing of graves elim and watervaal	Elim watervaal		~	
12.	Bushcutting	Bushcutting of Streets on all areas of Section B	Mabedengwa, Mingaardt Maboho Makhongele			~
13.	Library	Library	Maboho Njaka-Njaka Mingaardt Makhongele Mahonisi Section Mabedengwa Shikuhele			~
14.	Paving	Paving of Grave and Road Waterval and fancing, Toilet and Water	Maboho Njaka-njaka Mingaardt Makhongele Mahonisi Shikuhele			~

15.	RDP Houses	139 which is 15 for 9 areasat the ward	Whole Ward			~
16.	Boreholes	18 new boreholes Reservoirs 10 which is per ward	Whole ward			×
17.	Electricity	New connection 150 house houlds	Mabedengwa Shikuhele Makhongele Njhakanjahka Nkukwani			~
18.	Changing of old poles	Changing of old poles and system or arrangement of lines at Mahonisi waterval Section B	Mahonisi waterval section B			~
19.	Sanitation	Sanitation Maintenance (Mahonisi Section Band Mingard and Waterval flood line and Tsakane	Mahonisi Waterval section B and Tsakani A			×

20.	ROADS AND STREETS	Mingard to Mahonisi access ring road from Waterval main road via Mingard to true life church(paving or tar road with storm water bridge needed) Paving or tar mahonisi m,ain street from elim hospital old gate or vickys driving school via busy corner to Waterval Access road Mabedengwa from elim hall to Rivoni paving or tar road with storm water bridge. Makhongele access road from mpapele via makhongele grave yard via main elim grave yard (Mazwokele) road from elim to Giyani road Paving and clearing and gravelling of all streetsof ward 2 Maintenance of floodline and Tsakane strees at Waterval section A for ward 2				
21.	Graveyard fencing	Graveyard fencing and building of toilets abd water system at elim makhongele graceyard and Njhaka-nhjaka community graveyard				~
22.	High Mast	18 high mast or appolo lights Streets lights	Whole Ward Waterval Mahonisi and Waterval mingaad township		~	

23.	Recreational Fcaility	Library				\checkmark
24.	Bridges	Storm water bridges for the				\checkmark
		followingareas Mingard one from Mingaad to				
		Mahonisi				
		Mahonisi one from mahonisito				
		Waterval clinic Pastral to magulule				
		Mabedengwa two between elim				
		hall and mabedengwa ground and				
		from mabedengwa rivoni Magalule/mutonga tinghitsi-				
		mabogo street				
		Makhongele to elim Mission one storm water bridge				
25.	Electrification	Electrification of mabdengwaand	Mabedengwa			✓
		makhongele	Makhongele			

WARD 05 INTEGRATED DEVELOPMENT PLAN

NO	IDENTIFIED PRIORITY NEEDS	DISCRIPTION	LOCATION	2022/23	2023/24	2024/25	2025/26	2026/27
1.	Road	Tar road , tar road 3830	Masethe, Tshivhuyuni to mpofu, Lemana, Riverplaats to Mbokota and Rivoni to Mabidi , Magangeni					~
2.	Water and Sanitation	Borehole	All villages Riverplaats					~
3.	Electricity	Extension of electricity	Magangeni Shisalela-45, Magangeni Shihlobyeni- 16, Mulima-75 Riverplaats 25					· ·
4.	Fencing	Graveyard fencing	Masethe, Manyima, Lambani, Riversplaats, Magangeni, Mulima, Ramaru					×
5.	Community hall		All villages					✓
6.	RDP Houses		Magangeni					~
7	Sports Ground		Magangeni					√
8.	Apollo Lights		Magangeni			✓		
9.	Water	Boreholes Maintanaince	Mulima Manyima Masethe Riverplaats Magangeni					~
10.	Road	Tar/ Paving	Lemanato Mbokota D3830 Tshivhuyuni to Mulima Tshivhuyuni to Manyima					~
13.	Sanitation	Toilets	Lemana to Mbokota D3830 Tshivhuyuni to Mulima Tshivhuyuni to Manyima Masethe					×
14.	Electricity	Connection	Lemana to Mbokota					\checkmark

			m 1 · 1 · · M 1·	1	1		
			Tshivhuya to Mulima				
			Manyima masethe				
15	Community Hall	Community Hall	Ward		-		
15. 16.		Apollo lights	ward			✓	
16.	Apollo Lights Stadium	One village Grading	Magangeni			•	 ✓
17.	Stadium	One vinage Grading	Riverplaats				v
			Masethe				
			Manyima				
			Mulima				
18.	Clinic	Clinic	Magangeni				\checkmark
10.	Clinic	Chine	Masethe				•
			Ramaru				
19.	Health Centre	Ems	Mulima				✓
20.	Police Station	Satelite	Ramaru				✓
21.	Streets	Grading and Gravelling	ward				
22.	Health Service	Clinic	Magangeni				✓
22.	ficulti bervice	Ginne	Mulima				
		EMS					
23.	Education	Additional class room and	Mulima				✓
		renovations	Masethe				
			Manyima				
24.	Sanitation	Toilets	Mulima				✓
			Masethe				
			Manyima				
25.	Communiation	Cellular Network	Riverplaats				✓
			Masethe				
			Manyima				
26.	Office Space	Tribal Office	Nthabalala				✓
			Mulima				
			Nkhentsani				
			Njhakanjhaka				
27.	Agriculture	Irrigation Scheme	Masethe				\checkmark
			Manyima				
			Mulima				
			Magangeni				
28.	Projects		All villages		+		✓
29.	Bridges	High bridge	Magangeni	1	1		\checkmark
30.	Culvert bridges	Magangeni to Riveplaats	Magangeni				✓
		Riverplaats to Mbhokota 4					
		Masethe to Manyima					
			Riveplaats				
			*				
			Masethe				

31. Houses 10500 houses All villages	✓	
--	---	--

WARD 11 INTEGRATED DEVELOPMENT PLAN

NO	IDENTIFIED PRIORITY NEEDS	DISCRIPTION	LOCATION	2022/23	2023/24	2024/25	2025/26	2026/27
1.	Tar roads and culvert bridges	Tar roads	Mashamba post office to Wayeni clinic to					~
			Mahatlani road to					
			Bungeni ,Gombiti to Mashamba					
2.	Water	Boreholes, reservoir	Tshikumbu,					✓
4.	Watch	and extension of pipes	Wayeni,Mufeba,Riversdal					
		und extension of pipes	e, Mashamba, Thondo and					
			Lada					
3.	RDP houses & Toilets	Houses and toilets	Wayeni(100) Mufeba(80)					✓
			Riversdale (70) and					
			Mashamba(40)					
			Tshiitwa A&B(70)					
			Tshikumbu(30) Lada					
			A&B(60)Masirivha(30)					
4.	Electricity	New residential and	Wayeni, Mufeba,					\checkmark
		post connection	Tshivhangani, Riversdale,					
			Mashamba and Tshikumbu,					
			Gwenukwenu					
5.	Schools	Renovation, Extension	Matoandzie Primary					√
0.	beneous	of classrooms and New	school and Wayeni					
		buildings	Primary					
		5	school,Ndalamo,Mufeba					
			Primary					
6.	Graveyard fencing	Fencing	Wayeni,Mufeba,					✓
			Riversdale,Bushy					
			park.Mashamba					
7.	Sports facility	Upgrade	Mashamba sports Ground					\checkmark

			and Tshivhangani				
8.	Upgrading of Mashamba Tribal office		Mashamba				✓
9.	Refuse removal	10 skip bins	All villages		✓		
10.	Housing	Houses	Mashamba Tshivhangani Mufeba Wayeni				×
11.	Graveyard	graveyard	Riversidale Tshivhangani Mashamaba Mufeba				×
12.	Communication network	Communication Network	Mashamba Mufeba Tshivhangani Wayeni				
13.	High mast	High Mast	Wayeni Tshivhangani Mufeba Mashamba Riversdale Lada Masirivha Thondo		×		
14.	Community hall	Community hall	Mashamba Wayeni Tshivhangani Mufeba			~	

WARD 12 INTEGRATED DEVELOPMENT PLAN

NO	IDENTIFIED PRIORITY NEEDS	DISCRIPTION	LOCATION	2022/23	2023/24	2024/25	2025/26	2026/27
1.	Road	Phase 2	Ward 12					✓
		21 km						

2.	Water	Extension of pipe lines and drilling new boreholes	Muwaweni, Tshivhuyini, Mukondeni, Lusaka and Tswika				~
3.	Schools	Construction and renovation	Lishavhana secondary, Mainganya secondary, Tshikhuthula secondary, Mulinda Thavha Primary and Tshivhuyini Primary				4
4.	Health centre	Construction	Ward 12				~
5.	RDP houses and sanitations	600 600	Ward 12				\checkmark
6.	Electricity	Electrification	Luhofhe Muwaweni, Madadzhi, Tswika, Zama- zama, Lusaka and Mukondeni Makulana freedom park Tshivhuyuni lushaka slanger				~
7.	Graveyard fencing	Graveyard fencing	Makulana				✓
8.	Tar road phase 4	Tar road phase 4	Tshivhuyuni to mphage road				✓
9.	Clinic	clinic	Tshivhuyuni Makulana				✓
10.	Library	library	makulana				✓
11.	Water borehole, reservoir and taps	Water borehole, reservoir and taps	Lusaka Tshivhuyuni, Mukondeni, Makulana, Freedom park section				\checkmark
12.	Road and streets	Construction of Makulana to Riverplaast access road					✓
13.	Culvets	Slanger2,muwaweni 4, madadzhi 4,Tswika 2, Luhufhe 2, Tshivhuyuni 6 Makulana 4 Zamazama 2 Mukondeni 4					
14.	Swimming pool	Swimming pool	Makulana freedom park				\checkmark
15.	Apollo Lights	Apollo lights	All villages		\checkmark		\checkmark
16.	Farming Project Funding	Farming Project Funding	Makulana				~
17.	Archaar project	Archaar project	Zama-Zama				✓
18.	RDP Houses	RDP Houses	All villages				\checkmark

19.	Health Centre	Health Centre	Mukondeni			✓
20.	Sports Ground	Sports Ground	Zama-Zama			\checkmark
21.	Sports Ground	Sports ground	Tswika			\checkmark
22.	Network Tower	Network Tower	Makulana Tshivhuyuni Muwaweni			✓
23.	Graveyard fencing	Graveyard fencing	Luhufhe			√
24.	Clinic	clinic	Luhufhe			✓
25.	Grading of road	Grading of road	Slanger			\checkmark
26.	Extention electricity	Extention electricity	Madadzhi			\checkmark
27.	Lukhanyo food security project	Lukhanyo food security project	Makulana freedom park			✓
28.	Funanani drop in centre	Funanani drop in centre	Madadzhi			✓
29.	Agriculture 180 hectors	Agriculture 180 hectors	Madadzhi			\checkmark
30.	New borehole construction	New borehole construction	Madadzhi			\checkmark
31.	Apollo Lights	Apollo Lights	Slanger		✓	
32.	Road	A new submission of a new project by the name of Tshivhuyuni access road, the road will join from the community hall where the last phase ofhas ended and proceeding to the provincial road from mukondeni via tshitaleto morebeng, the kilometres for this portion is 4.7 km	Mokondeni			

WARD 13 INTEGRATED DEVELOPMENT PLAN

NO	IDENTIFIED PRIORITY NEEDS	DISCRIPTION	LOCATION	2022/23	2023/24	2024/25	2025/26	2026/27
1.	Water	Reticulation boreholes and tanks	All villages					~
2.	Roads	Regravelling of Maphanyi road and all graveyard road	Maphanyi and Chavani					4
3.	Fencing	Fencing of graveyards	Maphanyi and Chavani					~
4.	New construction	Construction of traditional authority	Chavani					~
5.	Roads	Tar road for 3km road	Masiza and Phandlula Busy Corner to Chabani graveyard,Mboweni to Maphanyi graveyard,Bandela via Xilumani P.school to tar road					
6.	Electricity	New Project	Woyoza and Xikuwani (Xilumani) Masekani(1000)			~		
7.	Housing and sanitation	500 Units and toilets	All villages					~
8.	Lights	High mast lights	All villages			~		
9.	Water	10 Boreholes 10 Tanks Stand and Reticulation	1 Masekani 2 Xinkuwani 1 DCC 1 Wisani 1 Xikhulu					~

10.	Electricity	1000 Units	1 Riverside 1m/ view Xikuwani (Xilumani) Masekani			×
11.	Roads	Paving of Roads	 From busy corner to chavani graveyards Mboweni to Maphanyi Graveyards Bandela via Xilumani P School to Tar Road Woyoza to Maurice Café From Tar Road to Masekani From Braish to Ramaroka From Chief Bokisi to Spaza From Tar Road to Chief Chavani Completion of Tar road from Nwaxinyamani to Bungeni 			
4.	Fencing	Fencing of graveyard	Chavani Maphanyi			\checkmark
5.	High Mast	Installation of High Mast-12 can cover ward	Throughhout the ward		<i>√</i>	
6.	RDP	500 RDP Houses	ward			\checkmark
7.	Sanitation	Toilets	Ward			✓

8.	Water	10 boreholes	1 masekani			✓
		10 tanks , stands and	X2 xinkuwani			
		reticulation	1 DCC			
			1 WISANI			
			2 XUKHULU			
			1 RIVERSIDE			
			1 Mountai View 1 Masiza			
9.	Electricity	1150 units	Xinkuwani- Xilumani			√
			Masiza			
			Masekani			
			DCC			
10.	Roads	PAVING OF ROADS	From busy corner to chavani graveyard			~
			Mboweni to Maphanyi graveyards			
			Bandela via Xialumani primary school			
			Woyoza to Maurice café			
			From tar road to masekani			
			Nyikos spaza to Mbhokota Lapeni			

	1	1	1			
			From bra ish to Ramoraka			
			From chief bokisi to spaza shop			
			Completion of tar road from nwaxinyamani to bungeni			
			Maphanyi primary school to ndhukwani street			
11.	Fencing	Fencing of graveyard	Phindlula			
			Maphanyi			
12.	High mast	High Mast installation- 14 can cover the ward	ward		\checkmark	

WARD 14 INTEGRATED DEVELOPMENT PLAN

NO	IDENTIFIED PRIORITY NEEDS	DISCRIPTION	LOCATION	2022/23	2023/24	2024/25	2025/26	2026/27
1.	Water	3 new boreholes	Makhome Skhunyane Nghonyama					~
2.	Roads	Stone blustering, gravelling from Bungeni to Bodwe and gradering from Nwaxinyamani to Bodwe and storm bridges for the whole ward	Bungeni to Bodwe and Nwaxinyamani to Bodwe					×
3.	300 Houses	300 RDP houses	N`waxinyamani Bodwe Bungeni					×
4.	500 Sanitation	sanitation	Bungeni Bodwe Nwaxinyamani					Ý
5.	Electricity	45 houses to be electrified	Ngonyameni					<i>✓</i>
6.	School	One new primary school	Nghonyameni					×

7.	Clinic	Establishment	Nwaxinyamani			\checkmark
8.	Water	4 new boreholes	Makhome Skhunyane Nghonyama Skhosana			~
9.	Roads	Upgrading of chavani- Bungeni road from gravel to tarred. 3 new ring roads from Nwaxinyamani to Tshivhade, from Mavhina to Bungeni and from nghonyana to R578 road. Street gradingfor the whole ward. Storm bridges for the whole ward				~
10.	RDP	300 RDP Houses	Nwaxinyamani Bungeni bodwe			~
11.	Sanitation	500 Sanitation	Bungeni Bodwe Nwaxinyamani			~

12.	Electricity	250 to be electrified	Skhosana			
13.	Networking	Installation of network to cover Nwaxinyamani and Bodwe	Bungeni Bodwe			
14.	Apollo Lights	Installation of Apollo lights	Bodwe Bungeni Nwaxinyamani		~	
15.	Grave yard and fencing	Fencing of 2 grave yard at Bungeni and Nwaxinyamani	Bungeni Nwaxinyamani			~
16.	School	One new primary School	Nghonyama			

17.	Clinic	Clinic	Nwaxinyamani			\checkmark
18.	Water	Fully equipped 8 new elecrifed boreholes and bulk water reticulation, also reservoirs for Makhomeand skhunyani	Makhome Skhunyani Nghonyana Skosana nwaxinyamani			~
19.	Roads	Upgrading of chavani – bungeni road and Bungeni – Mashau road bodwe (D3749) from gravel to tarred . 3 new ring roads , from Nwaxinyamani to tshivhande, from mavhina to bungeniand from nghonyama to R578 road . streets grading, storm water bridges for the whole ward	Bungeni Mashau Bodwe Nwaxinyamani			~
20.	Houses	300 RDP Houses	Mashau Nwaxinyamani Bungeni			~
21.	500 Sanitation	500 sanitation	Mashau Bodwe Nwaxinyamani Bungeni			~

22.	Electricity	350 househoulds to be electrified	Skosana			
23.	Networking	Installation of network to cover Nwaxinayamani and Mashau bodwe	Mashau Bodwe and nwaxinyamani			×
24.	Apolo lights	Installation of 57Apolo lights	Mashau Bodwe and nwaxinyamani Bungeni		~	
25.	Grave yard	Fencing of existing graveyards including sanitation and equipped boreholes, fencing of new grave sites	nwaxinyamani Bungeni			~
26.	School	One new primary school renovation of Tshivhade primary school	Nghonyama Mashau Bodwe			~

27.	Clinic	Establishment of a new cliniat Nwaxinyamani mobile clinics	Nwaxinyamani Nghonyama			~
28.	Recreational facility	Establishment of a recreational facility	ward			~
29.	Library	Establishment of Library	Mashau Bodwe			~

WARD 15 INTEGRATED DEVELOPMENT PLAN

NO	IDENTIFIED PRIORITY NEEDS	DISCRIPTION	LOCATION	2022/23	2023/24	2024/25	2025/26	2026/27
1.	Water	Drilling of boreholes and dams	Mpheni , Vari and Valdezia					~
2.	Road and Bridges	Regravelling of street and paving of main streets	Mpheni, Mpombho and Vari					~
3.	fencing	Fencing of 3 graveyards	Mpheni, Vari and Mpombho					~

4.	Housing and sanitation	RDP houses and toilets	Mpheni, Vari and Valdezia			~
5.	Street lights and pole lights	Light from Elim to LLT road and Elim to Thoyandou	Mpheni			✓
6.	Community Hall and Tribal sub-office	Community hall with sub- offices	Mpheni			✓
7.	Electrification	House connections	Mpheni A Riverside			~
8.	Tar road xitasini Jinoheni					 ✓
9.	Pavement	Pavevement from fourway to clinic via Maboho section, murimisi dam Rixile church, nkhensa cp school to Rivubye high school				~
10.	Pavement	Pavement fromxikopoza, mpombho to xibovangoni.				V
11.	clinic	clinic				 ✓
12.	Calvetes	Calvetes from mohamu at murimisi dam jiloheni				~
13.	Fencing of graveyard	Fencing of graveyard	Xitasini			~
14.	Sports facilities	Sports Facilities				\checkmark

15.	Regravelling of Mahamu to Mambedi road	Regravelling of Mahamu to Mambedi road				\checkmark
16.	Elecrticity	Electrification of 96 households, khomanani, jovoneni and mpompho				×
17.	Attend electric outrage at Valdedzia	Attend electric outrage at Valdedzia				~
18.	Boreholes	Drilling of 2 boreholes	Magalule			√
19.	Paving	Paving of Main street from Tinghitsi to Elim Motel	Magalule			√
20.	Fencing	Fancing of Graveyard	Magalule			~
21.	Bridges	Construction of three small Bridges	Magalule			√
22.	Appolo lights	Apollo Lights	Magalule		~	

WARD 16 INTEGRATED DEVELOPMENT PLAN

NO	IDENTIFIED PRIORITY NEEDS	DISCRIPTION	LOCATION	2022/23	2023/24	2024/25	2025/26	2026/27
1.	Roads	Acess Tar road to grave yard	From Phadziri to Waterval Graveyard Mulweli, Hlalelani ,Khomanani section,Sectin C,Old age ring road(road paving)					
2.	Water	Reservoir and extension of pipe lines and sewerage	Khanyisa , Rixile Section C, Shikuhele Vhutuwangadzeb u Makhakhe					×
3.	Electricity	Electrification of street lights and apollo lights	Shikuhele Khamusi Vhutuwangadzeb u					×
4.	Toilets		Waterval graveyard					×
5.	Fencing	Grave yard fencing , parking in graveyard and toilet in graveyard	Waterval graveyard					~
6.	Hall	Mini hall	Makhakhi					~
7.	Paving	 Paving of Khomanani Section Street 5 km Paving of Section C Streets 	Watervaal					<i>√</i>

					T	
		3.Paving of Old age Ring Road				
		4.Manyaleti Boti Sam street				
		5. Graveyard Road				
		6. Bridge at Mulweli				
8.	Paving	Paving of Mulweli Road	Makhakhe			✓
9.	Houses	RDP	Ward			✓
10.	Opening of New Stand	Opening of New Stand	Shikuhele Khamusi Vhutuwangadzeb u			~
11.	Vip Toilets	Vip Toilets				✓
12.	Bridge	Bridge	Bridge to Primary school section at Vhutuwangadzeb u			~
13.	RDP Houses	Makhakhi 30 units Khamusi 30 units Vhutuwangadzebu 30 units Shikuhele 10 units	Makhakhi Khamusi Vhutuwangadzeb u Shikuhele			~
14.	Bridges and Culved bridge	Makhakhi 2 bridges Khamusi 2 bridges Vhutuwangadzebu 2 bridges	Makhakhi Khamusi Vhutuwangadzeb u			×
15	Storm Drainage water	Waterval Khanyisa section Khomanani Rixele Section C Manyeleti	Waterval Khomanani Manyaleti			~
16.	Apolo Lights	Khanyisa 2 2				✓
17.	Streets	Rehabilitation for Waterval Streetsin bad condtions				\checkmark
18.	Paving road	Paving road mulweli Primary School via Jekkie Supermakert				\checkmark
19.	Street lights	Street lights at the main roads				✓
						✓

WARD 18 INTEGRATED DEVELOPMENT PLAN

NO	IDENTIFIED PRIORITY NEEDS	DISCRIPTION	LOCATION	2022/23	2023/24	2024/25	2025/26	2026/27
1.	Houses	RDP	Muila and Thondoni					
2.	Water	Borehole	Muila and Thembisa					\checkmark
2	Planted alter		Mada and					1
3.	Electricity		Mphagi					v
4	Community Hall		Pfananani					1
4.			Fidildill					v
5.	Grading of Streets		All Wards					✓
6.	Sanitation	Toilets	Donkerhoek					√

WARD 19 INTEGRATED DEVELOPMENT PLAN

NO	IDENTIFIED PRIORITY NEEDS	DISCRIPTION	LOCATION	2022/23	2023/24	2024/25	2025/26	2026/27
1.	Water	Borehole	Nthabalala,Mathuli					✓
			A&B,Munzhedzi,Mailasko					
			p,Kanana-					
			Luvhalani,Vleifontein					
2.	Grading of streets	Villages	Nthabalala,Mathuli					\checkmark
			A&B,Munzhedzi,Mailasko					
			p,Kanana-					
			Luvhalani,Vleifontein					
3.	Housing and sanitation	RDP toilets	Nthabalala,Mathuli					\checkmark
			A&B,Munzhedzi,Mailasko					
			p,Kanana-					
			Luvhalani,Vleifontein					
4.	Sports creation	Foot ball and athletic	Nthabalala,Mathuli					\checkmark
			A&B,Munzhedzi,Mailasko					
			p,Kanana-					
			Luvhalani,Vleifontein					
5.	Tribal offices and a community hall		Ward 19					✓
6.	lights	High mast lights	Nthabalala,Mathuli			✓		

1			40004		1	1	I
			A&B,Munzhedzi,Mailasko				
			p,Kanana-				
			Luvhalani,Vleifontein				
7.	Recrational facility	Community Hall	Nthabalala,Mathuli				✓
			A&B,Munzhedzi,Mailasko				
			p,Kanana-				
			Luvhalani,Vleifontein				
8.	Water	Boreholes	Water		,		✓
9.	Apollo Light	5 Villages +	Nthabalala		~		
		Vleifountein	Mathuli A & B				
			Manzhedzi				
			Mailaskop				
			Kanana-Luvhaha				
			Vleifountein (Ward 19)				
10.	Graveyard	Fencing	Nthabalala				~
			Mathuli A & B				
			Manzhedzi				
			Mailaskop				
			Kanana-Luvhaha				
11.	Granding of Streets	Grading					✓
11.	Granding of Streets	Grading	Mathuli A & B				v
			Manzhedzi				
			Mailaskop Kanana-Luvhaha				
			Vleifountein (Ward 19				
	Housing and Sanitation	RDP houses and Toilets	Nthabalala				✓
12.	Housing and Sanitation	RDP houses and Tonets	Mathuli A & B				v
12.			Manzhedzi				
			Mailaskop				
			Kanana-Luvhaha				
			Vleifountein (Ward 19)				
13.	Sports Recreation	Grading	Nthabalala				\checkmark
10.	sporto neoroadon	ar uning	Mathuli A & B				
			Manzhedzi				
			Mailaskop				
			Kanana-Luvhaha				
14.	Tribal Office	Building	Nthabalala				\checkmark
15.	Hall	Building	Nthabalala				\checkmark
			Mathuli A & B				
			Manzhedzi				
			Mailaskop				
			Kanana-Luvhaha				
16.	Electricity	New Connections and	All Villages		1		\checkmark

		post connections of elecricity				
17.	Graveyard	Fencing Construction	Mudzhedzi Maila Mathuli A Kanana Luvhaha			~
18.	Office Space	Construction of Tribal office	Nthabalala Thondoni			~
19.	Health Services	Mobile Clinics	Mudzhedzi Maila Kanana Luvhana			~
20.	Elecrticity	New Connection 40 househoulds Post Connection 34 househoulds	Maila			√
21.	Electricity	New Connection 27 house houlds Post Connection 8 house houlds	Mudzhedzi			~
22.	Nthabalala	New Connection 0 Post Connection 5 househoulds	Nthabalala			~
23.	Mufunzi or Mathuli B	Post Connection 6	Mufunzi			✓
24.	Magobo	Post Connection 2 househoulds	Nagobo			~
25.	Kanana New Stands	New connection 53 househoulds	Kanana			~
						\checkmark

WARD 20 INTEGRATED DEVELOPMENT PLAN

NO	IDENTIFIED PRIORITY NEEDS	DISCRIPTION	LOCATION	2022/23	2023/24	2024/25	2025/26	2026/27
1.	Road	From R36 to Muila and Thondoni Upgrade of Joe Slovo Street	Kwaaidraai, Muuoni and Thothololo					✓
			Vleifontein					
2.	Multi –sport facility	Renovation of tennis court, poles and markings baseball, netball and volleyball.	Vleifontein					✓

		Upgrade of and Samson Phophi stadium				
3.	Fencing of graveyard	New developed area	Tshathogwe			~
4.	Electricity	New developed area	Mavhugeni and Muananzhele			\checkmark
5.	Stadium	Upgrading of Vleifontein Stadium phase 3	Vleifontein			✓
	Tennis Court	Renovation of tennis court				
	Paving	Paving of graveyard from the tar road				
	Houses	RDP Houses				
	Bus stop	Upgrading of bus stop				
	Apollo Lights	Installation of three Apollo lights				
6.	Sanitation	100 Toilets	Mavungeni			~
7.	House	RDP Houses	Mavungeni			✓
7. 8.	Electricity	Extension of electricity	Mavungeni			✓ ✓
9.	Apollo Lights	Three Apollo lights	Mavangeni			✓ ✓
10.	Road	Tar road from Ben lavin Road to N1	Muananzhele			~
11.	Sanitation	100 Toilets	Muananzhele		1	✓
12.	Graveyard	Fencing of graveyard	Muananzhele			✓
13.	Electricity	Electrication of extension 2	Muananzhele			 ~
14.	Apollo Lights	3 Apollo lights	Muananzhele			✓
15.	Graveyard	Fencing graveyard	Tshathogwe			✓
16.	Boreholes	Drilling of 3 boreholes and reticulation	Tshathogwe			✓

17.	House	RDP Houses	Tshathogwe			✓
18.	Sanitation	100 Toilets	Tshathogwe			✓
19.	Apollo lights	4 Apollo lights	Tshathogwe			✓
20.	Boreholes	Drilling of 3 boreholes and reticulation	Mutholini Village (N1 Mpofu)			Ý
21.	Graveyard	Fencing of graveyard	Mutholini Village (N1 Mpofu)			×
22.	Houses	50 RDP House	Mutholini Village (N1 Mpofu)			✓
23.	Sanitation	50 Toilets	Mutholini Village (N1 Mpofu)			×
24.	Electricity	Electrication of plus or minus 700	Mutholini Village (N1 Mpofu)			✓
25.	Boreholes	Drilling of 3 bohreholes of reticulation of pipeline	Nkomati village			✓
26.	Houses	RDP Houses	Nkomati village			¥
27.	Sanitation	50 Toilets	Nkomati village			√
28.	Apollo	3 Apollo lights	Nkomati village		~	
29.	Road	Road from R36 to Muila Thondoni	Kwaaaidrai village			×
30.	Graveyard	Fencing of graveyard	Kwaaaidrai village			¥
31.	Apollo	3 Apollo lights	Kwaaaidrai village		~	
32.	Sanitation	100 toilets	Kwaaaidrai village			✓
33.	Houses	100 RDP Houses	Kwaaaidrai village			✓ ✓
34.	Community Hall	Community hall	Kwaaaidrai village			Ý
35.	Library	Construction of community around Muila tribal council	Kwaaaidrai village			×
36.	Road	Tar road from R36 to	Muumoni			✓

		Muila Thondoni	village			
37.	Graveyard	Fencing of graveyard	Muumoni			\checkmark
			village		 	
38.	Apollo lights	3 Apollo lights	Muumoni	\checkmark		
			village		 	
39.	Sanitation	100 toilets	Muumoni	\checkmark		✓
			village			
40.	Community Hall	Construction of	Muumoni	\checkmark		
		community hall around	village			
		Muila tribal				
41.	Road	Tar road from R36 to	Thothololo	\checkmark		
		Muila Thondoni	village			
42.	Graveyard	Fencing of graveyard	Thothololo	✓		
			village			
43.	Apollo lights	3 Apollo lights	Thothololo	✓		
			village			
44.	Sanitation	100 toilets	Thothololo	✓		
			village			
45.	Houses	100 RDP Houses	Thothololo	√		
			village			
46.	Community hall and stadium	Construction of	Thothololo	√		
	, i i i i i i i i i i i i i i i i i i i	communityhall and	village			
		stadiumaround muila	0			
		tribal council				
47.	Electricity	Electrification of	Thothololo	√		
	-	extension 2	village			

WARD 31 INTEGRATED DEVELOPMENT PLAN

NO	IDENTIFIED PRIORITY NEEDS	DISCRIPTION	LOCATION	2022/23	2023/24	2024/25	2025/26	2026/27
1.	Valdezia tar road phase 02		Valdezia					\checkmark

2.	Water shortage to all wards		Mashau, valdezia and Makwatambani			4
3.	Internal streets in all wards	Gravelling	All villages			✓
4.	Community hall and sports Centre hall (Kwayimani)		Kwayimani			~
5.	Clinic at Valdezia		Valdezia			✓
6.	Farming Projects in all villages		Valdezia, Mashau, Makwatambani			\checkmark

LUVUVHU REGIONAL PRIORITITY NEEDS

WARD 03 INTEGRATED DEVELOPMENT PLAN

NO	IDENTIFIED PRIORITY NEEDS	DISCRIPTION	LOCATION	2022/23	2023/24	2024/25	2025/26	2026/27
1.	Road	Tarred roads	Marundu to 15 Sal Military Base					~
2.	Water	Crisis of water	Tshivhazwaulu, Codesa, Muungamunwe, Dambuwo and Luthena					×
3.	Houses	RDP	Muungamunwe, Tshivhazwaulu, Codesa, Mutsindoni, Mashamba and Luvhalani					×
4.	Electricity	Electrification	Dombuwo, Muungamunwe, Ndamuleleni and Hamangilasi					V
5.	Schools	Building for a clinic and a library	Tshivhazwaula and ha- Mutsha tribal					~
6.	Roads	Construction of Dambuwo-Muthugana access Road	Dambuwo-Mathugana					~
7.	Refuse Removal	Establishment of drop in zone for refuse	Mathugana Village					~

8.	Electricity	High mast (Apolo	Pfumbida 15		✓	
		lights)	Muungamunwe1			
			Mashamba-Magiledzhi 2			
			Codesa 1			
			Tshivhazwaulu1			
9.	Electricites	Electrification of	Dambuwo 1 Tsianda-mashamba150			✓
9.	Electricity	villegers	Muungamunwe 1523			v
		villegers	Mathugana 400			
			Dambuwo 300			
10.	Water	Reservoir, boreholes	Muungamunwe			✓
10.	Water	and reticulation	Mashamba-magiledzhi			Ť
		and reticulation	Codesa			
			Tshivhazwaulu			
			Dambuwo			
11.	Roads	Grading (gravelinf of	All villagers			√
		streets)				
12.	Culverts bridges	Installation of culverts	Muungamunwe 10			\checkmark
		bridges	Mashamba-magiledzhi 3			
			Codesa 1			
			Tshivhazwaulu8			
			Dambuwo 4			
13.	Graveyard	Fencing of graveyard	Dambuwo			✓
			Muthagana			
14.	Houses	Building of RDP Houses	Mashamba 50			✓
14.	liouses	building of KDF Houses	Magiledzhi 50			·
			Khwekhwe 20			
			Lufhena 40			
			Pfimbida40			
			Sanzhe 40			
			Makohe 40			
			Mangilasi 100			
			Dambuwo 100			
			Thondoni codesa 50			
15.	Clinic	Building of primary	Pfimbida			✓
16		health care clinic	Tshivhazwaulu			
16	Sport ground	Opening of soccer ground	Pfimbida 1 Dambuwo 1			\checkmark
17.	Fence	Rehabilitation of 15 SAI	Muungunwe mangilasi			✓
1/.	rence	Military	Muungunwe mangnasi			Ŷ
18.	Elecricity	20Kw household new	Pfimbida village			√
	-	stand electrification (-			
		800)				

19.	Water	Households water	Pfimbida village		~
20		pipes			
20.	Bridge	Main road bridge	Ha- Mutsha main road to		V
		between pfimbida	military base		
		village and ha			
		Rambuda spaza shop	Bridge-pfimbida village (
			pedestrian bridge)		
21.	Clinic	Primary health Care	Pfimbida village		\checkmark
		clinic	U U		
22.	Sports ground	Soccer sports ground	Pfimbida village		✓
23.	Dumping Bin	X2 Refuse Dumping Bin	Pfimbida village		✓
24.	Road and street	Grading of our street	Pfimbida village		\checkmark
		and road	U U		
25.	Fence	15 SAI Military base			\checkmark
		fence			
26.	Street light	25x Solar street lights			✓

WARD 04 INTEGRATED DEVELOPMENT PLAN

NO	IDENTIFIED PRIORITY NEEDS	DISCRIPTION	LOCATION	2 0 2 2 / 2 3	2023/24	2024/ 25	2025/26	2026/27
1.	Road	Bus and taxi roads	Koporasi to Madangani	0				~
2.	Two Reservoirs	Construction of water reservoir	Mangilasi village Matidza village					~
3.	Multipurpose Centre	Community hall Library Theatre Sports ground	Edson Nesengani Ground					×
4.	appollo lights	Installation of pole lights	Ramukhuba		√			 ✓
5.	Irrigation scheme	Revitalization of irrigation scheme	Nesengani scheme A, B1,B2, and C					√
6.	Shopping mall	Construction of a shopping a mall	Mukondeleli village					\checkmark
7.	Ramukhuba community hall Graveyard fencing	Ramukhuba community hall Graveyard fencing	Ramukhuba Village					\checkmark

	Elecrtification for 1500 houses	Elecrtification for 1500 houses				
	200 RDP Houses	200 RDP Houses				
	400 RDP Toilets	400 RDP Toilets				
	Street gravelling at Ramukhuba	Street gravelling at Ramukhuba AB,and C				
	AB,and C	We need 4 water tanks				
	We need 4 water tanks	Weare in need of four (4) access bridges				
	Weare in need of four (4) access	Access bridge from Maanodivhambele				
	bridges	project to Dambuwo				
	Access bridge from Maanodivhambele	Access bridgefrom Maanodivhambele				
	project to Dambuwo	project to Musanda Ha-ramukhuba.				
	Access bridgefrom Maanodivhambele	SAccess bridgefrom Maanodivhambele				
	project to Musanda Ha-ramukhuba.	project to Musanda Ha-ramukhuba.				
	Small bridge between Tshivhazwaulu	Small bridge between Tshivhazwaulu				
	primary school and Ramukhuba	primary school and Ramukhuba				
	graveyard	gravevard				
	Small bridge next to levuvhu daycare	Small bridge next to levuvhu daycare				
	centre	centre				
	Small bridge from Ramukhuba C to	Small bridge from Ramukhuba C to				
	Dambuwo	Dambuwo				
	We are in need of 5 boreholes at	We are in need of 5 boreholes at				
	Ramukhuba AB, and C	Ramukhuba AB, and C				
	· ·					
	We are in need of High mast street	We are in need of High mast street lights				
	lights	We in need of Pavement road on the				
	We in need of Pavement road on the	access road from Dambawo to				
	access road from Dambawo to	Tshivhazwaulu primary School and go via				
	Tshivhazwaulu primary School and go	musanda Ha- Ramukhuba to Noria				
	via musanda Ha- Ramukhuba to Noria	Mabasa				
	Mabasa					
	Ramukhuba sport Centre					
		Ramukhuba sport Centremall bridge				
8.	Elecrification	Electrification	Tshifhefhe Village			✓
	Water	Water every housholds	-			
	Shopping MALL	MALL -next to Ndivheni Primary School				
	Access road	Access road to Mavikos to Tshifhefhe Via				
	Pavement	Dipeni				
	Street taps	Pavement of street or graveling				
	High Mast lights	Street Taps (Water)				
	Spots Centre	High mast lights				
	RDP Houses	Sports Centre				
	RDP Toilets	RDP Houses				
		RDP Toilets				
9.	Street	Street graveling and pavement	Fhedzisani Village			✓
<i>.</i>	Water	Water every house hold	i neuzisani vinage			-
	water	water every nouse nou				1

		DDD II		<u>т</u> т			1
1	RDP House	RDP House					
	RDP Toilets	RDP Toilets					
10	High mast lights	High mast lights		+			
10.	RDP Houses	RDP Houses	Mangilasi Village				\checkmark
	RDP Toilets	RDP Toilets					
	Water	Water every households					
	Soccer ground stand	Soccer ground stand					
	High Mast	High mast street lights from fruitsshopto					
		kolokoshani via Tshikovhani soccer					
		ground					
11.	Water	Water every households	Mukondeleli				\checkmark
	Electrification	Elecrification for 400 houses	Village				
	RDP Houses	RDP Houses	-				
	RDPToilets	RDP Toilets					
	High mast lights	High mast lights					
	2 Access bridges	2 Access bridges					
	Pavement	Pavement on access road from madangani					
		to Vuwani via mukondeleli					
12.	Street	Street graveling	Thondoni Village				✓
	RDP Houses	110 RDP Houses					
	RDP Toilets	250 RDP Toilets					
	Boreholes	2 Boreholes					
	Bridges	Two access bridges (Tribal office and					
	High mast-lights	Thondoni to Mukondeleli)					
	Pavement	High mast -lights					
		Pavement road from koporasi to Unarine					
		via Tribal office and Madangani.					
13.	Street	Street graveling	Dolodoli Village	+			✓
15.	RDP Houses	RDP House	Dolouon village				Ţ
	RDP Toilets	RDP Toilets					
	High Mast lights	High Mast lights					
	Borehole and water tanks	Borehole and water tanks					
14.	Pavement	Pavement road from koporasi to Unarine	Matidza Village	+			✓
14.	Recreational facility	via Tribal office and Tshino Clinic	matiuza village				¥
		Recreational facility					
	High mast lights Water						
		High mast lights					
	Community hall	Water taps every households					
	Access bridge	Community hall					
		Access bridge from Dutch Reformed					
15		church to Tshino Clinic	NY 100. 1 YV11	+			
15.	Pavement	Pavement on Ndiitwani Access road from	Ndiitwani Village			\checkmark	
	Water	Madandila to Ndiitwani scrapyard					
	High Mast lights	(Matamela)					
	Recreational Centre	Water tanks					

						-
	RDP Houses	High mast lights				
	RDP Toilets	Recreational Centre				
	Electrification	RDP Houses				
		RDP Toilets				
		Electrification for 900 households				

WARD 27 INTEGRATED DEVELOPMENT PLAN

NO	IDENTIFIED PRIORITY NEEDS	DISCRIPTION	LOCATION	2022/23	2023/24	2024/25	2025/26	2026/27
1.	Road	Tarring of road from Tribal office to graveyard and ha- Mutsha graveyard and Tsianda	Tsianda Mutsha					
2.	Water	Water maintenance	Ndamuleleni to tshipetawe					
3.	Library	Community library	Tsianda and ha- Mutsha					
4.	Bridges	Building of small bridges	Ha-Mutsha and Tsianda					
5.	Houses	300 RDP houses	Ha-Muhaveluwa and ha- Mutsha					
6.	Fencing	Fencing of all graveyards	Tsianda and ha- Mutsha					

WARD 28 INTEGRATED DEVELOPMENT PLAN

NO	IDENTIFIED PRIORITY NEEDS	DISCRIPTION	LOCATION	2022/23	2023/24	2024/25	2025/26	2026/27
1.	Bridge	Construction of a bridge at Lutanandwa River	Between Tshitavhadulu and Tshinganwe	~	~			
2.	Reservoir	Construction of a new reservoir	Maguvhuni at Matumba,Tshatsimba and Tshitavha					~
3.	Road	Tar road	From dipping tank to Tshitavhadulu					~
4.	Stadium	Stadium Construction						\checkmark
5.	Apollo lights							\checkmark

WARD 29 INTEGRATED DEVELOPMENT PLAN

NO	IDENTIFIED PRIORITY NEEDS	DISCRIPTION	LOCATION	2022/23	2023/24	2024/25	2025/26	2026/27
1.	Road	Tar road	Luvhalani to Dzananwa village					✓
2.	Electricity	Electrification in houses	Luvhalani Tsianda Mashamba					~
3.	Hump	Hump on R524 road	Mutsindoni Maswie					~
4.	Ground	Community play ground	Tsianda Mashamba					~
5.	Water	Borehole	Dzananwe					√
6.	Houses	Houses x15	Luvhalani village					√
7.	Toilets	Toilets x 15	Luvhalani village					√
8.	Borehole	borehole	Luvhalani village					√
9.	High mast	High mast	Luvhalani village					✓
10.	Paving	Paving main street	Luvhalani village					✓
11.	Houses	Houses x 12	Ludani Village					✓
12.	Toilets	Toilets x 15	Ludani village					✓
13.	Borehole	borehole	Ludani village					✓
14.	High mast	High Mast	Ludani village					✓
15.	Paving	Paving main street	Ludani village					✓
16.	Houses	Houses x 13	Maswie village					✓
17.	Toilets and water	Toilets x15 water	Maswie					✓
18.	High mast	High mast	Maswie village					✓
19.	Calvets	Calvets	Maswie village					✓
20.	Houses	Houses x10	Matavha village					✓
21.	Toilets and water	Toilets x13 water	Matavaha village					~
22.	Post connection	Post connection	Matavha village					✓
23.	High mast	High Mast	Matavha village					✓
24.	Houses	Houses x15	Mutsindoni village					✓
25.	Toilets	Toilets x 10	Mutsindoni village					~
	water	water						
26.	Boreholes	Boreholes	Mutsindoni village					✓
27.	High mast light	High mast light	Mutsindoni village			✓		
28.	Houses	Houses x 8	Dzananwa village					√
29.	Toilets	Toilets x 40	Dzananwa village					✓
30.	Borehole	borehole	Dzananwa village					√
31.	Elecrification	Electrification of 240 households	Dzananwa village					✓

32.	High mast light	High mast light	Dzananwa village	✓	
33.	Water	water	Dzananwa village		✓
34.	Houses	Houses x 13	Mashamba village		✓
35.	Toilets	Toilets x 13	Mashamba village		✓
36.	Borehole	Borehole	Mashamba village		\checkmark
37.	water	water	Mashamba village		✓
38.	Electrification	Electrification of 40 households	Mashamba village		\checkmark
39.	High Mast Light	High Mast Ligh	Mashamba village	✓	√
40.	Paving	Paving	Mashamba village		√
41.	Houses	Houses x 13	Magiledzhi village		✓
42.	Toilets	Toilets x 17	Magiledzhi village		√
43.	water	water	Magiledzhi village		✓
44.	Calvets	calvets	Magiledzhi village		✓

MUNICIPAL PRIORITY NEEDS ANALYSIS MATRIX 2023

NO	IDENTIFIED PRIORITY NEEDS	DISCRIPTION	LOCATION/WARDS	TOTAL NUMBER OF WARDS
1.	Water	Water reticulations, boreholes and reservoirs	1,2,3,4,5,6,7,8,9,10, 11,12,13,14,15,16, 17,18,19,20,21,22,23,24,26,27,28,29, 30,31,32,33,34,35,36,37,38	38
2.	Electricity	Electricity households connections	1,2,3,4,5,6,9,10,11,12,13,14,15,17,18, 19,20,21,22,23,24,25,26,29,30,32,34, 35,36,37,38 NB (MOST OF THESE WARDS/ VILLAGES ARE IN THE ESKOM LISENCE AREAS)	30
3.	Sanitation	Sewerage and VIP toilets	1,2,3,4,5,6,7,9,10,11,12,13,14,15,16,1 7,18,19,20,21,22,23,24,25,29,30,32,3 3,34,36,37,38	32

4.	Roads/Bridges	Access roads and Stormwater	1,2,3,4,5,6,7,8,9,10,11,12,13,14,15,16, 17,18,19,20,21,23,24,25,27,28,29,30, 31,32,33,34,35,36,37,38	36
5.	Graveyard fencing	Fencing construction	1,2,3,4,5,6,7,8,9,10,11,12,13,14,15,16, 17,19,20,25,26,27,30,32,33,34,35,37, 38	29
6.	Community Halls		3,4,5,6,7,9,11,15,16,17,18,19,20, 21,25,30,31,32,33,38	20
7.	Housing		1,2,3,4,5,6,9,10,11,12,13,14,15,16,17, 18,19,20,21,22,24,25,26,27,29,30,32, 33,34,36,37,38	32
8.	Health services	Mobile clinics	3,5,9,12,14,17,19,25,30,31,	10
9.	Education	Additional school classroom and FET colleges	3,5,6,12,11,14,17,21,30	9
12.	High masts lights/Apollo lights	Community lighting	1,2,3,4,5,6,7,9,10,11,12,13,14,15,16,1 7,18,19,20,21,22,23,24,25,26,27,28,2 9,30,31,32,33,34,35,36,37,38	37
13.	Communication Network	Cellular phone network.	1,11,14,21,32,37	6

14.	Recreational facilities	Sports facilities parks and libraries	1,2,3,4,5,6,7,9,11,14,15,16,18,19,20,2 1,27,28,29,31,32,	21
15	Office space	Tribal authorities office construction	5,6,11,13,15,19	6
16	Agriculture	Irrigation scheme	1,4,31,38	4

The analysis of the existing situation in the municipal area highlighted several issues.

- Issues were prioritised on a ward basis.
- The consolidated issues would continuously be referred back to the community for prioritisation.
- It appears that water is the scarcest natural resources.
- Most rural villages do not have access to water per household stand.
- Provision of water is limited and some villages do not meet the RDP's minimum standard of water provision.
- Electricity demand is also one of the most challenge in the municipality. Annual funding through INEP(Integrated National Electrification Programme) is assisting in addressing the backlog as this is always a moving target.
- With the exception of Community halls and soccer fields recreational facilities are still a need in most wards.
- The villages access roads are predominantly gravel and currently maintained through regravelling programme across the municipality.
- Community lighting is also one of the wards needs. Feasibility study was conducted in these regard and a total number of 2663 high mast lights will be needed to cover the entire municipal area.

CONSOLIDATED MUNICIPAL PRIORITY ISSUES

CLUSTER	PRIORITY ISSUES			
Spatial Priorities	An effective land-use management system			
	A compact urban structure			
	• The implementation of a proper environmental management plan and need for spatial integration.			
Infrastructure Cluster Priorities	Roads (tar and gravel)			
	Electricity provision and community lighting			
	Storm-water drainage systems			
	Public transport systems			
	Water distribution networks			
	Sanitation network and systems			
	Housing			
	Sport facilities			
	Community facilities, e.g. Libraries and Community Halls			
	Cemeteries (Fencing)			
	Health care centers			
	Recreational facilities			
	• Safety and security facilities, e.g. police stations, municipal police satellite stations, etc.			
Social Cluster Priorities	The reduction of the spread of HIV/Aids			
	Community development			
	Air and water pollution			
	The provision of housing/housing support centers			
	• The promotion of equity, specifically regarding disadvantaged people (e.g. women, youth,			
	disabled and aged people)			
	Proper disaster management regarding: Flood disasters			
Economic Cluster Priorities	Creation of an enabling environment for economic development			
	Creation of jobs			
	Poverty alleviation			

CLUSTER	PRIORITY ISSUES			
	Agriculture/Agro-processing & manufacturing			
	Promotion of Tourism			
	Promotion of Mining			
	Supporting Small Micro and Medium Enterprises and			
	Cooperatives development			
Governance and Administration Cluster	Improvement of the level of payment for services			
Priorities	 Improvement of skills levels (capacitating) of councillors and officials 			
	 The establishment of satellite municipal offices (e.g. customer care centers) 			
	Proper communication between Council and communities			
	Proper revenue base			
	 Applicable rates and taxes according to the level of services provided 			
	Change in culture and operations at Council level			
	Addressing of land ownership and land tenure issues			
	Eradication of corruption and nepotism			
	Participatory IDP process			
	Proper management systems			
	Proper information technology systems			
	Productivity of staff			
	Proper equipment			
	Effective decision-making process			
	 Proper billing system and adequately trained and skilled staff 			
Justice Cluster Priorities	• The reduction of the crime rate			
	Proper traffic safety			
	• Proper policing (municipal policing, as well as support to the SAPS)			
	Proper emergency services			

Table 42: Consolidated priority issues per cluster

The prioritisation process followed in obtaining the priorities shown in the above Table can be summarised as follows: The analysis of the existing situation in the municipal area highlighted several issues.

• The community was consulted through the IDP representative forum and numbers of issues were raised.

- Municipal officials highlighted internal municipal issues.
- The consolidated issues would continuously be referred back to the community for prioritisation.
- Issues were prioritised on a ward basis.
- The prioritised issues were consolidated and at municipal-level prioritisation would be undertaken by the IDP Steering Committee

ELECTRICITY PRIORITY LIST

	MAKHADO MUNICIPALI	ГҮ				
	PROPOSED PRIORITY LIST FOR NEW CONNECTIONS OF VILLAGES WITHOUT ELECTRICITY					
	ESKOM LICENSE AREA	1				
NO.	REGION	VILLAGE	WARD	TOTAL NUMBER OF HOUSEHOLD		
1.	Mulenga	Dzanani		33		
4.	Dzananwa	Luvuvhu		17		
5.	Tsianda 27,Tsianda Tshifhande 10	Luvhuvhu	37	37		
7.	Dzivhalanombe Themba	Dzanani	10	100		
8.	Mawoni 110, Hamapila 40, Grace Park 80	Dzanani	10	330		
9.	Makushu, Mosholommbi, Maranikhwe, Straightharrdt, Afton and Sane ,Musekwa section(Divhani Ngundu,Posaito)	Dzanani	37	211		
10.	Muwaweni, Madadzhi, Tswika, Zama-zama, Lusaka and Mukondeni	Waterval	12			
11.	Woyoza , Xinkuwani- Xilumani ,Masiza,Masekani,DCC	Waterval	13	1000		

	MAKHADO MUNICIPALIT	Y		
	PROPOSED PRIORITY LIST FOR NEW CO VILLAGES WITHOUT ELECTR			
12.	Ngonyameni, Bungeni, Bodwe(130) and Nwaxinyamani	Waterval	14	130
13.	Tshirolwe (173), Luvhalani(10)	Dzanani	21	253
14.	Dambuwo Dambuwo (300), Muungamunwe Khavhagali (723), Ndamuleleni Codesa Mpfimbida (230) Mathugwana Tshivhazwaulu (250),Tsianda Tshitwani(150)	Luvuvhu	03	1653
15.	Matanda, Rabali, Mulelu	Dzanani	34	90
16.	Luvhalani,Tsianda Mashamba	Luvuvhu	29	51
17.	Mbokota, Bokisi	Waterval	01	
18.	Mapakophele,Tshituni Ha- Manyadza(77)Makongoza(51)	Dzanani	35	132
19.	Mpheni A Riverside (29), Vari (17),Mabobo(34)Magulule(25)	Waterval	15	105
20	Madabani	Makhado	24	
21	Magangeni Shisalela-45, Magangeni Shihlobyeni-16, Mulima-75 ,Riverplaats 25	Waterval	05	161
22	Dzumbathoho, Phadzima Madzhadzhani(70)	Dzanani	17	70
23	Midoroni(75) and	Makhado	25	93
24	Wayeni, Tshivhangani, Riversdale, Tshikumbu ,Gwenukwenu,Lada B,Tshiitwa	Waterval	11	

	MAKHADO MUNICIPALITY PROPOSED PRIORITY LIST FOR NEW CONNECTIONS OF VILLAGES WITHOUT ELECTRICITY			
25	Mandiwana, Mamuhoyi	Dzanani	32	
26	Khamusi	Waterval	16	
27	Manyii	Dzanani	36	99
28	Mpofu(near N1)	Waterval	20	178

 TABLE 27 A: ELECTRICITY PRIORITY ISSUES

MAKHADO LOCAL MUNICIPALITY

HIGH MAST LIGHTS BACKLOG STUTAS & PROPOSED PUBLIC LIGHTING REQUIREMENTS

The following table below indicates the public lighting backlog per ward and additional high mast lights required in eradicating the backlog. Makhado local municipality has a total of 34 high mast lights spread across the various wards and additional 2629 high mast lights are required to eradicate the current backlog.

Ward No.	Number of Existing Mast Lights	Number of New High Mast Lights Required	Total Number High Mast Lights
1	0	59	59
2	2	90	92
3	0	87	87
4	1	72	73
5	0	62	62
6	1	53	54
7	4	16	20

8	0	0	0
9	0	27	27
10	3	49	52
11	0	84	84
12	0	70	70
12 13	0	70 46	70 46 52
14	0	52	52
15	1	61	62
16	1	36	37
17	0	49	49
18	0	49 67	49 67
19	2	128	130
20	7	37	44
21	0	52	52
22	0	125	125
23	0	74	77
24	0	90	90

25	2	75	77
26	0	88	588
27	1	52	53
28	0	64	64
29	0	51	51
30	1	50	51
31	1	130	131
32	0	50	50
33	0	79	79

34	1	98	99
35	2	111	113
36	0	75	75
37	0	122	122
38	1	98	99
TOTAL	34	2629	2663

Table 27 B: Makhado Local Municipality High Mast Lights Backlog

FENCING OF GRAVEYARDS

PRIORITY	VILLAGE	REGION	WARD
1.	Manyima	Waterval	19
2.	Elim	Waterval	17
3.	Tshiozwi	Makhado	06
4.	Mulima Thondoni	Waterval	09
5.	Mangove	Waterval	05

PRIORITY	VILLAGE	REGION	WARD
6.	Ramantsha	Makhado	24
7.	Tshituni Tsha Fhasi	Dzanani	35
8.	Valdezia	Waterval	15
9.	Mandiwana	Dzanani	33
10.	Musekwa Ngundu	Dzanani	37
11.	Nwaxinyamani	Waterval	14
12.	Matidza	Dzanani	34
13.	Maebani	Makhado	25
14.	Bokisi	Waterval	13
15.	Makhakhe	Waterval	15
16.	Maguvhuni	1 Luvuvhu	29
17.	Makulane	Waterval	12
18.	Magau	Makhado	07
19.	Waterval	Waterval	16
20.	Waterval	Waterval	01
21.	Tshathogwe	Waterval	20
22.	Tsianda and H a- Mutsha	Luvuvhu	27
23.	Makongodza	Dzanani	35

TABLE 28: GRAVEYARD FENCING PRIORITY LIST

ACCESS STREETS AND ACCESS ROADS

PRIORITY	ROUTE	REGION
1.	Madombidzha to Ramantsha access road	Makhado
2.	Mazhamba to Divhani access road	Dzanani
3.	Valdezia tar road phase 2	Waterval
4.	Madabani to Makhado Airforce base road	Makhado
5.	Tshakhuma clinic to Muhovhoya road	Luvuvhu
6.	Access road to Mavhoyi College	Dzanani
7.	Tshiozwi Mufhandani to Madombidzha 50/50 access road	Makhado
8.	Thothololo to Lupenyo street	Waterval
9.	Madodonga to Maebani access road	Makhado
10.	Tshituni to Mamuhoyi access road	Dzanani
11.	Bungeni via Bodwe to Mashau	Waterval
12.	Songozwi to N1 access road	Makhado
13.	Tshiswenda	Dzanani
14.	Makhado College to Balalila	Dzanani
15.	Tshikuwi to Matsa access road (D375)	Dzanani

PRIORITY LIST FOR REHABILATION OF **RAL** ROADS

Municipality	Priority Number	Project Description	Road Number	Total Km
Makhado	1	Ravele to Tshikwarani	D3715	10

Makhado	2	Louis Trichardt to Madombidzha	D959	11
Makhado	3	Tshikuwi to Siloam	R523 (P278/1)	25
Makhado	4	Bandelierkop to Mashau	D4	40

TABLE 29: ACCESS STREETS AND ACCESS ROADS PRIORITY LIST

LOCAL ECONOMIC DEVELOPMENT PRIORITY LIST

NO.	PROJECT CODE	PROJECTS	REGION	WARD
	LED 1	Maintenance of Dzata Museum	Makhado	25
	LED2	Tshivhangani Poultry Farming	Waterval	12
	LED 3	Tshakhuma Fruit Market	Luvuvhu	28
	LED 4	Upgrading of Ok/Shoprite Traders Market	Makhado	08
	LED 5	Upgrading of Elim Market	waterval	02
	LED 6	Development of N1 Recreational Centre	Makhado	09
	LED 7	Makungwi Stone Crusher	Dzanani	38
	LED 8	Nwaxinyamani: Vuyeriwani Community Cooperative	Waterval	14
	LED 9	Vakale Ri Hone Cooperative	Waterval	14
	LED 10	Gogonya Chicken Farm & Waste Mangement	Waterval	14
	LED 11	Bodwe Multipurpose Cooperative	Waterval	14
	LED 12	Huayiwa Cooperative	Waterval	14
	LED 13	Bodwe Ndi Zwashu Cooperative	Waterval	14

NO.	PROJECT CODE	PROJECTS	REGION	WARD
	LED 14	Bveledziso Cooperative	Waterval	14
	LED 15	Madonoro Se Plass	Waterval	13
	LED 16	Zwanda Zwiatanzwana Bricks	Dzanani	38
	LED 17	Bono Old Age	Dzanani	38
	LED 18	Tshiembe Agricultural & Peanut Butter Product Co-	Waterval	19
		oparative		
	LED 19	Orilwela Multi-Co-operative Limited	Waterval	19
	LED 20	Marubini Multi-Purpose	Waterval	19
	LED 21	Neos Farming Primary Cooperative Ltd	Waterval	18
	LED 22	Tsia- Mutsha Youth Development	Luvuvhu	03
	LED 23	Unarine Day Care Centre For Handicapped Children	Luvuvhu	03
	LED 24	Rodiimisa Homebased Care	Luvuvhu	03
	LED 25	Maitazwitoma Enterprise	Luvuvhu	03
	LED 26	Muungamunwe Community Project	Luvuvhu	03
	LED 27	Tshivhazwaulu Learning Centre	Luvuvhu	03
	LED 28	Nesengani Day Care Centre	Luvuvhu	03
	LED 29	Pfananani Community Arts Craft	Luvuvhu	03
	LED 30	Mandiwana Concrete Primary Cooperative	Dzanani	32
	LED 31	Basani Recycling Project	Waterval	16
	LED 32	Vhutuwa –Luvhola Poultry Coop	Waterval	16
	LED 33	Daily Fresh Product	Waterval	16
	LED 34	Funithendo Construction and Projects	Waterval	16
	LED 35	Sala O Nabe Cooperative	Waterval	12
	LED 36	Mukondeni Matambazwanda Youth Project	Waterval	12
	LED 37	Mafhada Trading Enterprise	Waterval	12
	LED 38	Mukondeni Pottery	Waterval	12
	Led 39	Mukondeni Farming	Waterval	12
	LED 40	Londotani Mupo Community	Makhado	25

NO.	PROJECT CODE	PROJECTS	REGION	WARD
		Project		
	LED 41	Community Project	Makhado	25
	LED 42	Makhitha Agri and Gardening	Makhado	25
	LED 43	Maebane Recycling Community Project	Makhado	25
	LED 44	Midoroni Recycling and Gardening Project	Makhado	25
	LED 45	King Makhado Heritage Site	Makhado	

TABLE 30: LOCAL ECONOMIC DEVELOPMENT PRIORITY LIST

TOWNSHIP ESTABLISHMENT SITE DEMARCATION PRIORITY LIST

Township Establishment and Demarcation of sites					
NO	AREA	ACTIVITY	WARD	NUMBER OF SITES	
1.	Eltivillas Extension 2	Township establishment	09	+300	
	Louis Trichardt Extension 16	Township establishment	08	+300	
	Tshikota Extension 4	Township establishment	07	+300	
	Makhado A Extension 3	Formalisation of sites		+200	
2.	Makhado A Extension 4	Formalisation of sites		+200	
3.	Murunwa A(Mibomoni)	Demarcation of sites		+500	
4.	Ndouvhada	Demarcation of sites at Ndouvhada	03	+500	
5.	Phadzima-Mazhazhani	Demarcation of sites	17	+400	
6.	Mauluma Zone 1	Demarcation of sites	17	+700	
7.	Tshedza Behind Vhalala	Demarcation of sites	17	+300	
8.	Mulabwana CPA Kinkloof 738MS	Demarcation of sites		+700	
9.	Mulabwana CPA Bushrise 738MS	Demarcation of sites		+700	
10.	Mulabwana CPA Blackstone Edge	Demarcation of sites		+700	

	705 MS			
11.	Tshathogwe	Demarcation of sites	20	100
12.	Vleifontein	Demarcation of sites	20	300
13.	Songozwi	Demarcation of sites	21	100
14	Tshivhazwaulu	Demarcation of sites	04	350
15	Musekwa Ngudu	Demarcation of sites	37	150
16	Muwaweni	Demarcation of sites	12	300
17	Mukondeni	Demarcation of sites	12	300
18	Luhufhe	Demarcation of sites	12	300
19	Tuwani	Demarcation of sites	12	300
20	Tshamuya 1 and 2	Demarcation of sites	30	480
21	Tshikhalani 1 and 2	Demarcation of sites	30	480
22	Matinya (Tshiukhwi	Demarcation of sites	30	460
23	Kundende	Demarcation of sites	30	260
		SITE DEMARCATION PRIORITY LIST		
	_	POVERTY ALLEVIATION PROJECTS		
	Tshivhazwaulu Communal Properties Association	Poverty Alleviation Projects	03	
	Tshivhazwaulu Disability Centre	Poverty Alleviation Projects	03	
	Muungamunwe Primary Co- operative association	Poverty Alleviation Projects	03	
	Tshitwani River Park	Poverty Alleviation Projects		
	Unarine Day Care Centre	Poverty Alleviation Projects	03	01

Madadzhi Famers	Farming	12	01
Muwaweni Famers	Farming	12	01
Tswika Livestock Famers	Farming	12	01

TABLE 31: SITE DEMARCATION PRIORITY LIST AND POVERTY ALLEVIATION PROJECTS

HOUSING PRIORITY LISTS

DEVELOPMENT AREAS FOR THE IMPLEMENTATION HOUSING PLAN FOR 2023/24

WARD NO.	VILLAGES	NO. OF UNITS
11	WAYENI	25
	MASHAMBA	25
12	MUWAWENI	25
	TSHIVHUYUNI	25
14	NWAXINYAMANI	25
	TSHIVHADE	25
15	VARI	25
	MPHENI	25
16	WATERVAL	25
	MINGAARD	25
17	NJHAKANJHAKA	25
	RIVERPLAATS	25
18	MUILA THONDONI	25
	MULIMA LAMBANI	25
19	NTHABALALA THONDONI	25
	MASETHE	25
22	TSHIOZWI	25
	MADOMBIDZHA	25
23	RATHIDILI	25
	TSHIKHWANI	25
38	MUROMANI	25
	RALIPHASWA	25
30	VUVHA	200

WARD NO.	VILLAGES	NO. OF UNITS				
	TSHEDZA	200				
	MURUNWA	200				
	MAELULA	200				
25	MURALENI	100				
	MAKHITHA	100				
	MAEBANE	100				
	MIDORONI	100				
12	WARD 12	600				
14	NWAXINYAMANI					
	BODWE	300				
	BUNGENI					
27	HA-MUHANELWA	300				
	HA-MUTSHA					

TOTAL NO. OF UNITS TABLE 32: HOUSING PRIORITY LIST

SECTION 11: MUNICIPAL STRATEGIC OBJECTIVES, SWOT ANALYSIS AND STRATEGIES

KEY PERFORM ANCE AREA	STRATEGIC OBJECTIVE S	Strength	Weaknesses	Opportuniti es	Threats	Short Term Strategies	Medium Term Strategies	Long Term Strategies
Financial Viability	Sound Financial Manageme nt and Viability	 Good financia l manage ment Improv ed Audit 	 Inadequate revenue collection Qualified annual financial statements Incompatib 	• Potential revenue base.	 Culture of non- payment Town deteriorati on Inadequat e Bulk 	 Prepare quarterly financial statemen ts Improve payment of 	 Source Neighbo urhood Develop ment Funds Convene summit 	 Increase revenue base to the villages (Bench mark with

KEY PERFORM	STRATEGIC OBJECTIVE	Strength	Weaknesses	Opportuniti es	Threats	Short Term	Medium Term	Long Term
ANCE	S					Strategies	Strategies	Strategies
AREA								
		Opinio n - Unquali fied Good	le IT system Irrecovera ble debts Grant		services (electricity and water) Culture of non-payment	 creditors Increase campaig ns for payment 	of tradition al leaders, Conduct	Thulam ela on flat service rate in
		Financi al Manage ment Improv ed Audit Opinio n (Unqua lified Audit Opinio n) Improv ed revenu e collecti on Ability	 dependenc y Inability to pay Eskom Write off of bad debts Inability to collect revenue from R293 townships (Dzanani & Waterval). Working with limited staff due to vacancy positions 		(R293 townships) Illegal connections of electricity	 of services Electricit y audit to reduce losses Forward planning in impleme ntation of Grants Investiga te the possibilit y of a special tariffs for bulk waste e.g. 	roadsho ws)	villages)

to pay credito to pay credito business es rs • Review within 0 days Ability ng of to parking spend meters 100% • Effective of manage ment • Ensure compatib • Ensure	KEY PERFORM ANCE AREA	STRATEGIC OBJECTIVE S	Strength	Weaknesses	Opportuniti es	Threats	Short Term Strategies	Medium Term Strategies	Long Term Strategies
Image: Second			credito rs within 30 days Ability to spend 100% of				 es Review the outsourci ng of parking meters Effective indigent manage ment Ensure compatib ility of all IT systems e.g. financial, HR Ensure skills transfer by financial 		

KEY STRATEGIC PERFORM OBJECTIVE ANCE S AREA	Strength We	eaknesses	Opportuniti es	Threats	Short Term Strategies service provider s	Medium Term Strategies	Long Term Strategies
BasicACCESSIBLEServiceBASIC ANDDeliveryINFRASTRUandCTUREInfrastrucSERVICESturePlanning	•) Huge customer base b) Social and Political Stability c) Personnel experienc e d) Constructi on of Quality infrastruc ture e) Distributi on of electricity f)	 Ageing and dilapid ated infrast ructur e (Electri city and Roads. Non- effectiv e control of rural develo pment s and inform 	 Recrui t and invest in profes sionals throug h recruit ments and succes sion plans. Harve sting of metha ne gas in the 	 Low emplo yee turnov er. Litigat ions and protes ts due to poor servic e deliver y. Theft and vandal ism of 	 Refurbis h the ageing infrastru cture. Road maintena nce (grading and graveling) Electricit y infrastru cture maintena nce Conduct electricit y audit Restruct uring of 	 Obtain water authorit y status Conside r establis hment of service center at Tshitale Refurbis hment of the airstrip Constru ction of Council Chambe r and offices Develop 	 Develop ment of a intermo dal transpo rt facility Establis hing a substati on at Mpheni Develop ment of Stadium in Louis Trichar dt Town

KEY PERFORM ANCE AREA	STRATEGIC OBJECTIVE S	Strength	Weaknesses	Opportuniti es	Threats	Short Term Strategies	Medium Term Strategies	Long Term Strategies
		Availabilit y of resources to render services (though limited) g) Low electricity backlog	al land demarc ations. • Low moral and ethical standar ds. • Lack of Infrast ructur e Master Plan. • High Roads infrast ructur e backlo	closed landfill site	 infrast ructur e. Severe weath er condit ions due to global warmi ng, causin g infrast ructur e damag e. Illegal electri city conne 	 electricit y departm ent Effective project manage ment Impleme nt energy efficiency program mes Promote waste recycling program mes Extendin g electricit y license Consider ation of paving than 	ment of South Pretoriu S	

KEY PERFORM ANCE AREA	STRATEGIC OBJECTIVE S	Strength	Weaknesses	Opportuniti es	Threats	Short Term Strategies	Medium Term Strategies	Long Term Strategies
			g. • Insuffi cient budget for capital project s. • Insuffi cient budget for mainte nance. • Shorta ge of Techni cal (scarce) skills and staff		 ctions leadin g to losses. Public protes ts delayi ng the imple menta tion of projec ts. Land relate d disput es 	 tarring Maintena nce of street lights in all towns Public awarene ss in villages on environ mental Health (Sewage and borehole s) Increase electricit y capacity (engage Eskom) Purchase of 		

KEY PERFORM ANCE AREA	STRATEGIC OBJECTIVE S	Strength	Weaknesses	Opportuniti es	Threats	Short Term Strategies	Medium Term Strategies	Long Term Strategies
						 municipa lity graders Review of current electricit y contracts with farmers 		
Municipal Transfor mation and Organisat ional Developm ent	PROMOTE COMMUNIT Y AND ENVIRONM ENTAL WELFARE	• Existin g recreati onal facilitie s	 Inadequate funds for extending refuse removal to rural areas Inadequate waste facilities 	• Support by sector departmen ts		 Distributi on of refuse bags to township s & villages Extend waste collectio n to villages Maintena nce of sports 	 Develop ment of a Town Hall and 10 in the villages Develop ment of Tshitale Civic Centre Improve waste collectio ns in 	 Develop ment of 4 (four) sport facility Develop ment of ICC Develop ment of a new showgr ound Environ ment

KEY PERFORM ANCE AREA	STRATEGIC OBJECTIVE S	Strength	Weaknesses	Opportuniti es	Threats	Short Term Strategies	Medium Term Strategies	Long Term Strategies
					• 99 years leases	 and recreatio nal facility To revoke the 99 year lease agreeme nts Effective traffic enforcem ent Support of waste recycling initiative s Develop ment and maintena nce of cemeteri 	both rural and urban areas	 manage ment (bush clearing) Develop ment of 4 satellite libraries Develop ment Satellite s registeri ng authorit y at Tshitale

es Develop ment and maintena nce of parks and recreatio nal facilities Upgrade of town library Establish ment of fully fledged disaster center Develop ment of speed humps in strategic areas	KEY PERFORM ANCE AREA	STRATEGIC OBJECTIVE S	Strength	Weaknesses	Opportuniti es	Threats	Short Term Strategies	Medium Term Strategies	Long Term Strategies
• Increase							 Develop ment and maintena nce of parks and recreatio nal facilities Upgrade of town library Establish ment of fully fledged disaster center Develop ment of speed humps in strategic areas 		

KEY PERFORM ANCE AREA	STRATEGIC OBJECTIVE S	Strength	Weaknesses	Opportuniti es	Threats	Short Term Strategies	Medium Term Strategies	Long Term Strategies
						 support for special program mes Establish ment of a sports, arts and culture Determin ation of a sports day Establish ment of an effective youth office 		
Local Economic	INVEST IN LOCAL	• Touris m.	• Unemploy ment	• Tourism attraction	•	• Develop ment of	• Transfor m	• Quarterl
Developm ent	ECONOMY	 Potenti al for game 	• Crime	areas (destinatio ns).		Business Investme nt	tourism informat ion	y engage ments with

KEY PERFORM ANCE AREA	STRATEGIC OBJECTIVE S	Strength	Weaknesses	Opportuniti es	Threats	Short Term Strategies	Medium Term Strategies	Long Term Strategies
		farming and good scenery • Agricul tural activiti es. • Mining potenti al . • Biodive rsity protecti on. • Adopte d LED Strateg y.		 Mining and Agricultura l opportunit ies Potential revenue base. Trans- Limpopo Corridor. 		 strategy Realizati on of the LED strategy Tender advertise ment for the lease of Cloud End hotel for the period of five years Upgradin g of traders market and enforcem ent of Hawkers By-laws to limit selling of products 	 center into a tourism attractio n site Coordin ate and budget for Improve ment of Dzata museum Coordin ate and budget for Improve ment of Schoem ansdal museum Quarterl y engage ments 	traditio nal leaders on adminis tration of traditio nal land.

KEY PERFORM ANCE AREA	STRATEGIC OBJECTIVE S	Strength	Weaknesses	Opportuniti es	Threats	Short Term Strategies	Medium Term Strategies	Long Term Strategies
						on the pedestria n walk • Quarterl y engage ments with traditio nal leaders on adminis tration of traditio nal land.	with tradition al leaders on administ ration of tradition al land.	
Good Governan ce and Public Participat ion	GOOD GOVERNAN CE AND ADMINISTR ATIVE EXCELLENC E	 Functio nal oversig ht structu res. Politica l Stabilit 	 Ageing Manpo wer Ineffec tive policy on renume 	 Functional IGR structures. Functiona I IGR Structure s Institutio 	 Ensure consequen ce manageme nt Ageing Manpowe r Pandemic 	 Establis hment of traditio nal leader's forum. Ensure effective 	 Review municip al property contract s and leases. 	

KEY PERFORM ANCE AREA	STRATEGIC OBJECTIVE S	Strength	Weaknesses	Opportuniti es	Threats	Short Term Strategies	Medium Term Strategies	Long Term Strategies
		y • Effectiv e Leaders hip and Admini stration • Interna l Control s and System s (WSP, Assets Registe r, PMS, Risk Registe r, EAP, IT, • Inadeq uate enforce ment/ ineffici ent	ration of ward commit tee membe rs and traditio nal leaders. • Non- Alignm ent of approv ed Organo gram The replicate facility to run a full disaster recovery for ICT and Business Continuity	nal growth • SEZ	(i.e Covid-19) • Disaster that can affect Business continuit y	 particip ation of stakehol ders in IDP forums Regiona l public particip ation Update the website Official launch of Municip al faceboo k account, website and also the news letter 		

KEY PERFORM ANCE AREA	STRATEGIC OBJECTIVE S	Strength	Weaknesses	Opportuniti es	Threats	Short Term Strategies	Medium Term Strategies	Long Term Strategies
		implem entatio n of by- laws. Public Participation is entrenched in the Municipality Sound labour relations Effective Leadership and Administrati on Internal Controls and Systems(WSP, Assets Register, PMPS, Risk Register,	Lack of Standard operating procedures for functions Filling of vacant posts			 Holding of ward committ ee meeting s at strategi c areas e.g. khoroni (chiefs place) Develop a formal policy register Investig ate the possibili ty of sourcin g funds for special progra mmes 		

KEY PERFORM ANCE AREA	STRATEGIC OBJECTIVE S	Strength	Weaknesses	Opportuniti es	Threats	Short Term Strategies	Medium Term Strategies	Long Term Strategies
		EAP, Internal Audit Plan and IT Systems) Qualified and Skilled Personnel Political Stability Effective and efficient Working Systems Functional Oversight Structures Approve d Disaster recovery plan for ICT Continuit y				 from sector depts. Review of old policies Strengt hening internal policies, controls and systems Strengt hen oversig ht respons ibility Effectiv e implem entation of strategi c 		

resoluti ons Ensure combin ed assuran ce on internal process es. Improvi ng audit opinion Strengt hening of public particip ation mechani sms (Ward committ ees, Imbizos	KEY PERFORM ANCE AREA	STRATEGIC OBJECTIVE S	Strength	Weaknesses	Opportuniti es	Threats	Short Term Strategies	Medium Term Strategies	Long Term Strategies
• Strengt							 ons Ensure combin ed assuran ce on internal process es. Improvi ng audit opinion Strengt hening of public particip ation mechani sms (Ward committ ees, Imbizos 		

KEY PERFORM ANCE AREA	STRATEGIC OBJECTIVE S	Strength	Weaknesses	Opportuniti es	Threats	Short Term Strategies	Medium Term Strategies	Long Term Strategies
						hen		
						governa		
						nce		
						structur		
						es		
						(Section 79		
						committ		
						ees-		
						audit		
						committ		
						ee, MPAC		
						• Section 79		
						terms of		
						referenc		
						e should		
						be		
						develop		
						ed		
						• Ensure		
						an		
						Integrat		
						ed and		
						compati		

KEY PERFORM ANCE AREA	STRATEGIC OBJECTIVE S	Strength	Weaknesses	Opportuniti es	Threats	Short Term Strategies	Medium Term Strategies	Long Term Strategies
AREA						 ble informa tion systems Promot e greenin g econom y (Paperle ss council meeting s) Effectiv e monitor ing and evaluati on of 		
						on of the budget and IDP • Investig ate a		

KEY PERFORM ANCE AREA	STRATEGIC OBJECTIVE S	Strength	Weaknesses	Opportuniti es	Threats	Short Term Strategies	Medium Term Strategies	Long Term Strategies
						model for regional adminis tration to improve service delivery Conduct feasibili ty for establis hment of an office at Levubu		
Spatial Rationale	ADVANCE SPATIAL PLANNING	 Provinc ial growth point 	 Lack of integrated human settlement. Lack of consultatio n in demarcatin 	• Land availability	 Land claims disputes. Land invasion. Land ownership (PTO). Lack of 	 Corporat e Offices in Makhado -Erf 411 Review SDF to incorpor ate SEZ 	 Servicin g of Ext 12 Sale of business and resident ial sites Develo 	 Sale of busines s and resident ial sites Develo pment of formal

KEY PERFORM ANCE AREA	STRATEGIC OBJECTIVE S	Strength	Weaknesses	Opportuniti es	Threats	Short Term Strategies	Medium Term Strategies	Long Term Strategies
			g stands – traditional land. • Inadequate implement ation of LUMS.		control of R293 Townships • Lack of Integrated human Settlement s. • Illegal immigrant s. • Social Illness.	 and exclude new entity Sale of business and residenti al sites Investiga te items that need attention for the airstrip to be approved by the aviation authority or to meet aviation standard s. Engage with 	pment of formal park	park

KEY PERFORM ANCE AREA	STRATEGIC OBJECTIVE S	Strength	Weaknesses	Opportuniti es	Threats	Short Term Strategies	Medium Term Strategies	Long Term Strategies
						local		
						pilots		
						and		
						Helicopte		
						r Owners		
						for		
						professio		
						nal		
						assistanc		
						е		
						• Research		
						on site		
						identifica		
						tion for		
						City Hall		
						Location		
						and		
						designs		
						• Research		
						on site		
						identifica		
						tion for		
						the		
						develop		
						ment of		
						stadium		

KEY PERFORM ANCE AREA	STRATEGIC OBJECTIVE S	Strength	Weaknesses	Opportuniti es	Threats	Short Term Strategies	Medium Term Strategies	Long Term Strategies
						Quarterl		
						у		
						engagem		
						ents with		
						tradition		
						al leaders		
						• Research		
						on		
						suitable		
						site for		
						develop		
						ment of		
						Arts and		
						Crafts		
						Centre		
						and		
						provision		
						of budget		
						for the		
						designs		
						• Research		
						on the		
						suitable		
						site for		
						develop		
						ment of		

KEY PERFORM ANCE AREA	STRATEGIC OBJECTIVE S	Strength	Weaknesses	Opportuniti es	Threats	Short Term Strategies	Medium Term Strategies	Long Term Strategies
						offices in Tshakhu ma and provision of budget for the design		
Municipal Transfor mation and Organisat ional Developm ent	INVEST IN HUMAN CAPITAL	• Qualifie d and experie nced person nel.	• Lack of retention strategy.	• Proximity to Higher Institution s of Learning.		 Filling of all critical vacant posts e.g. supply chain manage ment Impleme ntation of the WSP Recruitm ent of qualified and experien 		

KEY PERFORM ANCE AREA	STRATEGIC OBJECTIVE S	Strength	Weaknesses	Opportuniti es	Threats	Short Term Strategies	Medium Term Strategies	Long Term Strategies
						 ced staff Impleme nt skills develop ment program mes Encourag e private- public partners hip for training Develop ment of human resource develop ment strategy (retentio n and successio n) Introduc 		
						e		

KEY PERFORM ANCE AREA	STRATEGIC OBJECTIVE S	Strength	Weaknesses	Opportuniti es	Threats	Short Term Strategies	Medium Term Strategies	Long Term Strategies
						bursaries for employe es		

CONCLUSION

The size of the Municipality has brought about a situation where there are areas that are fairly well developed in contrast with other areas, which have developed very slowly. In addition to this there are areas which have over time proven themselves as natural growth centres. The urban areas are the most developed with better infrastructure.

Fragmentation of residential development gives rise to the duplication of services, which are costly and inefficient. It appears that water is the scarcest natural resources. Most rural villages do not have access to water per household stand. Provision of water is limited and some villages do not meet the RDP's minimum standard of water provision.

Increasing population levels and a variety of land uses have placed an increasing demand on water availability and thus impose pressure on water resources and the future need for alternative resources

Integrated environmental programmes are non-existent and as a result communities in the area are ignorant of fundamental environmental principles such as water saving and pollution management.

The Municipality has a broad socio-economic profile, which implies significant differences in the needs and priorities, as well as the ability to pay the full cost of services consumed. These differences render the planning processes complex and result in conflicting priorities.

SECTION 12: SECTOR PLANS

SECTOR PLANS

The following sector plans are developed/ have to be developed or reviewed to form chapters in the IDP document.

RESPONSIBLE DEPARTMENT

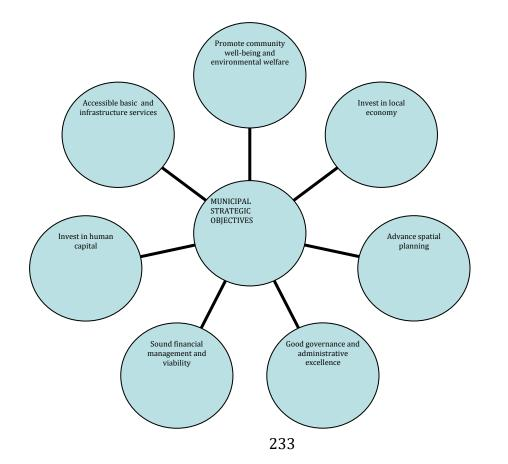
ITEM	NAME OF SECTOR PLAN	STATUS AND DATE OF APPROVAL		
1.	3 Year Financial Plan	Available and approved in 2023	Budget and Treasury	
2.	Disaster Management Plan	Available	Community Services	
3.	Electricity Master Plan	To be developed	Technical Services	
4.	Employment Equity Plan	Available	Corporate and shared services	
5.	Environment Management Plan	Is being developed but not approved by Council	Development Planning	TABLE 33:
6.	HIV/AIDS Plan	Need to be developed	Corporate and shared services	SECTOR
7.	Housing Plan/ Chapter	To be developed	Development Planning	PLANS
8.	Infrastructure Investment Plan.(EPWP compliant)	To be developed	Technical Services	SOURCE: Makhado
9.	Infrastructure Maintenance Plan	To be developed	Technical Services	Municipalit
10.	Infrastructure Master Plan	To be developed	Technical Services	У
11.	Integrated Waste Management Plan	Available and approved in 2018	Community Services	
12.	Land Use Management Scheme	Available and approved in 2022	Development Planning	
13.	Local Economic Development Plan	Is reviewed in 2022	Development Planning	
14.	Service Delivery And Budget Implementation Plan (SDBIP)	Available	All Departments	
15.	Spatial Development Framework	Is being reviewed in 2022	Development Planning	
16.	Revenue Enhancement Strategy	Is being developed	Budget and Treasury	
17.	Work skills Plan	Available and approved in 2022	Corporate and shared services	

SECTION 13: MUNICIPAL DEVELOPMENT STRATEGIES, PROGRAMMES AND PROJECTS

This section outlines the municipality's departmental plans that intend to highlight annual programmes and plans, together with annual delivery agendas. These will be monitored and reviewed annually to provide a comprehensive picture of the Municipality's performance.

In order to measure the Municipality's performance against its goals, objectives and strategies, each department within the Municipality prepared a departmental plan. These include a delivery agenda with targets and provide a high level overview of the work that the department will be completing each year. Further details on programmes would be contained in departmental Service Delivery and Budget Implementation plans (SDBIP).

The departmental plans are compiled inline with the reviewed seven strategic objectives as outline below in the following order:



КРА	Prior ity Issu e	Strategi c Objecti ves	Project Name	Key perform ance indicato rs	Annual targets	Location/ Ward	Funding Source	2023/24 R	2024/25 R	2025/26 R	2026/27 R
Municip la instituti onal develop ment and Tranfor mation	Inte grat ed Dev elop men t Plan ning	Good govern ance and adminis trative excelle nce	IDP Review	Review ed IDP (Annuall y)	2024/2 5- 2026/2 7 IDP Review by 31 May 2024	All Wards	Income (Own Funding)	Operational			
Municip la instituti onal develop ment and Tranfor mation	Perf orm anc e Man age men t	Good govern ance and adminis trative excelle nce	SDBIP Developm ent	Approv ed 2023/2 4 SDBIP	Approv ed 2023/2 4 SDBIP by 10 June 2024	All Wards	Income (Own Funding)	Operational			

MUNICIPAL FIVE YEAR CAPITAL PROJECTS AND PROGRAMMES IMPLEMENTATION PLAN

Municip la instituti onal develop ment and Tranfor mation	Perf orm anc e Man age men t	Good govern ance and adminis trative excelle nce	Approved 2023/24 SDBIP	Approv ed 2023/2 4 SDBIP	Adjuste d 2023/2 4 SDBIP by 28 Februar y 2024	All Wards	Income (Own Funding)	Operational	
Municip la instituti onal develop ment and Tranfor mation	Perf orm anc e Man age men t	Good govern ance and adminis trative excelle nce	Adjusted 2023/24 SDBIP	Adjuste d 2023/2 4 SDBIP	Adjuste d 2023/2 4 SDBIP by 28 Februar y 2024	All Wards	Income (Own Funding)	Operational	
Municip la instituti onal develop ment and Tranfor mation	Perf orm anc e Man age men t	Good govern ance and adminis trative excelle nce	Approved 2023/24 Mid-Year Report	Approv ed 2023/2 4 Mid- Year Report	Approv ed 2023/2 4 Mid- Year Report by 30 Januar y 2024	All Wards	Income (Own Funding)	Operational	

Municip la instituti onal develop ment and Tranfor mation	Hum an Res ourc es and Org aniz atio nal Dev elop men t	in human capital	Approved 2022/23 Annual Report	Approv ed 2022/2 3 Annual Report	Approv ed 2022/2 3 Annual Report by 31 March 2024	All Wards	Income (Own Funding)	Operational			
Basic service delivery and infrastr ucture develop ment	Elec tricit y Prov isio n	Accessi ble basic and infrastr ucture service s	Air condition ers supply and install in all Municipal buildings	Air conditi oners supply and install in all Munici pal buildin gs	Air conditi oners supply and install in all Munici pal buildin gs comple ted by 30 June 2026.	Makhado Municipali ty	INCOME	200 000,00	200 000,00	200 000,00	

Basic service delivery and infrastr ucture develop ment	Elec tricit y Prov isio n	Accessi ble basic and infrastr ucture service s	CT VT Units:3x1 1kv & 4x 22kV	CT VT Units:3 x11kv & 4x 22kV	CT VT Units:3 x11kv & 4x 22kV comple ted by 30 June 2026	Makhado Municipali ty	INCOME	250 000,00	250 000,00	200 000,00	
Basic service delivery and infrastr ucture develop ment	Elec tricit y Prov isio n	Accessi ble basic and infrastr ucture service s	Mini Subs (3x315KV A, 3x630KV A)	Mini Subs (3x315 KVA, 3x630 KVA)	Mini Subs (3x315 KVA, 3x630 KVA) comple ted by 30 June 2026	Makhado Municipali ty	INCOME	2 500 000,00	3 500 000,00	2 500 000,00	
Basic service delivery and infrastr ucture develop ment	Elec tricit y Prov isio n	Accessi ble basic and infrastr ucture service s	MV Cable 70mm ² 22kV - urban network	MV Cable 70mm ² 22kV - urban networ k	MV Cable 70mm ² 22kV - urban networ k comple ted by 30 June 2026	Makhado Municipali ty	INCOME	600 000,00	600 000,00	500 000,00	

Basic service delivery and infrastr ucture develop ment	Elec tricit y Prov isio n	Accessi ble basic and infrastr ucture service s	Ring Main Units 11kV (RMU)	Ring Main Units 11kV (RMU)	Ring Main Units 11kV (RMU) comple ted by 30 June 2026	Makhado Municipali ty	INCOME	3 500 000,00	5 000 000,00	3 000 000,00	
Basic service delivery and infrastr ucture develop ment	Elec tricit y Prov isio n	Accessi ble basic and infrastr ucture service s	Upgrade Levubu 1 - wooden poles to cement poles	Upgrad e Levubu 1 - woode n poles to cement poles	Upgrad e Levubu 1 - woode n poles to cement poles comple ted by 30 June 2024	Makhado Municipali ty	INCOME	22 000 000,00	_		

Basic	Elec	Accessi			Main	Makhado					
service	tricit	ble			Substat	Municipali					
delivery	У	basic			ion	ty					
and infrastr	Prov	and			upgrad	_					
ucture	isio	infrastr		Main	e						
develop	n	ucture		Substat	Phase3						
ment		service		ion	- (line						
		S			breake						
				upgrad	rs &						
			Main	e Dhaca2							
			Substatio	Phase3 - (line	line control						
				-							
			n upgrade	breake	l nonnol						
			Phase3 -	rs &	pannel						
			(line	line	s)						
			breakers	control	comple				2		
			& line	1	ted by			11 000	2	2.000	
			controll	pannel	30 June		NICONE	11 000	000	2 000	
			pannels)	s)	2026		INCOME	000,00	000,00	000,00	
Basic service	Elec	Accessi			Post	Makhado					
delivery	tricit	ble			connec	Municipali					
and	y Prov	basic and			tions	ty					
infrastr	isio	infrastr			Munic						
ucture	n	ucture		Post	area						
develop ment		service	Post	connec	comple						
ment		S	connectio	tions	ted by						
			ns Munic	Munic	30 June			600	700	800	
			area	area	2026		INCOME	000,00	000,00	000,00	

Basic service delivery and infrastr ucture develop ment	Elec tricit y Prov isio n		HV Electrical Network GIS inventory, mapping and electrical layout (Farms)	HV Electri cal Networ k GIS invent ory, mappi ng and electric al layout (Farms)	HV Electri cal Networ k GIS invent ory, mappi ng and electric al layout (Farms comple ted by 30 June 2026	Makhado Municipali ty	INCOME		1 400 000,00	12 000 000,00	
--	--	--	---	---	---	-----------------------------	--------	--	--------------------	------------------	--

Basic service delivery and infrastr ucture develop ment	Elec tricit y Prov isio n	HV Electrical Network GIS inventory, mapping and electrical layout	HV Electri cal Networ k GIS invent ory, mappi ng and electric al layout (village	HV Electri cal Networ k GIS invent ory, mappi ng and electric al layout (village s) comple ted by 30 June	Makhado Municipali ty		2	1 800	
		layout (villages)	(village s)	30 June 2026		INCOME	000 000,00	1800 000,00	

Basic	Elec	Accessi			HV	Makhado					
service	tricit				Underg	Municipali					
delivery	у	basic			roung	ty					
and infrastr	Prov	and			Electri	_					
ucture	isio	infrastr		HV	cal						
develop	n	ucture		Underg	Networ						
ment		service		roung	k GIS						
		S	HV	Electri	invent						
				cal							
			Undergro		ory,						
			ung Electrical	Networ	mappi						
			Electrical	k GIS	ng and						
			Network	invent	electric						
			GIS	ory,	al						
			inventory,	mappi	layout						
			mapping	ng and	(town)						
			and	electric	comple						
			electrical	al	ted by				4	2	
			layout	layout	30 June				000	2 000	
			(town)	(town)	2026.		INCOME		000,00	000,00	
Basic service	Elec	Accessi			Installa	Makhado					
delivery	tricit	ble			tion for	Municipali					
and	y Prov	basic and			Solar	ty					
infrastr	isio	infrastr			System						
ucture	n	ucture	Installatio	Installa	comple						
develop		service	n for	tion for	ted by				3		
ment		S	Solar	Solar	30 June			3 500	000	2 000	
			System	System	2026		INCOME	000,00	000,00	000,00	

Basic service delivery and infrastr ucture develop ment	Elec tricit y Prov isio n	Accessi ble basic and infrastr ucture service s	Upgrade Roodewal substatio n Phase1(2x22kv breakers)	Upgrad e Roode wal substat ion Phase1 (2x22kv breake rs)	Upgrad e Roode wal substat ion Phase1 (2x22kv breake rs) comple ted by 30 June 2025.	Makhado Municipali ty	INCOME	1 400 000,00	2 100 000,00	_	
--	--	--	--	---	---	-----------------------------	--------	-----------------	--------------------	---	--

Basic service delivery and infrastr ucture develop ment	Elec tricit y Prov isio n	Accessi ble basic and infrastr ucture service s	Upgrade Emmaren tia substatio n Phase1(F encing, Control room, earth work, transform	Upgrad e Emmar entia substat ion Phase1 (Fencin g, Control room, earth work, transfo rmer	Upgrad e Emmar entia substat ion Phase1 (Fencin g, Control room, earth work, transfo rmer plinth, earth mat) comple	Makhado Municipali ty			
			transform er plinth, earth mat)	rmer plinth, earth mat)	comple ted by 30 June 2025 .		INCOME	 19 000 000,00	

Basic delivery and infrastr ucture develop mentElec sAccessi sAccessi ucture sNUpgrade breake rs substatioUpgrade breake rs substatioMakhado do comple comple rsMakhado do comple comple comple rsMakhado do comple comple comple comple comple comple comple comple comple compleMakhado do comple<	Basic service delivery and infrastr ucture develop ment	Elec tricit y Prov isio n	Accessi ble basic and infrastr ucture service s		Upgrad e Cricket Club	Upgrad e Cricket Club substat ion (Fencin g, 1x	Makhado Municipali ty				
Basic delivery and infrastr ucture develop mentElec sAccessi be be be sClub (Fencin g, 1x(Fencin r, 4xInkv ted by ted by ted by 2025Income ted by ted by 											
Basic service delivery and infrastr ucture develop mentElec sAccessi beak beak service service delivery and infrastr ucture service hasic and infrastr ucture develop mentAccessi beak service ble beak beak beak beak break break break break break comple ted by comple comple ted by comple ted by comple ted by comple ted by comple ted by comple ted by ter ted by comple ter ted by ter ted by ted by ter ted byMakhado ted by ted by ted by ted by ted by ted by ted byMakhado ted by ted by ted by ted byMakhado ted by ted by ted by ted byMakhado ted by ted by 				Club	(Fencin	r, 4x					
Basic service delivery and infrastr ucture develop mentElec sAccessi bc service sLec sUpgrad ParkMakhado o comple solutionMakhado comple solutionMakhado comple solutionMakhado comple solutionMakhado comple solutionMakhado comple solutionMakhado comple solutionMakhado comple solutionMakhado comple solutionMakhado comple solutionMakhado comple solutionMakhado comple solutionMakhado solu											
Basic delivery and infrastr ucture develop mentElec tricit y Provice sAccessi ble basic and infrastr ucture service sAccessi ble basic and infrastr ucture service service serviceAccessi ble basic and infrastr ucture service service serviceAccessi ble basic and infrastr ucture service serviceMakhad o comple parkMakhad o compleMakhad ble basic and infrastr ucture serviceAccessi ble basic and infrastr ucture service serviceMakhad o o parkMakhad o comple parkMakhad comple the ted byMakhad o comple ted tyMakhad o comple ted tyMakhad o comple ted tyMakhad o comple ted tyMakhad o comple ted tyMakhad o comple ted tyMakhad o comple ted tyMakhad ted tyMakhad ted ted ted ted ted ted ted ted ted tedMakhad ted ted ted ted ted tedMakhad ted ted ted tedMakhad ted ted tedMakhad ted ted tedMakhad ted tedMakhad ted ted tedMakhad ted ted tedMakhad ted tedMakhad ted tedMakhad ted tedMakhad ted ted tedMakhad ted tedMakhad ted tedMakhad ted tedMakhad ted tedMakhad tedMakhad ted tedMakhad ted tedMakhad tedMakhad tedMakhad tedM											
Basic service delivery and infrastr ucture develop mentAccessi ble basic and infrastr ucture service sAccessi ble basic and infrastr ucture service ble basic and infrastr ucture service sAccessi ble basic and infrastr ucture basic and infrastr ucture service sAccessi ble basic and infrastr ucture basic and infrastr ucture service be basicAccessi ble basic and infrastr ucture basic and infrastr ucture service sAccessi ble basic and infrastr ucture basic and infrastr ucture service sAccessi ble basic and infrastr ucture basic and infrastr ucture service sAccessi ble basic and infrastr ucture basic and infrastr ucture service sAccessi ble basic and infrastr ucture basic and infrastr ucture service sAccessi the the the basic and infrastr ucture service sAccessi the <th></th> <th></th>											
Basic service delivery and 									100		
Basic service delivery and infrastr ucture develop mentElec tricit ble basic and infrastr ucture sAccessi ble basic and infrastr UpgradUpgrad e Makhado e Makhado tyBasic and infrastr ucture develop mentAccessi ble basic and infrastr ucture sVpgrad Park e substatMakhado makhado tyBasic and infrastr ucture basic and infrastr ucture basic and infrastr ucture basic and infrastr ucture basic and infrastr ucture basic and infrastr ucture basic and infrastr ucture basic and infrastr ucture basic basic and infrastr ucture basic basic and infrastr ucture basic 								INCOME			
n ion 2025. INCOME - 000,00	service delivery and infrastr ucture develop	tricit y Prov isio	ble basic and infrastr ucture service	Upgrade Makhado Park substatio	Upgrad e Makha do Park substat	Upgrad e Makha do Park substat ion comple ted by 30 June	Municipali			2 500	

Basic service delivery and infrastr ucture develop ment	Elec tricit y Prov isio n	basic and infrastr ucture service s	Upgrade Eltivillas East Substatio n	Upgrad e Eltivill as East Substat ion	Upgrad e Eltivill as East Substat ion comple ted by 30 June 2025.	Makhado Municipali ty	INCOME	-	1 600 000,00	-	
Basic service delivery and infrastr ucture develop ment	Elec tricit y Prov isio n	Accessi ble basic and infrastr ucture service s	Upgrade 66kv in Levubu and Beaufort substatio n	Upgrad e 66kv in Levubu and Beaufo rt substat ion	Upgrad e 66kv in Levubu and Beaufo rt substat ion comple ted by 30 June 2026.	Makhado Municipali ty	INCOME	800 000,00	3 000 000,00	1 700 000,00	

Basic service delivery and infrastr ucture develop ment	Elec tricit y Prov isio n	Accessi ble basic and infrastr ucture service s	Auto Reclosers - village & farm lines	Auto Reclos ers - village & farm lines	Auto Reclos ers - village & farm lines comple ted by 30 June 2026.	Makhado Municipali ty	INCOME	1 600 000,00	1 400 000,00	1 200 000,00	
Basic service delivery and infrastr ucture develop ment	Elec tricit y Prov isio n	Accessi ble basic and infrastr ucture service s	MV/HV Earthing sets replacem ents	MV/HV Earthin g sets replace ments	MV/HV Earthin g sets replace ments comple ted by 30 June 2026	Makhado Municipali ty	INCOME	160 000,00	120 000,00	100 000,00	
Basic service delivery and infrastr ucture develop ment	Elec tricit y Prov isio n	Accessi ble basic and infrastr ucture service s	Link sticks replacem ents	Link sticks replace ments	Link sticks replace ments comple ted by 30 June 2026	Makhado Municipali ty	INCOME	60 000,00	40 000,00	20 000,00	

Basic service delivery and	Elec tricit y	basic			New substat ion -	Makhado Municipali ty					
and infrastr ucture develop ment	Prov isio n	and infrastr ucture service s	New substatio n -East of Bergview estate (2 x 5MVA) - new developm ents.	New substat ion - East of Bergvi ew estate (2 x 5MVA) - new develo pments	East of Bergvi ew estate (2 x 5MVA) - new develo pments comple ted by 30 June 2026		INCOME	250 000,00	800 000,00	3 000 000,00	
Basic service delivery and infrastr ucture develop ment	Elec tricit y Prov isio n	Accessi ble basic and infrastr ucture service s	Upgrade Pretorius sub : 2 x 5MVA	Upgrad e Pretori us sub : 2 x 5MVA	Upgrad e Pretori us sub : 2 x 5MVA comple ted by 30 June 2025 .	Makhado Municipali ty	INCOME	17 000 000,00	3 000 000,00		

Basic service delivery and infrastr ucture develop ment	Elec tricit y Prov isio n	basic	Credit meter replacem ents by pre-paid meter	Credit meter replace ments by pre- paid meter	Credit meter replace ments by pre- paid meter comple ted by 30 June 2024.	Makhado Municipali ty	INCOME	600 000,00		
Basic service delivery and infrastr ucture develop ment	Elec tricit y Prov isio n	Accessi ble basic and infrastr ucture service s	High Voltage line tester	High Voltage line tester	High Voltage line tester comple ted by 30 June 2025.	Makhado Municipali ty	INCOME	100 000,00	50 000,00	

Basic	Elec	Accessi			Upgrad	Makhado					
service					e 66KV	Municipali					
delivery	у	basic			transm	ty					
and infrastr	Prov	and			ission	_					
ucture	isio	infrastr		Upgrad	line						
develop	n	ucture		e 66KV	from						
ment		service		transm	Makha						
		S	Ungrado	ission	do						
			Upgrade								
			66KV	line	main						
			transmiss	from Malaka	substai						
			ion line	Makha	on to						
			from	do .	Mphen						
			Makhado	main	i area						
			main	substai	comple						
			substaion	on to	ted by				20		
			to Mpheni	Mphen	30 June				000	20 000	
			area.	i area.	2026.		INCOME	-	000,00	000,00	
Basic	Elec	Accessi			SCADA	Makhado					
service delivery	tricit	ble			control	Municipali					
and	У Пири	basic			for	ty					
infrastr	Prov isio	and infrastr			ARC -						
ucture	n	ucture		SCADA	whole						
develop		service		control	networ						
ment		S	SCADA	for	k						
		-	control	ARC -	comple						
			for ARC -	whole	ted by				1		
			whole	networ	30 June				600		
			network	k	2025		INCOME		000,00		

Basic service delivery and infrastr ucture develop ment	Elec tricit y Prov isio n	basic and infrastr ucture service s	Voltage regulators - Whole network	Voltage regulat ors - Whole networ k	Voltage regulat ors - Whole networ k comple ted by 30 June 2025.	Makhado Municipali ty	INCOME	1 000 000,00	_		
Basic service delivery and infrastr ucture develop ment	Elec tricit y Prov isio n	Accessi ble basic and infrastr ucture service s	Electricity Preventut ive Measures (Replacem ent of Rottern Poles)	Electri city Preven tutive Measur es (Replac ement of Rotter n Poles)	Electri city Preven tutive Measur es (Replac ement of Rotter n Poles) comple ted by 30 June 2026.	Makhado Municipali ty	INCOME	10 000 000,00	5 000 000,00	3 000 000,00	

Basic	Elec	Accessi			Apolo	Makhado				
service	tricit				light x	Municipali				
delivery	у	basic			4(ty				
and	Prov	and			Waterv	5				
infrastr ucture	isio	infrastr		Apolo	al					
develop	n	ucture		Apolo						
ment		service		light x	Traffic,					
		S		4(Makha					
				Waterv	do					
				al	Traffic					
				Traffic,	,Dzana					
				Makha	ni					
				do	Traffic					
			Apolo	Traffic	Luvuv,					
			light x 4(,Dzana	hu					
			Waterval	ni	Traffic					
			Traffic,	Traffic	&					
			Makhado	Luvuv,	Luvuvh					
			Traffic	hu	u					
			,Dzanani	Traffic	Region					
			Traffic	&	al					
			,Luvuvhu	Luvuvh	Office)					
			Traffic &	u	comple					
			Luvuvhu	Region	ted by					
			Regional	al	30 June			2 050		
			Office)	Office)	2024 .		INCOME	000,00		

Basic service delivery and infrastr ucture develop ment	Elec tricit y Prov isio n	Accessi ble basic and infrastr ucture service s	Electrifica tion : Muananz hele	Electrif ication : Muana nzhele	Electrif ication : Muana nzhele by June 2024	Makhado Municipali ty	INCOME	8 00 000,00		
Basic service delivery and infrastr ucture develop ment	Elec tricit y Prov isio n	Accessi ble basic and infrastr ucture service s	Main Substatio n upgrade Phase2 - breakers, links, controll pannels	Main Substat ion upgrad e Phase2 - breake rs, links, control l pannel s	Main Substat ion upgrad e Phase2 - breake rs, links, control l pannel s by June 2024	Makhado Municipali ty	INCOME	3 800 000,00		

Basic service delivery and infrastr ucture develop ment	Elec tricit y Prov isio n	Hand and Car Radio supply,fit and program	Hand and Car Radio supply, fit and progra m	Hand and Car Radio supply, fit and progra m by June 2024	Makhado Municipali ty	INCOME	500 000,00		
Basic service delivery and infrastr ucture develop ment	Elec tricit y Prov isio n	Mara- Makhitha ringfeed line	Mara- Makhit ha ringfee d line	Mara- Makhit ha ringfee d line by June 2024	Makhado Municipali ty	INCOME	4 000 000,00		

Basic service delivery and infrastr ucture develop ment	Elec tricit y Prov isio n		Upgrade secondary substatio ns in town (Emmare ntia and Boom Park)	Upgrad e second ary substat ions in town (Emma rentia and Boom Park)	Upgrad e second ary substat ions in town (Emma rentia and Boom Park)J une 202 4	Makhado Municipali ty	INCOME	730 250,00			
--	--	--	--	---	---	-----------------------------	--------	---------------	--	--	--

Basic service delivery and infrastr ucture develop ment	Elec tricit y Prov isio n	Accessi ble basic and infrastr ucture service s	Upgrade 66kv and 22kv breakers in Levubu and Beaufort substatio n	Upgrad e 66kv and 22kv breake rs in Levubu and Beaufo rt substat ion	Upgrad e 66kv and 22kv breake rs in Levubu and Beaufo rt substat ion by June 2024	Makhado Municipali ty	INCOME	330 000,00		
Basic service delivery and infrastr ucture develop ment	Elec tricit y Prov isio n	Accessi ble basic and infrastr ucture service s	55x Hand held radios - Electronic digital	55x Hand held radios - Electro nic digital	55x Hand held radios - Electro nic digital by June 2024	Makhado Municipali ty	INCOME	5 600 000,00		

Basic service delivery and infrastr ucture develop ment	Elec tricit y Prov isio n	Accessi ble basic and infrastr ucture service s	Electrifica tion Tshikota 164 new stands	Electrif ication Tshiko ta 164 new stands	Electrif ication Tshiko ta 164 new stands by June 2024	Makhado Municipali ty	INCOME	500 000,00		
Basic service delivery and infrastr ucture develop ment	Elec tricit y Prov isio n	Accessi ble basic and infrastr ucture service s	Standby (backup) Electricity Power Generator Dzanani Regional office	Standb y (backu p)Elect ricity Power Genera tor Dzanan i Region al office	Standb y (backu p)Elect ricity Power Genera tor Dzanan i Region al office by June 2024	Makhado Municipali ty	INCOME	9 200 000,00		

Basic service delivery and infrastr ucture develop ment	High mas t light s	Accessi ble basic and infrastr ucture service s	Muduluni, Magau,Th othololo, Nwaxinya	Mudul uni,Ma gau,Th otholol o,Nwax inyama ni erectio n	Mudul uni,Ma gau,Th otholol o,Nwax inyama ni by June 2024		INCOME	1 306 400,00			
--	--------------------------------	--	--	--	---	--	--------	--------------	--	--	--

Basic	High	Accessi				Makhado	INCOME		20	20 000 000,00	
service	mas	ble				Municipali	moonin	16 000	000	20000000,00	
delivery	t	basic				ty		000,00	000,00	High masts	
and infrastr	light	and						High masts	High	installation in	
ucture	S	infrastr						installation in	masts	villages	
develop		ucture						villages	installatio	20 000 000,00	
ment		service s						(Ward 1 to	n in	Uich mosta	
		3						•	villages	High masts installation in	
								ward 38)	(Ward 1		
									to ward	villages	
								Mbavala,Njha		(Ward 1 to	
								kanjaka,Tsian	38 Bokisi,	ward 38	
								da,Thondoni,	Makhong	waru 50	
								Tshiendeulu,T	ele,Ha-	Nthabalala	
								shikota,Matsh	Mutsha	Thondoni, Mboko	
								avhawe	Thondoni,	ta,	
								,Madombidzh	Ramukhu	Mangilasi,Dzana	
								a 3,Tshituni	ba,Tsham	nwa Ndouvhada,Tshi	
								A,Tshivhanga	avhudzi,T	swenda,Ramant	
								ni,Funguvhu,	shiozwi,D	sha,Madodonga	
								Kachabani,Ts	zhawolala	,Makhitha,	
				High				hivhade,Mabo	,Mavhina,	Songozwi,	
				masts				vho,Mpheni,M	Madorvlei	Madombidzha zone 1 & 2,	
			Uiah	installa				auluma Zone	,Watervaa	Elim,Riverplaas,	
			High masts	tion in				1,Pfananani,M aila,Muumoni,		Tshikumbu,Muw	
			installatio	villages				Luvhalani,Ha-	a zone 5,Mamph	aweni,	
			n in	(War				Ravele,Mado	agi,Vleifo	Funyufunyu,	
			villages	d 1 to				mbidzha,Gogo	ntein,Tshi	Tshifhefhe, Tshirangadzi,Mul	
			(Ward 1	ward				bole,Makhitha	kodobo,M	angaphuma,Ha	
								,Bysdorp,Tshi	aguvhuni,	Mashau	
			to w	38)				dzivhani,Tshit	U	Thondoni,	
			High	High	High			avhadulu,Luv	shedza,M	Tshikuwi,Mandi	
			masts	masts	mast		259	halani,Murun	asuka,Rab	wana,Siloam,Ts hitavha,Tshikwa	
			installatio	installa	lights		-	wa	ali,Mamv	rani,Madabani,	
			n in	tion in	installe			A,Maelula,Fun	uka	Tshikhudo,Mudu	
			villages	villages	d in all			yufunyu,Dzan		luni,Magau,	
			(Ward 1	(War	a man				Juzz, Mala	Thothololo,Nwax	

Basic service delivery and infrastr ucture develop ment	Roa ds, Brid ges and Stor m wate r	Accessi ble basic and infrastr ucture service s	Lutanand wa Bridge and Access road (Phase2)	Lutana ndwa Bridge and Access road (Phase 2)	Lutana ndwa Bridge and Access road (Phase 2) comple ted by 30 June 2024	Makhado Municipali ty	MIG	6 551 277,60	_		
Basic service delivery and infrastr ucture develop ment	Spo rt facli ty	Accessi ble basic and infrastr ucture service s	Kutama Sinthumul e Sports Facility	Kutam a Sinthu mule Sports Facility	Kutam a Sinthu mule Sports Facility comple ted by 30 June 2024.	Makhado Municipali ty	MIG	24 887 428,53	_	_	

Basic service delivery and infrastr ucture develop ment	Roa ds, Brid ges and Stor m wate r	Accessi ble basic and infrastr ucture service s	Makatu to Tshikota Road	Makatu to Tshiko ta Road	Makatu to Tshiko ta Road comple ted by 30 June 2024	Makhado Municipali ty	MIG	20 707 883,19	_	_	
Basic service delivery and infrastr ucture develop ment	Roa ds, Brid ges and Stor m wate r	Accessi ble basic and infrastr ucture service s	Upgradin g of Tsianda Marundu to Military Base	Upgrad ing of Tsiand a Marun du to Militar y Base	Upgrad ing of Tsiand a Marun du to Militar y Base comple ted by 30 June 2026.	Makhado Municipali ty	MIG	16 830 413,42	30 500 000,00	25 000 000,00	

Basic service delivery and infrastr ucture develop ment	Roa ds, Brid ges and Stor m wate r	Accessi ble basic and infrastr ucture service s	Upgradin g of Midoroni Clinic ring road	Upgrad ing of Midoro ni Clinic ring road	Upgrad ing of Midoro ni Clinic ring road comple ted by 30 June 2026	Makhado Municipali ty	MIG	13 000 000,00	28 500 000,00	18 000 000,00	
Basic service delivery and infrastr ucture develop ment	Roa ds, Brid ges and Stor m wate r	Accessi ble basic and infrastr ucture service s	Upgradin g of Luvhalani to Dzananw a Access Road	Upgrad ing of Luvhal ani to Dzanan wa Access Road	Upgrad ing of Luvhal ani to Dzanan wa Access Road comple ted by 30 June 2026.	Makhado Municipali ty	MIG	15 000 000,00	22 500 000,00	8 000 000,00	

Basic service delivery and infrastr ucture develop ment	Roa ds, Brid ges and Stor m wate r	Accessi ble basic and infrastr ucture service s	Upgradin g of road leading to Mavhoyi FET College	Upgrad ing of road leading to Mavho yi FET College	Upgrad ing of road leading to Mavho yi FET College comple ted by 30 June 2026	Makhado Municipali ty	MIG	_	5 000 000,00	13 200 000,00	
Basic service delivery and infrastr ucture develop ment	Roa ds, Brid ges and Stor m wate r	Accessi ble basic and infrastr ucture service s	Upgradin g of Tshino access road	Upgrad ing of Tshino access road	Upgrad ing of Tshino access road comple ted by 30 June 2026.	Makhado Municipali ty	MIG	-	5 000 000,00	13 200 000,00	

Basic service delivery and infrastr ucture develop ment	Spo rt facil ity	Accessi ble basic and infrastr ucture service s	Tshivhuy uni Sports Facility	Tshivh uyuni Sports Facility	Tshivh uyuni Sports Facility comple ted by 30 June 2024	Makhado Municipali ty	MIG	8 500 000,00	_	_	
Basic service delivery and infrastr ucture develop ment	Roa ds, Brid ges and Stor m wate r	Accessi ble basic and infrastr ucture service s	Upgradin g of Dambuwo to Mathugan a access Road	Upgrad ing of Dambu wo to Mathug ana access Road	Upgrad ing of Dambu wo to Mathug ana access Road comple ted by 30 June 2026.	Makhado Municipali ty	MIG	_	5 000 000,00	10 000 000,00	

Basic service delivery and infrastr ucture develop ment	Roa ds, Brid ges and Stor m wate r	Accessi ble basic and infrastr ucture service s	Waterval Region stormwat er	Waterv al Region storm water	Waterv al Region storm water comple ted by 30 June 2025.	Makhado Municipali ty	MIG		5 000 000,00	_	
Basic service delivery and infrastr ucture develop ment	Roa ds, Brid ges and Stor m wate r	Accessi ble basic and infrastr ucture service s	Upgradin g of Madombi dzha (50/50) ,Ramants ha to Ravele access road	Upgrad ing of Madom bidzha (50/50) ,Raman tsha to Ravele access road	Upgrad ing of Madom bidzha (50/50) ,Raman tsha to Ravele access road comple ted by 30 June 2026.	Makhado Municipali ty	MIG	_	5 000 000,00	10 000 000,00	

Basic service delivery and infrastr ucture develop ment	Roa ds, Brid ges and Stor m wate r	Accessi ble basic and infrastr ucture service s	Upgradin g of Rathidili ring road	Upgrad ing of Rathidi li ring road	Upgrad ing of Rathidi li ring road comple ted by 30 June 2026.	Makhado Municipali ty	MIG		_	3 000 000,00	
Basic service delivery and infrastr ucture develop ment	Roa ds, Brid ges and Stor m wate r	Accessi ble basic and infrastr ucture service s	Road from Tshiozwi Mufhanda ni to T - juction at Madombi dzha Ravele internal road	Road from Tshioz wi Mufha ndani to T - juction at Madom bidzha Ravele interna l road	Road from Tshioz wi Mufha ndani to T - juction at Madom bidzha Ravele interna l road comple ted by 30 June 2026.	Makhado Municipali ty	MIG	_		3 000 000,00	

Basic service delivery and infrastr ucture develop ment	Roa ds, Brid ges and Stor m wate r	Accessi ble basic and infrastr ucture service s	Upgradin g of Tshivhuy uni Access Road	Upgrad ing of Tshivh uyuni Access Road	Upgrad ing of Tshivh uyuni Access Road comple ted by 30 June 2026.	Makhado Municipali ty	MIG	_	_	3 000 000,00	
Basic service delivery and infrastr ucture develop ment	Roa ds, Brid ges and Stor m wate r	Accessi ble basic and infrastr ucture service s	Upgradin g of Rabali to Divhani Access Road	Upgrad ing of Rabali to Divhan i Access Road	Upgrad ing of Rabali to Divhan i Access Road comple ted by 30 June 2026 .	Makhado Municipali ty	MIG	-	-	3 000 000,00	

Basic	Roa	Accessi				Makhado					
service	ds,	ble			Upgrad	Municipali					
delivery and	Brid	basic			ing of	ty					
infrastr	ges	and			Two						
ucture	and	infrastr			Biaba						
develop	Stor	ucture		Upgrad	streets						
ment	m wate	service		ing of	from						
	wale r	S	Upgradin	Two	gravel						
	'		g of Two	Biaba	to						
			Biaba	streets	surface						
			streets	from	d roads						
			from	gravel	,Park						
			gravel to	to	View						
			surfaced	surface	comple						
			roads	d roads	ted by				20		
			,Park	,Park	30 June			10 000	000		
			View	View	2025		INCOME	000,00	000,00	-	
Basic	Roa	Accessi	11011	1011	2020		mooni	000,00	000,00		
service	ds,	ble		Upgrad	Upgrad						
delivery	Brid	basic		ing of	ing of						
and	ges	and	Upgradin	Waterv	Waterv						
infrastr ucture	and	infrastr	g of	al	al						
develop	Stor	ucture	Waterval	Clinic	Clinic						
ment	m	service	Clinic ring	ring	ring						
	wate	S	road	road	road			10 000			
	'		1000	Toau	Toau		INCOME	000,00			

Basic service delivery and infrastr ucture develop ment	Roa ds, Brid ges and Stor m wate r	Accessi ble basic and infrastr ucture service s	Rehabilita tion of Waterval streets (Phase 2)	Rehabi litation of Waterv al streets (Phase 2)	Rehabi litation of Waterv al streets (Phase 2) comple ted by 30 June 2025	Makhado Municipali ty	INCOME	_	15 000 000,00	_	
Basic service delivery and infrastr ucture develop ment	Roa ds, Brid ges and Stor m wate r	Accessi ble basic and infrastr ucture service s	Developm ent of Potgieter Park	Develo pment of Potgiet er Park	Develo pment of Potgiet er Park comple ted by 30 June 2025	Makhado Municipali ty	INCOME	4 000 000,00	6 000 000,00	_	

Basic	Roa	Accessi				Makhado					
service	ds,	ble			Upgrad	Municipali					
delivery	Brid	basic			ing of	ty					
and	ges	and			-	-,					
infrastr	and	infrastr			roads						
ucture develop	Stor	ucture			from						
ment	m	service		Upgrad	gravel						
ment	wate	S		ing of	to						
	r			roads	block						
				from	paving						
			Upgradin	gravel	at Ha-						
			g of roads	to	Tshiko						
			from	block	ta						
			gravel to	paving	:1390,1						
			block	at Ha-	310 &						
			paving at	Tshiko	1300 a						
			Ha-	ta	comple						
			Tshikota	:1390,1	ted by						
			:1390,131	310 &	30 June					5 000	
			0 & 1300	1300	2026		INCOME	-	-	000,00	

Basic	Roa	Accessi				Makhado					
service	ds,	ble			Upgrad	Municipali					
delivery	Brid	basic			ing of	ty					
and	ges	and			roads	2					
infrastr ucture	and	infrastr			from						
develop	Stor	ucture		Un ava d							
ment	m	service		Upgrad	gravel						
	wate	S		ing of	to						
	r		1.	roads	block						
			Upgradin	from	paving						
			g of roads	gravel	at						
			from	to	Extensi						
			gravel to	block	on 13						
			block	paving	comple						
			paving at	at	ted by				1		
			Extension	Extensi	30 June				500		
			13	on 13	2025		INCOME	-	000,00	-	
Basic	Roa	Accessi				Makhado					
service	ds,	ble			Waterv	Municipali					
delivery	Brid	basic			al	ty					
and infrastr	ges	and			Traffic						
ucture	and	infrastr			station						
develop	Stor	ucture		Waterv	Admin						
ment	m	service	Waterval	al	block						
	wate	S	Traffic	Traffic	comple						
	r		station	station	ted by				10		
			Admin		-			1 500	000	15 000	
				Admin	30 June		INCOME				
			block	block	2026		INCOME	000,00	000,00	000,00	

Basic	Roa	Accessi				Makhado					
service	ds,	ble			Upgrad	Municipali					
delivery and	Brid	basic			ing of	ty					
infrastr	ges	and			Tshino						
ucture	and Stor	infrastr ucture			access						
develop	Stor m	service	Upgradin	Upgrad	road						
ment	wate		g of	ing of	comple						
	r	0	Tshino	Tshino	ted by						
	-		access	access	30 June			1 500			
			road	road	2024		INCOME	000,00	-	-	
Basic	Spo	Accessi			Refurbi	Makhado					
service	rts	ble			shment	Municipali					
delivery and	facil	basic		Refurbi	of	ty					
infrastr	ity	and		shment	Rabali						
ucture		infrastr ucture		of	Stadiu						
develop		service		Rabali	m						
ment		S		Stadiu	change						
			Refurbish	m	rooms,						
			ment of	change	grand						
			Rabali	rooms,	stand						
			Stadium	grand	ablutio						
			change	stand	n						
			rooms,gra	ablutio	facilitie						
			nd stand	n	s by						
			ablution	facilitie	June						
			facilities	S	2024			2 200			
							INCOME	000,00			

Basic service delivery and infrastr ucture develop ment	Spo rts facil ity	Accessi ble basic and infrastr ucture service s	Tshivhuy uni Sports Facility	Tshivh uyuni Sports Facility	Tshivh uyuni Sports Facility comple ted by 30 June 2024	Makhado Municipali ty	INCOME	4 500 000,00	_	_	
Basic service delivery and infrastr ucture develop ment	Recr eati onal facil ity	Accessi ble basic and infrastr ucture service s	Refurbish ment of Muwawe ni communit y hall	Refurbi shment of Muwa weni commu nity hall	Refurbi shment of Muwa weni commu nity hall by June 2024	Makhado Municipali ty	INCOME	1 400 000,00			
Basic service delivery and infrastr ucture develop ment	Recr eati onal facil ity	Accessi ble basic and infrastr ucture service s	State of the Art Hall in Town	State of the Art Hall in Town	State of the Art Hall in Town	Makhado Municipali ty	INCOME	500 000,00			

Basic	Recr	Accessi			Refurbi	Makhado				
service	eati	ble			shment	Municipali				
delivery and	onal	basic		Refurbi	of	ty				
infrastr	facil	and		shment	Mudul					
ucture	ity	infrastr ucture		of	uni					
develop		service		Mudul	commu					
ment		S		uni	nity					
				commu	hall					
			Refurbish	nity	and					
			ment of	hall	concret					
			Muduluni	and	е					
			communit	concret	palisad					
			y hall and	e	e by					
			concrete	palisad	June					
			palisade	е	2024					
							INCOME	1 500 000,00		
Basic service	Recr				Refurbi	Makhado				
delivery	eati onal	ble basic			shment	Municipali				
and	facil	and		Refurbi	of	ty				
infrastr	ity	infrastr		shment	Town					
ucture develop	,	ucture	Refurbish	of	swimm					
ment		service	ment of	Town	ing					
		S	Town	swimm	pool by					
			swimming	ing	June					
			pool	pool	2024		INCOME	2 000 000 00		
							INCOME	2 000 000,00		

Basic service delivery and infrastr ucture develop ment	Spo rts facil ity	Accessi ble basic and infrastr ucture service s	Construct ion of Makhado Stadium (Sports Facility)	Constr uction of Makha do Stadiu m (Sports Facility	Makha do Stadiu m (Sports Facility comple ted by 30 June 2026	Makhado Municipali ty	INCOME	1 000 000,00	18 000 000,00	18 000 000,00	
Basic service delivery and infrastr ucture develop ment	Roa ds, Brid ges and Stor m wate r	Accessi ble basic and infrastr ucture service s	Dzanani Taxi Rank and Market stalls	Dzanan i Taxi Rank and Market stalls	Dzanan i Taxi Rank and Market stalls comple ted by 30 June 2024	Makhado Municipali ty	INCOME	32 164 463,00	-	_	

Basic service delivery and infrastr ucture develop ment	Roa ds, Brid ges and Stor m wate r	Accessi ble basic and infrastr ucture service s	Upgradin g of Road to Vleifontei n Clinic	Upgrad ing of Road to Vleifon tein Clinic	Upgrad ing of Road to Vleifon tein Clinic comple ted by 30 June 2024	Makhado Municipali ty	INCOME	8 000 000,00	_	_	
--	--	--	---	---	--	-----------------------------	--------	-----------------	---	---	--

Basic	Roa	Accessi				Makhado					
service	ds,	ble			Upgrad	Municipali					
delivery	Brid	basic			ing of	ty					
and	ges	and			Road	2					
infrastr ucture	and	infrastr			fromVl						
develop	Stor	ucture		Ungrad	eifonte						
ment	m	service		Upgrad							
	wate	S		ing of	in Cliste						
	r			Road	Clinic						
				fromVl	to						
				eifonte	Chris						
			Upgradin	in	hani						
			g of Road	Clinic	via						
			fromVleif	to	Pentec						
			ontein	Chris	ostal						
			Clinic to	hani	Church						
			Chris hani	via	comple						
			via	Pentec	ted by						
			Pentecost	ostal	30 June				15 000		
			al Church	Church	2025		INCOME	1 500 000,00	000,00	-	
Basic	Buil	Accessi			State	Makhado					
service	ding	ble			of the	Municipali					
delivery and	and	basic			Art	ty					
infrastr	con	and			Hall at						
ucture	stru	infrastr		State	Otto's						
develop	ctio n	ucture service	State of	of the	Hoogte						
ment		Service	the Art	Art	comple						
		5	Hall at	Hall at	ted by				1		
			Otto's	Otto's	30 June				600	15 000	
			Hoogte	Hoogte	2026		INCOME	-	000,00	000,00	

Basic service delivery and infrastr ucture develop ment	Buil ding and con stru ctio n	Accessi ble basic and infrastr ucture service s	Ablution Block / changing room at Waterval Stores Office	Ablutio n Block / changi ng room at Waterv al Stores Office	Ablutio n Block / changi ng room at Waterv al Stores Office	Makhado Municipali ty	INCOME	1 000 000,00		
Basic service delivery and infrastr ucture develop ment	Fen cing con stru ctio n	Accessi ble basic and infrastr ucture service s	Fencing of Muwawe ni communit y hall	Fencin g of Muwa weni commu nity hall	Fencin g of Muwa weni commu nity hall	Makhado Municipali ty	INCOME	1 300 000,00		
Basic service delivery and infrastr ucture develop ment	Fen cing con stru ctio n	Accessi ble basic and infrastr ucture service s	Palisade Fence for Waterval Stores Office	Palisad e Fence for Waterv al Stores Office	Palisad e Fence for Waterv al Stores Office	Makhado Municipali ty	INCOME	1 000 000,00		

Basic	Wat	Accessi		10	10	Makhado				
service	er	ble		boreho	boreho	Municipali				
delivery and	prov	basic		les at	les at	ty				
infrastr	ion	and	10	pay	pay					
ucture		infrastr	boreholes	point	point					
develop		ucture service	at pay	and	and					
ment		S	point and	commu	commu					
		U	communit	nity	nity					
			y halls	halls	halls		INCOME	500 000,00		
Basic	Buil	Accessi		6x	6x	Makhado				
service	ding	ble		Constr	Constr	Municipali				
delivery and	and	basic	6x	uction	uction	ty				
infrastr	con	and infrastr	Construct	of pay	of pay					
ucture	stru ctio	ucture	ion of pay	point	point					
develop	n	service	point	office	office					
ment		S	office and	and	and					
			guard	guard	guard					
			rooms	rooms	rooms		INCOME	2 500 000,00		
Basic	Fen	Accessi				Makhado				
service delivery	cing	ble		Fencin	Fencin	Municipali				
and	con stru	basic and		g of	g of	ty				
infrastr	ctio	infrastr	Fencing	extend	extend					
ucture	n	ucture	of	ed	ed					
develop ment		service	extended	Tshiko	Tshiko					
ment		s	Tshikota	ta and	ta and					
			and LTT	LTT	LTT					
			Cemeterie	Cemete	Cemete					
			S	ries	ries		INCOME	1 500 000,00		

street street 2025 INCOME - 000,00 -

Basic	Roa	Accessi				Makhado					
service	ds,	ble			Develo	Municipali					
delivery and	Brid	basic			pment	ty					
infrastr	ges	and			of						
ucture	and	infrastr			roads						
develop	Stor	ucture		Develo	and						
ment	m wate	service s		pment	storm						
	r	3		of	water						
				roads	at						
				and	South						
				storm	of						
				water	Pretori						
			Developm	at	us for						
			ent of	South	700						
			roads and	of	new						
			stormwat	Pretori	stands						
			er at	us for	and						
			South of	700	Tshiko						
			Pretorius	new	ta 164						
			for 700	stands	new						
			new	and	stands						
			stands	Tshiko	(Phase						
			and	ta 164	1)						
			Tshikota	new	comple						
			164 new	stands	ted by				50		
			stands	(Phase	30 June			50 000	000	40 000	
			(Phase 1)	1)	2026		INCOME	000,00	000,00	000,00	

Basic	Roa	Accessi				Makhado					
service	ds,	ble			Rehabi	Municipali					
delivery	Brid	basic			litation	ty					
and infrastr	ges	and			of	2					
ucture	and	infrastr			Breda						
develop	Stor	ucture			street						
ment	m	service	Rehabilita	Rehabi	comple						
	wate	S	tion of	litated	-						
	r		Breda	Breda	ted by			5 000			
					30 June		INCOME				
-			street	street	2024		INCOME	000,00	-	-	
Basic service	Buil	Accessi			New	Makhado					
delivery	ding and	ble basic			Council	Municipali					
and	con	and			Chamb	ty					
infrastr	stru	infrastr			er(Pha						
ucture	ctio	ucture		New	se 1)						
develop ment	n	service	New	Council	comple						
ment		s	Council	Chamb	ted by				10		
			Chamber(er(Pha	30 June				000	30 000	
			Phase 1)	se 1)	2025		INCOME	-	000,00	000,00	
Basic	Roa	Accessi				Makhado					
service delivery	ds,	ble			Rehabi	Municipali					
and	Brid	basic			litation	ty					
infrastr	ges	and			of						
ucture	and Stor	infrastr ucture			Rissik						
develop	5101 m	service		Rehabi	Street						
ment	wate	S	Rehabilita	litation	comple						
	r		tion of	of	ted by						
			Rissik	Rissik	30 June			5 000			
			Street	Street	2024		INCOME	000,00	-	-	

Basic	Roa	Accessi				Makhado					
service delivery	ds,	ble			Waterv	Municipali					
and	Brid	basic			al	ty					
infrastr	ges	and			creche						
ucture	and Stor	infrastr ucture			ring						
develop	m	service		Waterv	road to						
ment	wate	S		al	ZCC						
	r		Waterval	creche	Church						
			creche	ring	comple						
			ring road	road to	ted by				15		
			to ZCC	ZCC	30 June				000		
			Church	Church	2025		INCOME	-	000,00	-	
Basic	Roa	Accessi				Makhado					
service	ds,	ble			Mbaval	Municipali					
delivery and	Brid	basic			а	ty					
infrastr	ges	and			Bridge						
ucture	and Stor	infrastr ucture			comple						
develop	m	service		Mbaval	ted by						
ment	wate	S	Mbavala	а	30 June			10 000			
	r		Bridge	Bridge	2024		INCOME	000,00	-	-	

Basic service delivery and infrastr ucture develop ment	Roa ds, Brid ges and Stor m wate r	Accessi ble basic and infrastr ucture service s	Shalom ring road at waterval	Shalom ring road at waterv al	Shalom ring road at waterv al comple ted by 30 June 2026	Makhado Municipali ty	INCOME	_	_	2 000 000,00	
Basic service delivery and infrastr ucture develop ment	Buil ding and Con stru ctio n	Accessi ble basic and infrastr ucture service s	Rehabilita tion of Kort/Kro gh Street	Rehabi litation of Kort/K rogh Street	Rehabi litation of Kort/K rogh Street comple ted by 30 June 2026	Makhado Municipali ty	INCOME	_	1 500 000,00	15 000 000,00	

Basic	Roa	Accessi				Makhado					
service	ds,	ble			Constr	Municipali					
delivery	Brid	basic			uction	ty					
and	ges	and			of Van	, i i i i i i i i i i i i i i i i i i i					
infrastr ucture	and	infrastr			der lith						
develop	Stor	ucture		Constr							
ment	m	service	Constrant		street						
	wate	S	Construct	uction	comple				10		
	r		ion of Van	of Van	ted by			1 500	10		
			der lith	der lith	30 June			1 500	000		
			street	street	2025		INCOME	000,00	000,00	-	
Basic	Roa	Accessi				Makhado					
service	ds,	ble			Constr	Municipali					
delivery and	Brid	basic			uction	ty					
infrastr	ges	and			Bronne						
ucture	and	infrastr			street						
develop	Stor m	ucture service	Construct	Constr	comple						
ment	wate	S	ion	uction	ted by				10		
	r	3	Bronne	Bronne	30 June			1 500	000		
	'		street	street	2025		INCOME	000,00	000,00	-	
Basic	Roa	Accessi				Makhado					
service	ds,	ble			Mingar	Municipali					
delivery	Brid	basic			d	ty					
and	ges	and				5					
infrastr ucture	and	infrastr			bridge						
develop	Stor	ucture		Mingor	comple				10		
ment	m	service	NG: 1	Mingar	ted by				10		
	wate	S	Mingard	d	30 June				000		
	r		bridge	bridge	2025		INCOME	-	000,00	-	

Basic	Roa	Accessi				Makhado					
service	ds,	ble			Constr	Municipali					
delivery	Brid	basic			uction	ty					
and infrastr	ges	and			of	_					
ucture	and	infrastr			paving						
develop	Stor	ucture		Constr	block						
ment	m	service		uction							
	wate	S			at						
	r			of	Waterv						
			с	paving	al						
			Construct	block	stadiu						
			ion of	at	m						
			paving	Waterv	comple						
			block at	al	ted by						
			Waterval	stadiu	30 June			2 000			
			stadium	m	2024		INCOME	000,00	-	-	
Basic	Roa	Accessi				Makhado					
service	ds,	ble			Upgrad	Municipali					
delivery and	Brid	basic			ing of	ty					
infrastr	ges	and			road to						
ucture	and Stor	infrastr ucture			Vleifon						
develop	5101 M	service		Upgrad	tein						
ment	wate	S	Upgradin	ing of	Cemete						
	r	0	g of road	road to	ry						
	-		to	Vleifon	comple						
			Vleifontei	tein	ted by				10		
			n	Cemete	30 June			1 500	000		
			Cemetery	ry	2025		INCOME	000,00	000,00		

Basic	Roa	Accessi				Makhado					
service	ds,	ble			Upgrad	Municipali					
delivery	Brid	basic			ing of	ty					
and infrastr	ges	and			Tshivh						
ucture	and	infrastr			uyuni						
develop	Stor	ucture	Ungradin	Ungrad							
ment	m	service	Upgradin	Upgrad	Access						
	wate	S	gof	ing of	road						
	r		Tshivhuy	Tshivh	comple				10		
			uni	uyuni	ted by				10		
			Access	Access	30 June			1 500	000	15 000	
			road	road	2026		INCOME	000,00	000,00	000,00	
Basic	Roa	Accessi				Makhado					
service	ds,	ble			Upgrad	Municipali					
delivery and	Brid	basic			ing of	ty					
infrastr	ges	and			Park						
ucture	and	infrastr			View						
develop	Stor	ucture		Upgrad	street						
ment	m wata	service		ing of	at						
	wate	S		Park	Biaba						
	'		Upgradin	View	Towns						
			g of Park	street	hip						
			View		-						
				at Biehe	comple				10		
			street at	Biaba	ted by			10.000	10		
			Biaba	Towns	30 June			10 000	000		
			Township	hip	2025		INCOME	000,00	000,00	-	

Basic service delivery and infrastr ucture develop ment	Roa ds, Brid ges and Stor m wate r	Accessi ble basic and infrastr ucture service s	Developm ent of Potgieter Park	Develo pment of Potgiet er Park	Develo pment of Potgiet er Park comple ted by 30 June 2025	Makhado Municipali ty	INCOME	4 000 000,00	6 000 000,00	_	
Basic service delivery and infrastr ucture develop ment	Roa ds, Brid ges and Stor m wate r	Accessi ble basic and infrastr ucture service s	Upgradin g of roads at Ha- Tshikota :1390,131 0 & 1300	Upgrad ing of roads at Ha- Tshiko ta :1390,1 310 & 1300	Upgrad ing of roads at Ha- Tshiko ta :1390,1 310 & 1300 comple ted by 30 June 2026	Makhado Municipali ty	INCOME		_	5 000 000,00	

Basic service delivery and infrastr ucture develop ment	Roa ds, Brid ges and Stor m wate r	Accessi ble basic and infrastr ucture service s	Upgradin g of roads at Extension 13	Upgrad ing of roads at Extensi on 13	Upgrad ing of roads at Extensi on 13 comple ted by 30 June 2025	Makhado Municipali ty	INCOME	_	2 500 000,00		
Basic service delivery and infrastr ucture develop ment	Roa ds, Brid ges and Stor m wate r	Accessi ble basic and infrastr ucture service s	Upgradin g of Madombi dzha (50/50) ,Ramants ha to Ravele access road	Upgrad ing of Madom bidzha (50/50) ,Raman tsha to Ravele access road	Upgrad ing of Madom bidzha (50/50) ,Raman tsha to Ravele access road comple ted by 30 June 2024	Makhado Municipali ty	INCOME	1 300 000,00	_	_	

Basic service delivery and infrastr ucture develop mentRo ds Bri ge. and ge. and r	, ble basic s and d infrastr or ucture service	Upgradin g of Rathidili ring road	Upgrad ing of Rathidi li ring road	Upgrad ing of Rathidi li ring road comple ted by 30 June 2026	Makhado Municipali ty	INCOME	_	_	1 500 000,00	
Basic Ro service ds, delivery Bri and ge- infrastr an- ucture Sto ment wa r	, ble basic s and d infrastr or ucture service	Road from Tshiozwi Mufhanda ni to T - juction at Madombi dzha Ravele internal road	Road from Tshioz wi Mufha ndani to T - juction at Madom bidzha Ravele interna l road	Road from Tshioz wi Mufha ndani to T - juction at Madom bidzha Ravele interna l road comple ted by 30 June 2026	Makhado Municipali ty	INCOME		2 500 000,00	1 500 000,00	

Basic service delivery and infrastr ucture develop ment	Roa ds, Brid ges and Stor m wate r	Accessi ble basic and infrastr ucture service s	Upgradin g of road leading to Mavhoyi FET College	Upgrad ing of road leading to Mavho yi FET College	Upgrad ing of road leading to Mavho yi FET College comple ted by 30 June 2024	Makhado Municipali ty	INCOME	1 300 000,00	_	_	
Basic service delivery and infrastr ucture develop ment	Roa ds, Brid ges and Stor m wate r	Accessi ble basic and infrastr ucture service s	Upgradin g of Tshino access road	Upgrad ing of Tshino access road	Upgrad ing of Tshino access road comple ted by 30 June 2024	Makhado Municipali ty	INCOME	1 300 000,00	_	-	

Basic service delivery and infrastr ucture develop ment	Roa ds, Brid ges and Stor m wate r	Accessi ble basic and infrastr ucture service s	Tshivhuy uni Sports Facility	Tshivh uyuni Sports Facility	Tshivh uyuni Sports Facility comple ted by 30 June 2024	Makhado Municipali ty	INCOME	4 500 000,00	_	_	
Basic service delivery and infrastr ucture develop ment	Roa ds, Brid ges and Stor m wate r	Accessi ble basic and infrastr ucture service s	Dzanani Taxi Rank and Market stalls	Dzanan i Taxi Rank and Market stalls	Dzanan i Taxi Rank and Market stalls comple ted by 30 June 2024	Makhado Municipali ty	INCOME	32 164 463,00	_	_	

Basic	Roa	Accessi				Makhado					
service	ds,	ble			Upgrad	Municipali					
delivery	Brid	basic			ing of	ty					
and	ges	and			Road	5					
infrastr ucture	and	infrastr									
develop	Stor	ucture			fromVl						
ment	m	service		Upgrad	eifonte						
	wate	S		ing of	in						
	r			Road	Clinic						
				fromVl	to						
				eifonte	Chris						
			Upgradin	in	Hani						
			g of Road	Clinic	via						
			fromVleif	to	Pentec						
			ontein	Chris	ostal						
			Clinic to	Hani	Church						
			Chris	via	comple						
			Hani via	Pentec	ted by				15		
			Pentecost	ostal	30 June			1 200	000		
			al Church	Church	2025		INCOME	000,00	000,00	-	
Basic	Roa	Accessi			State	Makhado					
service	ds,	ble			of the	Municipali					
delivery	Brid	basic			Art	ty					
and infrastr	ges	and			Hall at	_					
ucture	and	infrastr		State	Otto's						
develop	Stor	ucture	State of	of the	Hoogte						
ment	m	service	the Art	Art							
	wate	S	Hall at	Hall at	comple ted by				2		
	r				-					15,000	
			Otto's	Otto's	30 June		INCOME		000	15 000	
			Hoogte	Hoogte	2026		INCOME	-	000,00	000,00	

Basic service delivery and infrastr ucture develop ment	Roa ds, Brid ges and Stor m wate r	Accessi ble basic and infrastr ucture service s	Proposed road from Songozwi (Tourism	Propos ed road from Songoz wi (Touris m Park) to Erroam	Propos ed road from Songoz wi (Touris m Park) to Erasm us street comple tod by	Makhado Municipali ty					
			-	-					8		
			Erasmus street	us street	30 June 2026		INCOME	-	000 000,00	12 000 000,00	

Basic	Roa	Accessi				Makhado					
service delivery	ds,	ble			Develo	Municipali					
and	Brid	basic			pment	ty					
infrastr	ges and	and infrastr			of						
ucture	Stor	ucture			roads						
develop	m	service		Develo	and						
ment	wate	S		pment	storm						
	r			of	water						
				roads	at						
				and	South						
				storm	of						
			Developm	water	Pretori						
			ent of	at	us for						
			roads and	South	700						
			stormwat	of	new						
			er at	Pretori	stands						
			South of	us for	and						
			Pretorius	700	Tshiko						
			for 700	new	ta 164						
			new	stands	new						
			stands	and	stands						
			and	Tshiko	comple						
			Tshikota	ta 164	ted by				60		
			164 new	new	30 June			45 000	000	44 900	
			stands	stands	2026		INCOME	000,00	000,00	000,00	

Basic	Roa	Accessi				Makhado					
service	ds,	ble			Rehabi	Municipali					
delivery and	Brid	basic			litation	ty					
infrastr	ges	and			of						
ucture	and	infrastr			Breda						
develop	Stor	ucture service		Rehabi	street						
ment	m wate		Rehabilita	litation	comple						
	r	3	tion of	of	ted by						
	-		Breda	Breda	30 June			5 000			
			street	street	2024		INCOME	000,00	-	-	
Basic	Roa	Accessi			New	Makhado					
service	ds,	ble			Council	Municipali					
delivery and	Brid	basic			Chamb	ty					
infrastr	ges	and			er						
ucture	and	infrastr		New	comple						
develop	Stor	ucture	New	Council	ted by				10		
ment	m wate	service s	Council	Chamb	30 June				000	24 000	
	r	3	Chamber	er	2025		INCOME	-	000,00	000,00	

Basic	Roa	Accessi				Makhado					
service	ds,	ble			Waterv	Municipali					
delivery and	Brid	basic			al	ty					
infrastr	ges	and			creche						
ucture	and	infrastr			ring						
develop	Stor	ucture service		Waterv	road to						
ment	m wate			al	ZCC						
	r	3	Waterval	creche	Church						
	-		creche	ring	comple						
			ring road	road to	ted by				12		
			to ZCC	ZCC	30 June				600		
			Church	Church	2025		INCOME	-	000,00	-	
Basic	Roa	Accessi				Makhado					
service	ds,	ble			Mbaval	Municipali					
delivery and	Brid	basic			а	ty					
infrastr	ges	and			Bridge						
ucture	and Stor	infrastr			comple						
develop	Stor m	ucture service		Mbaval	ted by						
ment	wate		Mbavala	а	30 June			10 000			
	r		Bridge	Bridge	2024		INCOME	000,00	-	-	

Basic	Roa	Accessi				Makhado					
service	ds,	ble			Constr	Municipali					
delivery	Brid	basic			uction	ty					
and	ges	and			of	5					
infrastr ucture	and	infrastr			Verrey						
develop	Stor	ucture		Consta	5						
ment	m	service		Constr	ne						
	wate	S		uction	street						
	r		Construct	of	comple						
			ion of	Verrey	ted by				10		
			Verreyne	ne	30 June			1 200	000		
			street	street	2025		INCOME	000,00	000,00	-	
Basic	Roa	Accessi				Makhado					
service	ds,	ble			Constr	Municipali					
delivery	Brid	basic			uction	ty					
and infrastr	ges	and			of						
ucture	and	infrastr			Bronne						
develop	Stor	ucture		Constr	street						
ment	m	service	Construct	uction	comple						
	wate	S	ion of	of	ted by				10		
	r							1 200			
			Bronne	Bronne	30 June		INCOME	1 200	000		
			street	street	2025		INCOME	000,00	000,00	-	
Basic service	Roa	Accessi				Makhado					
delivery	ds,	ble			Mingar	Municipali					
and	Brid	basic			d	ty					
infrastr	ges	and			bridge						
ucture	and Stor	infrastr			comple						
develop		ucture service		Mingar	ted by				10		
ment	m wate		Mingard	d	30 June				000		
	r	S	bridge	u bridge	2025		INCOME	_	000,00	_	
	1		briuge	briuge	2023		INCOME	-	000,00	=	

Basic service delivery and infrastr ucture develop ment	Roa ds, Brid ges and Stor m	Accessi ble basic and infrastr ucture service	Upgradin	Upgrad ing of	Upgrad ing of road to Vleifon tein Cemete	Makhado Municipali ty					
	wate r	S	g of road to Vleifontei n Cemetery	road to Vleifon tein Cemete ry	ry comple ted by 30 June 2026		INCOME	1 200 000,00	_	15 000 000,00	
Basic service delivery and infrastr ucture develop ment	Roa ds, Brid ges and Stor m wate r	Accessi ble basic and infrastr ucture service s	Upgradin g of Tshivhuy uni Access road	Upgrad ing of Tshivh uyuni Access road	Upgrad ing of Tshivh uyuni Access road comple ted by 30 June 2024	Makhado Municipali ty	INCOME	1 200 000,00	_	_	

Basic service delivery and infrastr ucture develop ment	Roa ds, Brid ges and Stor m wate r	Accessi ble basic and infrastr ucture service s	Waterval Sports Facility Phase 2	Waterv al Sports Facility Phase 2	Waterv al Sports Facility Phase 2 comple ted by 30 June 2024	Makhado Municipali ty	INCOME	5 000 000,00	_	_	
Basic service delivery and infrastr ucture develop ment	Roa ds, Brid ges and Stor m wate r	Accessi ble basic and infrastr ucture service s	Upgradin g of Rabali to Divhani Access Road	Upgrad ing of Rabali to Divhan i Access Road	Upgrad ing of Rabali to Divhan i Access Road comple ted by 30 June 2024	Makhado Municipali ty	INCOME	1 200 000,00			

Basic	Buil	Accessi			Ring	Makhado					
service	ding	ble			road	Municipali					
delivery and	and	basic			from	ty					
infrastr	con	and			Nwaxi						
ucture	stru	infrastr		Ring	nyamai						
develop	ctio n	ucture service		road	to						
ment	"	S		from	Tshivh						
		0	Ring road	Nwaxi	ade ,						
			from	nyamai	Mavhin						
			Nwaxinya	to	a to						
			mai to	Tshivh	Bunge						
			Tshivhad	ade ,	ni						
			е,	Mavhin	comple						
			Mavhina	a to	ted by						
			to	Bunge	30 June			1 200			
			Bungeni	ni	2024		INCOME	000,00	-	-	
Basic	Buil	Accessi				Makhado					
service delivery	ding	ble			Lutana	Municipali					
and	and con	basic and			ndwa	ty					
infrastr	stru	infrastr			Bridge						
ucture	ctio	ucture			&						
develop ment	n	service		Lutana	Access						
ment		S		ndwa	Road						
				Bridge	Phase						
			Lutanand	&	2						
			wa Bridge	Access	comple						
			& Access	Road	ted by			F F 0 0			
			Road	Phase	30 June			5 500			
			Phase 2	2	2024		INCOME	000,00	-	-	

Basic service delivery and infrastr ucture develop ment	Buil ding and con stru ctio n	Accessi ble basic and infrastr ucture service s	Upgradin g of Dambuwo to Mathugan a access Road	Upgrad ing of Dambu wo to Mathug ana access Road	Upgrad ing of Dambu wo to Mathug ana access Road comple ted by 30 June 2024	Makhado Municipali ty	INCOME	1 200 000,00	-	_	
Basic service delivery and infrastr ucture develop ment	Buil ding and con stru ctio n	Accessi ble basic and infrastr ucture service s	Makatu to Tshikota Road	Makatu to Tshiko ta Road	Makatu to Tshiko ta Road comple ted by 30 June 2024	Makhado Municipali ty	INCOME	4 996 155,82	-		

Basic service delivery and infrastr ucture develop ment	Buil ding and con stru ctio n	Accessi ble basic and infrastr ucture service s	Construct ion of Verreyne street	Constr uction of Verrey ne street	Constr uction of Verrey ne street comple ted by 30 June 2026	Makhado Municipali ty	INCOME	1 200 000,00	10 000 000,00	10 000 000,00	
Basic service delivery and infrastr ucture develop ment	Buil ding and con stru ctio n	Accessi ble basic and infrastr ucture service s	Admin Block for Traffic station at Waterval Region	Admin Block for Traffic station at Waterv al Region	Admin Block for Traffic station at Waterv al Region comple ted by 30 June 2026	Makhado Municipali ty	INCOME	1 300 000,00	20 000 000,00	20 000 000,00	

Basic service delivery and infrastr ucture develop ment	Buil ding and con stru ctio n	Accessi ble basic and infrastr ucture service s	Upgradin g of Ring road from Nwaxinya mai to	Upgrad ing of Ring road from Nwaxi nyamai to Tshivh	Upgrad ing of Ring road from Nwaxi nyamai to Tshivh ade, Mavhin a to Bunge	Makhado Municipali ty					
			road from Nwaxinya mai to	nyamai to Tshivh	Mavhin a to Bunge						
			Tshivhad e , Mavhina to	ade , Mavhin a to Bunge	ni comple ted by 30 June			1 200			
			Bungeni	ni	2024		INCOME	000,00	-	-	

Basic service delivery and infrastr ucture develop ment	Buil ding and con stru ctio n	Accessi ble basic and infrastr ucture service s	Upgrade of Access Roads to New Rugby stadium	Upgrad e of Access Roads to New Rugby stadiu m	Upgrad e of Access Roads to New Rugby stadiu m comple ted by 30 June 2025	Makhado Municipali ty	INCOME	5 000 000,00	5 000 000,00	_	
Basic service delivery and infrastr ucture develop ment	Buil ding and con stru ctio n	Accessi ble basic and infrastr ucture service s	Upgradin g of Sivananda street	Upgrad ing of Sivana nda street	Upgrad ing of Sivana nda street comple ted by 30 June 2025	Makhado Municipali ty	INCOME	5 000 000,00	3 000 000,00	_	

Basic service delivery and infrastr ucture develop ment	Buil ding and con stru ctio n	Accessi ble basic and infrastr ucture service s	Admin block and trafic station - Luvuvhu	Admin block and trafic station - Luvuvh u	Admin block and trafic station - Luvuvh u comple ted by 30 June 2024	Makhado Municipali ty	INCOME	1 000 000,00		
Basic service delivery and infrastr ucture develop ment	Buil ding and con stru ctio n	Accessi ble basic and infrastr ucture service s	Extension of Library Building	Extensi on of Library Buildin g	Extensi on of Library Buildin g comple ted by 30 June 2024	Makhado Municipali ty	INCOME	700 000,00		

Basic service delivery and infrastr ucture develop ment	Buil ding and con stru ctio n	Accessi ble basic and infrastr ucture service s	Electrical Worksho p- trucks parking paving & standby	Electri cal Works hop- trucks parkin g paving & standb y quarter	Electri cal Works hop- trucks parkin g paving & standb y quarter s comple ted by 30 June	Makhado Municipali ty		750		
			quarters	s qualter	2024		INCOME	000,00	-	

Basic	Buil	Accessi				Makhado				
service delivery	ding	ble			Additio	Municipali				
and	and	basic			nal 4	ty				
infrastr	con stru	and infrastr			rooms					
ucture	ctio	ucture			-					
develop	n	service		Additio	Standb					
ment		S		nal 4	у					
				rooms	Quarte					
				-	rs					
			Additiona	Standb	comple					
			l 4 rooms	у	ted by					
			- Standby	Quarte	30 June			450		
			Quarters	rs	2024		INCOME	000,00		
Basic	Buil	Accessi				Makhado				
service delivery	ding	ble			Clearvi	Municipali				
and	and	basic			ew	ty				
infrastr	con stru	and infrastr			Fence-					
ucture	ctio	ucture			Makha					
develop ment	n	service		Clearvi	do					
ment		S		ew	Traffic					
			Clearview	Fence-	Station					
			Fence-	Makha	comple					
			Makhado	do	ted by				2	
			Traffic	Traffic	30 June				200	
			Station	Station	2025		INCOME		000,00	

Basic service delivery and infrastr ucture develop ment	Buil ding and con stru ctio n	Accessi ble basic and infrastr ucture service s	Clearview Fence- Waterval Traffic Station	Clearvi ew Fence- Waterv al Traffic Station	Clearvi ew Fence- Waterv al Traffic Station comple ted by 30 June 2025	Makhado Municipali ty	INCOME		2 200 000,00	
Basic service delivery and infrastr ucture develop ment	Buil ding and con stru ctio n	Accessi ble basic and infrastr ucture service s	Erection of Filing Shelves for Licensing	Erectio n of Filing Shelves for Licensi ng	Erectio n of Filing Shelves for Licensi ng comple ted by 30 June 2024	Makhado Municipali ty	INCOME	800 000,00		

Basic service delivery and infrastr ucture develop ment	Buil ding and con stru ctio n	Accessi ble basic and infrastr ucture service s	Clearview Fence - Dzanani Traffic	Clearvi ew Fence - Dzanan i Traffic	Clearvi ew Fence - Dzanan i Traffic comple ted by 30 June 2025	Makhado Municipali ty	INCOME	2 200 000,00	
Basic service delivery and infrastr ucture develop ment	Buil ding and con stru ctio n	Accessi ble basic and infrastr ucture service s	Clearview Fence - Luvuvhu Traffic	Clearvi ew Fence - Luvuvh u Traffic	Clearvi ew Fence - Luvuvh u Traffic comple ted by 30 June 2025	Makhado Municipali ty	INCOME	2 200 000,00	

Basic service delivery and infrastr ucture develop ment	Cem eter y fenc ing	Accessi ble basic and infrastr ucture service s	Cemetery	Cemete ry	Cemete ry fencing comple ted by 30 June	Makhado Municipali ty		Fencing of cemeteries at Maduwa and Tshituni tsha fhasi, Ramantsha,M aguvhuni 4 000 000,00	Fencing of cemeterie s Musekwa Ngundu, Magau,M ulima Thondoni, Mpofu 4 000 000,00	Fencing of cemetries Tshiozwi, Elim, Ha Mutsha 4 000 000,00	
Basic service delivery and infrastr ucture develop ment	Buil ding and con stru ctio n	Accessi ble basic and infrastr ucture service s	fencing Parking Bays for customer - Traffic	fencing Parkin g Bays for custom er - Traffic	2025 Parkin g Bays for custom er - Traffic comple ted by 30 June 2026	Makhado Municipali ty	INCOME		150 000,00	100 000,00	

Basic service delivery and infrastr ucture develop ment	Buil ding and con stru ctio n	Accessi ble basic and infrastr ucture service s	Refurbish ment of Cattle Pound (feasibility study,sur vey,plan, constructi	Refurbi shment of Cattle Pound (feasibil ity study,s urvey,p lan, constr	Refurbi shment of Cattle Pound (feasibil ity study,s urvey,p lan, constr uction) comple ted by 30 June	Makhado Municipali ty			3	10 000	
			constructi on)	constr uction)	30 June 2026		INCOME	-	500 000,00	10 000	

Basic	Was	Promot			Rehabi	Makhado				
service	te	e		Rehabi	litation	Municipali				
delivery	man	commui		litation	of old	ty				
and	age	nity		of old	landfill	-5				
infrastr ucture	men	safety								
develop	t	and		landfill	site					
ment		environ		site	(Vonde					
		mental		(Vonde	ling)					
		welfare		ling)	Phase					
				Phase	2					
				2	(Constr					
			Rehabilit	(Constr	uction					
			ation of	uction	of					
			old	of	evapor					
			landfill	evapor	ation					
			site	ation	pond,					
			(Vondelin	pond,	ablutio					
			g) Phase 2	ablutio	n					
			(Construc	n	facilitie					
			tion of	facilitie	S,					
			evaporati	S,	plantin					
			on pond,	plantin	g					
			ablution	g	vegetat					
			facilities,	vegetat	ion,					
			planting	ion,	draina					
			vegetatio	draina	ge and					
			n,	ge and	storm					
			drainage	storm	water					
			and storm	water	system					
			water	system	s) by					
			systems)	s)	June			5 000		
				-	2024		INCOME	000,00		

Basic	Was	Promot			Weigh	Makhado					
service	te	е			bridge	Municipali					
delivery and	man	commui			for	ty					
infrastr	age	nity			Dzanan						
ucture	men t	safety and		Weigh	i refuse						
develop	L	environ		bridge	transfe						
ment		mental	Weigh	for	r						
		welfare	bridge for	Dzanan	station						
			Dzanani	i refuse	comple						
			refuse	transfe	ted by						
			transfer	r	30 June				1 500	200	
			station	station	2026		INCOME	-	000,00	000,00	
Basic	Was	Promot			Weigh	Makhado					
service	te	e .			bridge	Municipali					
delivery and	man	commui			for	ty					
infrastr	age men	nity safety			Makha						
ucture	t	and		Weigh	do						
develop ment	•	environ		bridge	Landfil						
ment		mental	Weigh	for	l site						
		welfare	bridge for	Makha	comple						
			Makhado	do	ted by						
			Landfill	Landfil	30 June				4 000	400	
			site	l site	2026		INCOME	-	000,00	000,00	

Basic service delivery and infrastr ucture develop ment	Was te man age men t	Promot e commui nity safety and environ mental welfare	Developm ent of Animal Carcasses Decompo sing	Develo pment of Animal Carcas ses Decom posing	Develo pment of Animal Carcas ses Decom posing Facility comple ted by 30 June	Makhado Municipali ty		1 000	1 200	
			Facility	Facility	2026		INCOME	000,00	000,00	

Basic service delivery and infrastr ucture develop ment	Was te man age men t awa rene ss	Promot e commui nity safety and environ mental welfare	Nakisani Vhupo Hashu (to augment EPWP incentive grand and Clean-up campaign	Nakisa ni Vhupo Hashu (to augme nt EPWP incenti ve grand and Clean- up campai	Nakisa ni Vhupo Hashu (to augme nt EPWP incenti ve grand and Clean- up campai gn) comple ted by 30 June	Makhado Municipali ty				
)	gn)	2024		INCOME	Operational		

Basic service delivery and	s and	Promot e commui	N1 Tourism Park	N1 Touris m Park	N1 Touris m Park	Makhado Municipali ty					
infrastr ucture develop ment	recr eati on	nity safety and environ mental welfare	Inclusive of Arts and Craft Centre (Phase2) and 3	Inclusi ve of Arts and Craft Centre (Phase 2) and 3	Inclusi ve of Arts and Craft Centre (Phase 2) and 3 comple ted by 30 June 2026		INCOME	1 000 000,00	10 000 000,00	30 000 000,00	
Municip la instituti onal develop ment and Tranfor mation	Info rma tion Tec hno logy	Good govern ance and adminis trative excelle nce	Connectiv ity proposed Levubu Regional Office	Connec tivity propos ed Levubu Region al Office	Connec tivity propos ed Levubu Region al Office	Makhado Municipali ty	INCOME	150 000,00			

Municip la instituti onal develop ment and Tranfor mation	Info rma tion Tec hno logy	Good govern ance and adminis trative excelle nce	Network Refresher	Networ k Refres her	Networ k Refres her	Makhado Municipali ty	INCOME	500 000,00		
Municip la instituti onal develop ment and Tranfor mation	Info rma tion Tec hno logy	Good govern ance adminis trative excelle nce	Exend existing wireless connectivi ty from chambers to Offices	Exend existin g wireles s connec tivity from chamb ers to Offices	Exend existin g wireles s connec tivity from chamb ers to Offices	Makhado Municipali ty	INCOME	300 000,00		

Municip la instituti onal develop ment and Tranfor mation	Info rma tion Tec hno logy	Good govern ance adminis trative excelle nce	Phase 3 VOIP - Regional Offices & Dzanani Traffic	Phase 3 VOIP - Region al Offices & Dzanan i Traffic Station	Phase 3 VOIP - Region al Offices & Dzanan i Traffic Station comple ted by 30 June	Makhado Municipali ty	INCOME	403			
			Station	Station	2024		INCOME	305,00	-	-	

Municip la instituti onal develop ment and Tranfor mation	Info rma tion Tec hno logy	Good govern ance and adminis trative excelle nce	LAN cabling new Traffic & Licensing Admin Block,	LAN cabling new Traffic & Licensi ng Admin Block,	LAN cabling new Traffic & Licensi ng Admin Block, Kort street, LTT comple	Makhado Municipali ty					
			Kort street,	Kort street,	ted by 30 June			1 500			
			LTT	LTT	2024		INCOME	000,00	-	-	
Municip la instituti onal develop ment and Tranfor mation	Info rma tion Tec hno logy	Good govern ance and adminis trative excelle nce	New LAN cabling Waterval Regional Office	New LAN cabling Waterv al Region al Office	New LAN cabling Waterv al Region al Office comple ted by 30 June 2024	Makhado Municipali ty	INCOME	300 000,00			

Municip la instituti onal develop ment and Tranfor mation	Info rma tion Tec hno logy	Good govern ance adminis trative excelle nce	Microsoft Office 365 Business Standard License 350	Micros oft Office 365 Busine ss Standa rd License 350	Micros oft Office 365 Busine ss Standa rd License 350 comple ted by 30 June 2024	Makhado Municipali ty	INCOME	1 600		
Municip la instituti onal develop ment and Tranfor mation	Info rma tion Tec hno logy	Good govern ance and adminis trative excelle nce	Mimecast Email Gateway 350 License	Mimec ast Email Gatewa y 350 License	Mimec ast Email Gatewa y 350 License comple ted by 30 June 2024	Makhado Municipali ty	INCOME	<u>000,00</u> 900 000,00	 	

Municip la instituti onal develop ment and Tranfor mation	Info rma tion Tec hno logy	Good govern ance and adminis trative excelle nce	Renew 4 Servers' Warrante e	Renew 4 Servers ' Warra ntee	Renew 4 Servers ' Warra ntee comple ted by 30 June 2024	Makhado Municipali ty	INCOME	500 000,00	_	-	
Municip la instituti onal develop ment and Tranfor mation	Info rma tion Tec hno logy	Good govern ance adminis trative excelle nce	iFMS server & Technolo gy upgrade & Software	iFMS server & Techno logy upgrad e & Softwa re	iFMS server & Techno logy upgrad e & Softwa re comple ted by 30 June 2024	Makhado Municipali ty	INCOME	750 000,00	-		

Municip la instituti onal develop ment and Tranfor mation	Info rma tion Tec hno logy	Good govern ance and adminis trative excelle nce	Server Ilo 4 Licenses	Server Ilo 4 License s	Server Ilo 4 License s comple ted by 30 June 2024	Makhado Municipali ty	INCOME	60 000,00	_	_	
Municip la instituti onal develop ment and Tranfor mation	Info rma tion Tec hno logy	Good govern ance and adminis trative excelle nce	Dedicated DR Internet Line	Dedica ted DR Interne t Line	Dedica ted DR Interne t Line comple ted by 30 June 2024	Makhado Municipali ty	INCOME	100			
Municip la instituti onal develop ment and Tranfor mation	Info rma tion Tec hno logy	Good govern ance and adminis trative excelle nce	Implemen t Disaster Recovery Architect ure	Imple ment Disaste r Recove ry Archite cture	Imple ment Disaste r Recove ry Archite cture comple ted by 30 June 2026	Makhado Municipali ty	INCOME		500 000,00	500 000,00	

Municip la instituti onal develop ment	Info rma tion Tec hno	Good govern ance and adminis		Server	Server Room Enviro nment al	Makhado Municipali ty					
and Tranfor mation	logy	trative excelle nce	Server Room Environm ental managem ent	Room Enviro nment al manag ement	manag ement system comple ted by 30 June		INCOME	200			
Municip la instituti onal develop ment and Tranfor mation	Info rma tion Tec hno logy	Good govern ance and adminis trative excelle nce	Flood diversion system to protect server room	Flood diversi on system to protect server room	2024 Flood diversi on system to protect server room comple ted by 30 June 2026	Makhado Municipali ty	INCOME	-	_	- 300 000,00	
Municip la instituti onal develop ment and	Info rma tion Tec hno logy	Good govern ance and adminis trative	VOIP Devices & Program ming - New Block TEL	VOIP Device s & Progra mming - New	VOIP Device s & Progra mming - New	Makhado Municipali ty	INCOME	600 000,00			

Tranfor mation		excelle nce		Block TEL	Block TEL comple ted by 30 June 2024					
Municip la instituti onal develop ment and Tranfor mation	Info rma tion Tec hno logy	Good govern ance and adminis trative excelle nce	PMD Software	PMD Softwa re	PMD Softwa re comple ted by 30 June 2024	Makhado Municipali ty	INCOME	1 200 000,00		
Municip la instituti onal develop ment and Tranfor mation	Info rma tion Tec hno logy	Good govern ance adminis trative excelle nce	Electronic Records Managem ent File Plan update	Electro nic Record s Manag ement File Plan update	Electro nic Record s Manag ement File Plan update comple ted by 30 June 2024	Makhado Municipali ty	INCOME	500 000,00		

Municip	Info	Good				Makhado				
la	rma	govern			Electro	Municipali				
instituti onal	tion	ance			nic	ty				
develop	Тес	and			Signatu					
ment	hno	adminis trative			re					
and	logy	excelle		Electro	Busine					
Tranfor mation		nce		nic	SS					
mation				Signatu	Proces					
			Electronic	re	s and					
			Signature	Busine	System					
			Business	SS	comple					
			Process	Proces	ted by					
			and	s and	30 June			250		
			System	System	2024		INCOME	000,00		
Municip	Info	Good			Sound	Makhado				
la instituti	rma	govern			and	Municipali				
onal	tion	ance and			Record	ty				
develop	Tec	adminis			ing					
ment and	hno	trative		Sound	Syste					
Tranfor	logy	excelle		and	m for Exco					
mation		nce	Sound	Record	Chamb					
			and	ing Syste	er					
			Recordin	m for	comple					
			g System	Exco	ted by					
			for Exco	Chamb	30 June					
			Chamber	er	2024			500		
							INCOME	000,00		

Good	Pub	Good	Ward	Ward	Ward	Makhado		operational		
Gover	lic	govern	Committe	Commi	Commi	Municipali		-		
nance	Part	ance	es	ttees	ttees	ty				
and	icip	and	program	progra	progra					
Public	atio	admini	me	mme	mme					
Partici	n	strativ			comple ted by					
pation		e			30 June					
F		excelle			2024					
		nce					INCOME			
Good	Bur	Good			D	Makhado	INCOME	operational	[
					Bursar	Municipali	INCOME	operational		
Gover	sary	govern			y conditi	ty				
nance		ance			onal	-				
and		and			grant					
Public		admini		Bursar	comple					
Partici		strativ		у	ted by					
pation		е	Bursary	conditi	30 June					
		excelle	condition	onal	2024					
		nce	al grant	grant						
Good	Pov	Good	Poverty	Povert	Povert	Makhad		operational		
Gover	erty	govern	alleviatio	у	у	0				
nance	alliv	ance	n	alleviat	alleviat	Municip				
and	iati	and	program	ion	ion	ality				
Public	on	admini	mes	progra	progra mmes	-				
Partici	pro	strativ		mmes	comple					
pation	gra	е			ted by					
·	mm	excelle			30 June		INCOME			

	е	nce			2024					
Good	Spe	Good	Special	Special	Special	Makhad		operational		
Gover	cial	govern	program	progra	progra	0		-		
nance	pro	ance	mes	mmes	mmes	Municip				
and	gra	and			comple ted by	ality				
Public	mm	admini			30 June					
Partici	е	strativ			2024					
pation		e								
		excelle								
		nce					INCOME			
Good Governan	Disa	Good	Disaster	Disaster	Disaster	Makhado		operational	operational	
ce and	ster	governa	fund	fund	fund	Municipali				
Public Participati	fund	nce and administ				ty				
on		rative								
		excellen								
		ce					INCOME			
Municip	Reve	Sound	Revenue	Revenue	Revenue enhance	Makhado Muusi sin sli		operational	operational	
al financia	nue Man	financial manage	enhanceme nt strategy	enhance ment	ment	Municipali ty				
l	age	ment	review	strategy	strategy					
viability	ment	and		review	review comple					
and		viability			ted by					
manage ment					30 June					
ment					2024		INCOME			

Municip	Budg	Sound	Draft	Draft	Draft	Makhado		operational		
al	et	financial	budget	budget	budget	Municipali				
financia	and	manage			by	ty				
1	Repo	ment			March					
viability	rting	and			2024					
and		viability								
manage										
ment							INCOME			
Municip	Budg	Sound	Final	Final	Final	Makhado		operational		
al	et	financial	budget	budget	budget	Municipali				
financia	and	manage			by April	ty				
1	Repo	ment			2024					
viability	rting	and								
and		viability								
manage										
ment							INCOME			
Municip	Budg	Sound	Financial	Financia	Financia	Makhado		operational		
al	et	financial	statements	1	1	Municipali				
financia	and	manage		stateme	stateme	ty				
1	Repo	ment		nts	nts by					
viability	rting	and			June					
and		viability			2024					
manage										
ment										

			0 51								
Municip	Budg	Sound	Section 71	Section	Section	Makhado	INCOME	operational			
al	et	financial	report	71	71	Municipali					
financia	and	manage	submission	report	report	ty					
1	Repo	ment		submissi	submissi						
viability	rting	and		on	on by						
and		viability			June						
manage					2024						
ment											
Municip	Budg	Sound	Mid-year	Mid-year	Mid-year	Makhado	INCOME	operational	operational		
al	et	financial	Budget	Budget	Budget	Municipali					
financia	and	manage	adjustment	adjustm	adjustm	ty					
1	Repo	ment	report	ent	ent						
viability	rting	and		report	report						
and		viability			by						
manage		_			Februar						
ment					y 2024						
Spatial	Tow	Advanc	Dermarcat	Dermar	Dermar	Makhado	INCOME	operational			
Rational	n	е	ion of	cation	cation	Municipali		-			
е	Plan	Spatial	Sites	of Sites	of Sites	ty					
	ning	Plannin	bites	of bites	comple	_					
					ted by						
	Serv	g			30 June						
	ices				2024						
Spatial	Tow	Advanc	Transport	Transp	Transp	Makhado	INCOME	1000 000		<u> </u>	
Rational	n	e	Plan	ort Plan	ort Plan	Municipali					
e	Plan	Spatial	1 1011	0111111	complet	ty					
-		-			ed by	-2					
	ning	Plannin			June						
	Serv	g			2024						

	ices									
	ices									
Spatial	Tow	Advanc	Environme	Environ	Environ	Makhado	INCOME	3000 000		
Rational	n	е	ntal	mental	mental	Municipali				
е	Plan	Spatial	Manageme	Manage	Manage	ty				
	ning	Plannin	nt Plan	ment	ment					
	Serv	g		Plan	Plan by					
	ices				June					
					2024					
Spatial	Tow	Advanc	Land Audit	Land	Land	Makhado	INCOME	1000 000		
Rational	n	е	Report	Audit	Audit	Municipali				
е	Plan	Spatial		Report	Report	ty				
	ning	Plannin			by June					
	Serv	g			2024					
	ices									
Spatial	Tow	Advanc	Densificati	Densific	Densific	Makhado	INCOME	operational		
Rational	n	е	on policy	ation	ation	Municipali				
е	Plan	Spatial		policy	policy	ty				
	ning	Plannin			by June					
	Serv	g			2024					
	ices									
Spatial	Tow	Advanc	Pricint	Pricint	Pricint	Makhado	INCOME	operational		
Rational	n	е	Plan	Plan	Plan by	Municipali				
е	Plan	Spatial			June	ty				
	ning	Plannin			2024					
	Serv	g								
	ices									

Rational encsettlem plansettlem plansettlem ent plan by June 2024Municipali tyPSpatial planPlan planSpatial plansettlem ent plan by June 2024Municipali tySpatial eTow planAdvanc eSpatial Developme nt ramewor k and Land Use Manageme nt Plan by June personSpatial Develop ment Framewor Pramewor Framewor Pramewor <th>Spatial</th> <th>Tow</th> <th>Advanc</th> <th>Human</th> <th>Human</th> <th>Human</th> <th>Makhado</th> <th>INCOME</th> <th>operational</th> <th></th> <th></th>	Spatial	Tow	Advanc	Human	Human	Human	Makhado	INCOME	operational		
e ning ServicePlan Plannin 								moonil	- F		
ning Serv icesPlannin gPlannin gPlannin gSpatial DevelopmeSpatial Develop ment Framewor ork and Land UseSpatial Develop ment Framewor ork and Land UseMakhado Municipali TyINCOMEoperationalBasic Servic eInfr astr ble eAdvarse eSpatial Developme ment Framewor Manageme ment Plan Plan Plan The Plan to a str pelveSpatial ment Framewor Manageme ment Plan tyoperational ment plan tyoperational ment plan tyBasic e uctu pelve rem atint infrastr indicati infrastrAccessi i infrastrInfrastr infrastrSpatial spatial spatial ment plan infrastrSpatial polve spatial ment plan plan tyMakhado Municipali tyInfrastr infrastrAccessi i infrastrInfrastr i infrastrInfrastr i infrastrInfrastr i infrastrInfrastr i infrastrInfrastr i <th>е</th> <th></th> <th></th> <th></th> <th></th> <th></th> <th>-</th> <th></th> <th></th> <th></th> <th></th>	е						-				
Serv icesg gImage of the serviceg gImage of the serviceg 			-	Press	one prom	-					
icesicesicesicesicesicesicesicesSpatialSpatialSpatialSpatialSpatialSpatialSpatialMakhadoNINCOMEoperationaloperationalInternationaloperationalIntern		_									
Rational eneDevelopme spatialDevelopme ntDevelop mentMunicipali tyPlan spatialSpatialntmentmentmenttyning Serv icesgkand Landork and ork andork and LandlandlandicesgUseLandLandlandlandManageme nt PlanUseUseUselandlandManageme nt Plannt PlanManageManagelandJune ServicastrbleintplanplanBasic ServicInfr astrAccessiinfrastinfrastinfrastment planplaninfrastinfrastinfrastinfrastinfrastinfrast infrastandinfrastinfrastinfrastinfrastinfrastment planplaninfrastinfrastinfrastinfrastinfrastinfrast infrast <td< th=""><th></th><th></th><th>0</th><th></th><th></th><th>-</th><th></th><th></th><th></th><th></th><th></th></td<>			0			-					
Rational eNeDevelopme Developme Develop Develop Municipali tyMunicipali tyPlan ing PlaninSpatialntment mentment Pramewo Pramewo Pramewo Pramewo Pramewo PramewoMunicipali tyPlan Servi PPlan PManageme PUse Use PLand P <th< th=""><th>Spatial</th><th>Tow</th><th>Advanc</th><th>Spatial</th><th>Spatial</th><th>Spatial</th><th>Makhado</th><th>INCOME</th><th>operational</th><th></th><th></th></th<>	Spatial	Tow	Advanc	Spatial	Spatial	Spatial	Makhado	INCOME	operational		
IndiaOperationFrameworFrameworFrameworFrameworFrameworFrameworFrameworFrameworFrameworFrameworFrameworFrameworInternoIn	Rational	n	е	-			Municipali				
Servgkand Landork andork andland <thll>landlandlandland</thll>	е	Plan	Spatial	nt	ment	ment	ty				
icesicesUseUseLandLandLandUseManagementManageManageManageManageManageManagemt PlanManageManageManageManageManagementPlanPlan byJunePlanPlanJuneJuneJuneJuneManageManageServicastrbleInfrastrInfrastrInfrastrmanageMainteNamageMainteMaintery andaintinfrastrInfrastrInfrastrinfrastainauctureInfrastrInfrastrInfrastrinfrastainauctureInfrastrInfrastrInfrastrinfrastinfrastrInfrastrInfrastrInfrastrInfrastrinfrastrinfrastrInfrastrInfrastrInfrastrInfrastrinfrastrinfrastrInfrastrInfrastrInfrastrInfrastrinfrastrinfrastrInfrastrInfrastrInfrastrInfrastrinfrastrinfrastrInfrastrInfrastrInfrastrInfrastrinfrastrinfrastrInfrastrInfrastrInfrastrInfrastrinfrastrinfrastrInfrastrInfrastrInfrastrInfrastrinfrastrinfrastrInfrastrInfrastrInfrastrInfrastrinfrastrinfrastrInfrastrInfrastrInfrastrInfrastrinfrastrinfrastrInfrastr<		ning	Plannin	Framewor	Framew	Framew					
And the second		Serv	g	k and Land	ork and	ork and					
And the second		ices		Use	Land	Land					
BasicInfr AccessiAccessi PlanMent Plan by June 2024Makhado Municipali tyOperationalOperationalBasicInfr AccessiAccessiInfrAccessiInfr<				Manageme	Use	Use					
Image: big				nt Plan	Manage	Manage					
June 2024June <b< th=""><th></th><th></th><th></th><th></th><th>ment</th><th>ment</th><th></th><th></th><th></th><th></th><th></th></b<>					ment	ment					
BasicInfrAccessiImage: Servic service servi					Plan	Plan by					
BasicInfrAccessiImage: Complement of the second of the se						-					
ServicastrbleMunicipalieuctubasicMaintetyDeliveremandMaintetyry andaintinfrastrPlanImageInfrastainaucturecompleImagetucturecompleImageImagetucturecompleImageImagetucturecompleImageImagetucturecompleImagetucturecompleImagetucturecompleImagetucturecompleImagetucturecomple<						2024					
e uctu basic Mainte ty Delive rem and nance 1 ry and aint infrastr Plan 1 Infrast aina ucture comple 1 wetur new ted by 1 1	Basic	Infr	Accessi						operational		
e uctu basic Mainte Delive rem and nance ry and aint infrastr Plan Infrast aina ucture comple ructure comple ted by	Servic	astr	ble				-				
ry and aint infrastr Plan Infrast aina ucture comple ructure correico ted by	е	uctu	basic			Mainte	ty				
Infrast aina ucture comple ructure comple ted by	Delive	rem	and								
ructure neo corvico ted by	ry and	aint	infrastr								
	Infrast	aina	ucture								
	ructur	nce	service		Maint						
Mainte 30 june				Maintona		-					
e s Maintena nance 2024 Planni nce Plan Plan INCOME			-			2024		INCOME			

ng						

3 Years Electrification Projects

INEP ALLOCATIONS 2023/24 -2025/26

INEP ALLOCATIONS 2023/24 -2025/26(Eskom area)

2023/2024

No	Project Name	Connections	Budget
1	Dzivhalanombe	149	2 980 000,00
2	Magangeni Shisalela	52	1 040 000,00
3	Mawoni	113	2 260 000,00
4	Mpheni	36	720 000,00

2024/2025

No	Project Name	Connections	Budget
1	Mpofu	268	5 360 000,00
2	Mulima	250	5 000 000,00
	Tshituni tsha Manyadzha/		
3	Makongoza/ Mapakophele	132	2 640 000,00

2025/2026

No	Project Name	Connections	Budget
1	Tsianda	20	400 000,00
	Xinkuwani - xhilumani		8 000 000,00
2.		1150	
3.	Vari	17	340 000,00
4.	Woyoza	39	780 000,00

2025/2026 (Makhado license area)

No	Project Name	Connections	Budget
1	Makhitha	74	1 480 000,00
2	Tshikodobo	19	370 000,00
3	Mashau Tshilaphala	56	1 110 000,00
4	Magau	139	2 775 000,00
5	Mudimeli	204	4 070 000,00
6	Makushu	67	1 332 000,00

ESKOM ELECTRIFICATION PROJECTS

ESKOM ELECTRIFICATION PROJECTS 2023/2024 -2025/26 FINANCIAL YEAR

Makhado Municipality

2023/24 Financial Year

PROJECT NAME	NUMBER OF CONNECTIONS	BUDGET
Matidze / Mulelu	78	R1 992 177.14
Lagos Ext	301	R 6 188 964.76
Zamazama Ext	108	R2 932 000.00
Midoroni	139	R 4 211 482.86
Muila	135	R3 580 000.00
TOTAL	761	R15 114 624.76

SECTION 14: DISTRICT AND SECTOR DEPARTMENTS PROJECTS AND PROGRAMMES

INFRASTRUCTURE CLUSTER STRATEGIES (WATER)

Item No.	Priority Issue	Development Objective	Development Strategies	Key Performance Indicators	Performance Targets	Actions
	Water and Sanitation	To provide sustainable, reliable, safe and affordable water and sanitation services.	Finalization of Nandone bulk water system	Number of households with access to basic level of water	Reporting only	Bulk Water Infrastructure Network
			Upgrading of the bulk water system	Number of households with access to basic level of water	Reporting only	Bulk Water Distribution Network
			Pipe lines construction to extend the internal reticulation to newly developed settlements.	Number of households with access to basic level of water	Reporting only	Internal Water Reticulation Network
			Refurbishment and upgrading of existing water infrastructure.	Number of water supply interruptions	Reporting only	Improved Level of Service
			Install yard water connection for proper water management purpose.	Percentage reduction on yard water connection backlog	100%	Water Supply Yard Connection
			Address the current backlog of 38 204 by 2012. (National Target).	Percentage of households provided with basic electricity backlog by 2012		Electricity Supply Network
			To provide basic sanitation to address the current backlog of 8 251 to meet National target by 2014.	Number of households with access to basic level of sanitation.	Reporting only	VIP Latrines
			All indigent households to have access to ventilated	Number of indigent household with access to	Reporting only	VIP Latrines

	pit latrine on site.	VIP latrines toilets		
	Provision of water and sanitation to all clinics.	Percentage of clinics that are provided with water and sanitation	Reporting only	Improved Level of Service
	To develop a comprehensive integrated infrastructure Plan.	Plan developed	1	Comprehensive Integrated Plan
	To strengthen the institutional capacity on planning and management of infrastructure.	Percentage of projects completed that achieve the specifications and completed on time.	12	Completed Infrastructure Development Projects
	Conduct research on alternative reliable water source	Percentage of household with access to basic water supply	Reporting only	Water Supply Augmentation Infrastructure
	Municipality to apply for a WSA status.	Makhado Municipality To be Declared a WSA	Reporting only	The Municipality to be recognized as a WSA
Provision of municipal services	Access to basic level of services	Percentage of customer complaints relating to water and sanitation problems resolved within 24 hours	100%	Customer satisfaction

Table 44: Infrastructure cluster strategies (water)

VDM PROJECTS (2022/23-2024/25)

Chavani and	Construc	Collin	-	Chavani,Shirley,	MIG	R33 976 36	R70 841	R126 045	- -
Surrounding Villages	tion of	S		Xitaci and		1.77	859.27	608.24	
Bulk Pipeline and	Bulk	Chab		Bungeni and					
Water Reticulation	Pipeline	ane		Surrounding					
(Bulk pipeline to	and			Villages					
				_					

Shirley, Xitaci	Water								
Reticulation & Bungeni	Reticulati								
Reticulation)	on								
	Chavani								
	and								
	Surround								
	ing								
	Villages								
	(Bulk								
	pipeline								
	to								
	Shirley,								
	Xitaci								
	Reticulati								
	on &								
	Bungeni Reticulati								
	on)								
Chavani and	Construc	Collin	-	Toshiyuki,Nwaxin	MIG	-	R28 952	R169 891	
Surrounding Villages	tion of	S		yamani& Chavani			703,58	921.93	
Bulk supply (Bulk	Bulk	Chab							
pipeline	Pipeline	ane							
toToshiyuki,Nwaxinyam	and								
ani& Chavani	Water								
reticulation	Reticulati								
	on at								
	Chavani								
	and								

			Surround ing Villages (Bulk pipeline to Toshiyuk i, Nwaxiny ama-ni & Chavani reticulati on						
Constru ction of Bulk Pipeline and Water Reticula tion at Chavani and Surroun ding Villages (Bulk pipeline	Colli ns Cha bane	-	Toshiyuki,Nwaxin yamani& Chavani	MIG	-	R28 952 703,58	R169 891 921 .93	-	

to Toshiyu ki, Nwaxiny ama-ni & Chavani reticulati on											
Constru ction of Chavani Bulk pipeline to Mbokota & Shirely Reticula tion	bane	-	Mbokota & Shirely			-			R20 512 817,34	R139 366 986 .93	-
Upgradi ng of mutshed zi RWS	Mak hado	-	Mutshedzi		MIG	R16 579.	3 449 15		R 22 003107.0 1	-	-
ic nt	ocureme of Wate nkers	r n	rocureme t of water ankers x3	VDM F and Rescue			Ow n fun	R'	12 000 000.0	00 00	-

ty						din g					
Publ ic Safe ty	Procureme nt of Fire fighting skid unit	Fire fighting skid unit		-	-	Ow n fun din g	R2 200 000.00	-	-	-	-
Publ ic Safe ty	Constructio n	Dzanani Fire Station	Dzanani	-	-	Ow n fun din g	R 5 000 000.0	-	-	-	-
Publ ic Safe ty	Erection of Palisade Fence	Makhado Fire Station Palisade Fence	Makhado	-	-	Ow n fun din g	R600 000.00	-	-	-	-

PROGRAMME AND PROJECTS FOR SECTOR DEPARTMENT

Department of Agriculture a	Department of Agriculture and Rural development									
Project name	Activities	Budget '000	Status	Implementation strategy						

Nwanedi Ablution	construction of nwanedi global gap compliance facilities (toilets &storage) for 54 farms	R 15 000	Re advert to be done. Require Approval from treasury	To be implemented through open tender system
Mhinga-Xikundu phase 1	Development of irrigation scheme, 60 ha	R 7 000	Design and specification Complete awaiting advert	To be implemented through open tender system
Madzivhandila Academic area furniture	Installation of school and auditorium furniture's	R 4 500	Tender adjudication	Open tender
	Renovation and refurbishment of handling facility	R 1350	Specification complete awaiting advert	Procurement through BID
Tshilwavhusiku	Development of irrigation systems & packing shed	R4.5m	Specification complete, awating advert	Procurement through BID

Illima / Letsema	R15 m	N.A	NA

Department of Forestry,Fisheries and Environment					
Focus area	Number of approved projects	Budget	Number of Activated projects	Year of Activation 21/22	Year of Activation 22/23
EPWP					
Biodiversity Economy	14	R 196 612 347	3	6	5
Greening & Open Space Mgt	2		0	1	1
People & parks	1		1	0	0
Working for Land	1	_	1	0	0
NRM	4	_	4		4
TOTAL	18		5	7	6

Department of Forestry,Fisheries and Environment								
FOCUS AREA	DISTRICT MUNICIPALITY	LOCAL MUNICIPALITY	CAL MUNICIPALITY PROJECT NAME BUDGET		ANTICIPATE	ANTICIPATED YEAR OF ACTIVATION		
					2020/21	2021/22	2022/23	

Biodiversity Economy	Vhembe (DC34)	Makhado Local Municipality	LP - Arinao Hunting Lodge	R 10 000 000	x
Biodiversity Economy	Vhembe (DC34)	Musina Local Municipality	LP - MEM PROJECTS Game breeding project	R 10 000 000	x
Greening & Open Space Management	Vhembe (DC34)	Makhado Local Municipality	LP - Dzanani Recreational Park	R 4 000 000	x
NRM	Vhembe (DC34)		Radzambo Cultural Foundation	R1 529 457,50	x
NRM	Vhembe (DC34)		Santonga Construction Supply And Logistics	R 2 560 289,91	x
NRM	Vhembe (DC34)		Vultures Environmental Services	R 1 922 013,67	x

Department of Economic Development, Environment and Tourism						
Program	Project	Location (District/Local Municipality	Status	Budget 2022		
Infrastructure	Upgrade & refurbishment of staff accommodation, reserve fence and water supply at Langian NR	Makhado	Initiation (PLANNING STAGE)	R800.000		
Limpopo Green Schools For Earth programme	Implementation of an environment school's curriculum support programme in 12 selected schools	All locals	Implementation level	R45 200		

Department of Economic Development, En	Department of Economic Development, Environment and Tourism					
Program	Project	Location (District/Local Municipality	Status	Budget 2022		
Man and Biosphere programme	Implementation of Environment and conservation activities in line with Biosphere mandates. Implement green community projects	All locals in Vhembe District and Blouberg Municipality in Capricorn.	Implementation level	R270.000		
Environment knowledge capacity building program	Capacitate Traditional Authorities about Environment Legislation	All Locals	Implementation level	R50 000		
Environment planning	Develop Vhembe District Environment Management Framework	Vhembe District	Implementation level	R1.2 M		

MAKHADO MUSINA SPECIAL ECONOMIC ZON	MAKHADO MUSINA SPECIAL ECONOMIC ZONE						
PROJECT NAME	PROJECT STAUS TO DATE	PROFESSIONAL FEES	PROJECT COST (ESTIMATES)	EXPENDITURE TO DATE			
Design and construction of bulk water supply pipeline and water treatment plant	Preliminary design report completed and project at detailed design & draft bid documentation complete and procurement stage	R 8 964 640.00	R 123 807 000.00	R2 630 926,96			
Design and construction of water storages (10ml and 1ml)	Detailed designs report and bid documentation completed ,procurement stage	R 6 054 768.00	R 84 304 000.00	R2 157 889,79			

MAKHADO MUSINA SPECIAL ECONOMIC ZON	E			
PROJECT NAME	PROJECT STAUS TO DATE	PROFESSIONAL FEES	PROJECT COST (ESTIMATES)	EXPENDITURE TO DATE
Design and construction of bulk sewer pipeline and waste water treatment works (domestic and industrial)	Preliminary design report completed and project at detailed design report, bid documentation complete. Procurement stage	R 11 453 111.00	R 203 931 033.00	R3 429 964,85
Design and construction internal main roads and stormwater	Detailed designs report and bid documentation completed. Contractor appointed	R 19 715 000.00	R 190 261 096.00	R10 852 142,00
Conduct EIA Authorisations for respective Bulk Infrastructure Projects	Inception report and scoping of works completed. Draft scooping report available for comments	R 2 468 475.00	N/A	R246 487,50
Design and Construction of integrated security infrastructure	Project at procurement stage to appoint Professional Service Provider	R 6 900 000.00 (Estimate)	R 69 477 000.00	R 0,00

MAKHADO MUSINA SPECIAL ECONOMIC ZON	MAKHADO MUSINA SPECIAL ECONOMIC ZONE						
PROJECT NAME	PROJECT STAUS TO DATE	PROFESSIONAL FEES	PROJECT COST (ESTIMATES)	EXPENDITURE TO DATE			
Design and Construction of bulk electricity infrastructure	Project at detailed design report stage	R 7 000 000.00 (Estimate)	R 50 000 000.00	R 8 765 655,00			

	Makhado Musina Special Economic Zone Pipelines					
ID	INVESTOR	PROJECT DESCRIPTION	STATUS	VALUE		
1	African Chemicals	Chemicals manufacturer- hand sanitizers, Liquid chloride, etc.	MOA	R350		
2	The Mob Power	The manufacture of nitric surgical and non surgical gloves	МОА	R1.6 billion		
3	ANDO Energy	Development of 100 MW Electric Power Generation Plant (EPGP)	МОА	-		
4	MiPower division of Masala Ramabulana Holdings (PTY) LTD	Manufacturing of new energy solar systems, EV electric vehicles, energy storage systems and High-density polyethylene water pipes.	MOA	-		
5	ZZ2 (and Anglo American)	Fresh Produce Market	FS	R420 Million		
6	MGB	Fertiliser plant which includes a blending plant and a recovery plant for Rare Earth Minerals	FS, MOA	R850 Million		
7	Expression of interest from various companies – hence the study to determine feasibility and a model	Development of the regional fuel distribution terminal	FS	-		

8	Vhembe TVET College	TVET opened a satellite Office in Musina in September 2019 in support of the SEZ. Presently 90 Mechanical, 90 Electrical, 90 Civil and 60 Chemical Engineers registered on N1 and N2.	МОА	-
---	---------------------	---	-----	---

Funded Projects 2022/2	Funded Projects 2022/24: DDM- VHEMBE									
Program	Project Name & Description	Location (District/Local Municipality)	Status	Budget						
Limpopo Green Schools For Earth programme	Implementation of an environment school's curriculum support programme in 12 selected schools	All locals	Implementation level	R45 200						

Funded Projects 2022/2	24: DDM- VHEMBE			
Program	Project Name & Description	Location (District/Local Municipality)	Status	Budget
Man and Biosphere programme	Implementation of Environment and conservation activities in line with Biosphere mandates. Implement green community projects	All locals in Vhembe District and Blouberg Municipality in Capricorn.	Implementation level	R270.000
Environment knowledge capacity building program	Capacitate Traditional Authorities about Environment Legislation	All Locals	Implementation level	R50 000
Environment planning	Develop Vhembe District Environment Management Framework	Vhembe District	Implementation level	R1.2 M

Company Name	Project Name	Implementation Area	Approved budget	Actual spend	Status					
Makhado local mu	nicipality (2019-2023)									
Installation of Solar streetlights and Construction of Market Stalls Vivo Community R 1 000 000 - In Progress										
Cystal salt CC	Installation of Solar streetlights and	Vivo Village	R 200 000		In Progress					
	Construction of Market Stalls	vivo vinage	K 200 000	-	in Progress					
Bloemhof & Chemicals Pty Ltd										
	Construction of a Computer Lab with 15 computers.	Mopani Primary School.	R250 000	-	In Progress					
yferfontein Iolomite Pty ltd										

	Makhado Learning Centre of Excellence.	Makhado	R10 190 000	R5 735 434	Completed
Coal of Africa					

ESKOM						
Munic Name	Project Name	Planned CAPEX 2022/23	Planned Connections	YTD Actual CAPEX	YTD Actual Connections	Comments
LIM341_Musina	Muswodi Dipeni	R 3 994 873.19	165	R 0.00	0	Busy finalising the detailed designs
LIM343_Thulamela	Mphego	R 1 513 209.54	50	R 0.00	0	Busy finalising the detailed designs
LIM343_Thulamela	Dopeni	R 2 057 964.98	85	R 0.00	0	Busy finalising the detailed designs
LIM343_Thulamela	Mukumbani	R 1 028 982.49	34	R 0.00	0	Busy finalising the detailed designs
LIM343_Thulamela	Thulamela Ward 11	R 3 985 931.10	75	R 0.00	0	Busy finalising the detailed designs
LIM343_Thulamela	Tshidzini	R 907 925.73	30	R 0.00	0	Busy finalising the detailed designs

Shirly	R 2 905 362.32	120	R 0.00	0	Busy finalising the detailed designs
Halahala	R 3 026 419.08	125	R 0.00	0	Busy finalising the detailed designs
Tiyani Magoro	R 2 905 362.32	120	R 0.00	0	Busy finalising the detailed designs
Xifaxani Ext	R 3 728 548.31	154	R 0.00	0	Busy finalising the detailed designs
Xivambu/Njakanjaka	R 1 893 327.78	68	R 0.00	0	Busy finalising the detailed designs
	R 27 947 906.84	1 026	R 0.00	0	
	Halahala Tiyani Magoro Xifaxani Ext	HalahalaR 3 026 419.08Tiyani MagoroR 2 905 362.32Xifaxani ExtR 3 728 548.31Xivambu/NjakanjakaR 1 893 327.78	Halahala R 3 026 419.08 125 Tiyani Magoro R 2 905 362.32 120 Xifaxani Ext R 3 728 548.31 154 Xivambu/Njakanjaka R 1 893 327.78 68	Halahala R 3 026 419.08 125 R 0.00 Tiyani Magoro R 2 905 362.32 120 R 0.00 Xifaxani Ext R 3 728 548.31 154 R 0.00 Xivambu/Njakanjaka R 1 893 327.78 68 R 0.00	Halahala R 3 026 419.08 125 R 0.00 0 Tiyani Magoro R 2 905 362.32 120 R 0.00 0 Xifaxani Ext R 3 728 548.31 154 R 0.00 0 Xivambu/Njakanjaka R 1 893 327.78 68 R 0.00 0

Department of Publ	Department of Public Works, Roads and Infrastructure												
Capital Projects		Municipality	Coordinates			Budget							
Project Name	Project Description	Local Mun	District Mun	Latitude Longitude Total Project Actual Expen Cost			Actual Expenditur	ure 2020/21-2025					
						-	2020/21	2021/22	2022/23				
Installation of Lifts Thulamela Vhembe 22.					30.6200 E	R10m	R3m	R1m	R1 500 00				

Capital Projects		Municipality		Coordinates		Budget				
Project Name	Project Description	Local Mun	District Mun	Latitude	Longitude	Total Project Cost	Actual Expenditu			
LDPWRI-ROADS 18014	Household Routine Maintenance	Collins Chabane	Vhembe	22.9982 S	30.6962 E	R39m	-	-	R13m	
LDPWRI-ROADS 18015	Household Routine Maintenance	Thulamela	Vhembe	22.8922 S	30.6200 E	R39m	-	-	R13m	
LDPWRI-ROADS 18016	Household Routine Maintenance	Musina	Vhembe	22.3813 S	30.0319 E	R39m	-	-	R13m	
LDPWRI-ROADS 18017	Household Routine Maintenance	Makhado	Vhembe	23.0462 S	29.9047 E	R39m	-	-	R13m	

DEPARTMENT OF HEALTH

#	Project / Programme Name	Municipality / Region	District	Longitude	Latitude	2020/21	2021/22	2022/23	2020 to 2025
1	Elim Hospital : Repairs & Maintenance to MCCE and neonatal facilities (Phase A)	Makhado	Vhembe	- 23.154183	30.054517	300.00	1,000	500	1,800.00
2	Louis Trichardt Hospital: Upgrade Laundry Building	Makhado	Vhembe	- 23.037444	29.907333	3,500.00	-	-	3,500.00
3	Sereni clinic: Alternative back up power supply & Related Infrastructure for Ideal Clinic Programme	Makhado	Vhembe			50.00	-	-	50.00
4	Team Waterpoort-Makuya Malaria Unit: New Malaria Facility within the existing Makuya Clinic site	Musina	Vhembe			500.00	-	-	500.00
5	Louis Trichardt Hospital: Upgrade neonatal facilities (Phase B)	Makhado	Vhembe	- 23.037444	29.907333	-	5,000	500	5,500.00
6	Messina Hospital: Upgrade Laundry Building	Musina	Vhembe	- 22.342000	30.043633	200.00	-	-	200.00
7	Midoroni Clinic: Replacement of existing on a new site	Musina	Vhembe	- 23.030420	29.632070	200.00	_	-	200.00
8	Thondo Tshivhase clinic: Alternative back up power supply & Related Infrastructure for Ideal Clinic	Thulamela	Vhembe	- 22.903500	30.430333	50.00	_	-	50.00

9	Tshikundamalema Clinic: Replacement of existing clinic on the same site incorporating adjacent site	Mutale	Vhembe	- 22.671722	30.690972	800.00		-	-	800.00
10	Tshilidzini Hospital: Laundry Machines	Thulamela	Vhembe	- 22.970000	30.460000	800.00	8,300		-	9,100.00
11	Tshilidzini Hospital: Repairs and maintenance to the MCCE complex and related areas.	Thulamela	Vhembe	- 22.970000	30.460000	2,000.00		-	_	2,000.00
12	Tshilidzini Hospital: Upgrade Central Mini-Hub Laundry Building	Thulamela	Vhembe	- 22.970000	30.460000	1,400.00		-		1,400.00
13	Tshilidzini Hospital: Upgrade Hospital Laundry electro- mechanical repairs	Thulamela	Vhembe	۔ 22.970000	30.460000	200.00	1,000		_	1,200.00
14	Tshiombo Clinic: Enviroloo and related services	Thulamela	Vhembe	- 22.805000	30.501111	200.00	1,500		200	1,900.00
15	Messina Hospital: Replacement of existing hospital on a new Site including EMS, malaria centre, moth	Musina	Vhembe	30.04285	-22.34169	1,200.00	7,000		30,000	38,200.00
16	Messina Hospital: Replacement or Refurbishment of Stand By Generators & Related Infrastructure	Musina	Vhembe	-22.34169	30.04285	800.00		-	-	800.00
17	Messina Hospital: Laundry Machines	Musina	Vhembe	- 22.342000	30.043633	4,050.00		-	-	4,050.00
18	Louis Trichardt Hospital: Staff Accommodation -10 single rooms' block	Makhado	Vhembe	۔ 23.037444	29.907333	500.00		-	-	500.00

19	Thohoyandou EMS Station: New EMS Station within the existing Thohoyandou Health Centre site	Thulamela	Vhembe	- 22.966583	30.478528	1,200.00	-	-	1,200.00
20	Shigalo Clinic: Additional Staff Accommodation (10 single rooms) and renovation of existing clinic	Thulamela	Vhembe	- 22.924417	30.722750	960.00	-	-	960.00
21	Tshipise Clinic: Enviroloo and related services	Mutale	Vhembe	۔ 22.530528	30.676472	200.00	1,500	200	1,900.00

19,110.00 25,300 31,400 75,810.00

Table 35: Department of Health

NAME OF THE DEPA	NAME OF THE DEPARTMENT: AGRICULTURE AND RURAL DEVELOPMENT											
Project Name Infrastructure Projects	Project Description	Local Municipality	District Municipality	Total Project Cost	Total Expenditur e	Budget						
					Previous years	2020 -21	2021-22	2022-23	2023-24	2024-25		
Nwanedi Infield Irrigation projects	Construction of additional 50 Ablution Block and Global Gap certification Infrastructure	Musina	Vhembe	87 924 000	40 000 000	15 424 000	16 000 000	16 500 000	-	-		
Tshikonelo	Construction of packing facility with all accessories	Thulamela	Vhembe	15 541 000	11 191 000	500 000	3 500 000	350 000	-	-		
Matsika irrigation Scheme	Development of Packhouse	Thulamela	Vhembe	10 800 000	3 729 297	1 052 000	-	-	-	-		

Rembander Irrigation Scheme	Planning and survey of 123ha for n of	Makhado	Vhembe	10 800 000	-	1 000 000	3 500 000	4 000 000	700 000	-
Mhinga- Xukundu	Development of bulk water supply, andPlanning for the multi-purpose packhouse, office block and ablution facilities	Collins Chabani	Vhembe	11 395 000	1 895 000	1 000 000	4 000 000	4 000 000	500 000	-
Vennac	Development of macademia production in vhembe	Thulamela	Vhembe	180 000 000	-	15 000 000	10 000 000	9 000 000	-	-
Vhembe Total				316 460 000	56 815 297	33 976 000	37 000 000	33 850 000	1 200 000	-